

DISTRICT DISASTER MANAGEMENT PLAN 2016 PASCHIM MEDINIPUR



OFFICE OF THE DISTRICT MAGISTRATE, PASCHIM MEDINIPUR



FOREWORD

Disaster management is a process or strategy that is implemented when any type of catastrophic event takes place. The process may be initiated when anything threatens to disrupt normal operations or puts the lives of human beings at risk. Identifying potential disasters makes it possible to create contingency plans, assemble supplies, and create procedures that can be initiated when a given disaster takes place. A truly comprehensive disaster management action plan will encompass a wide range of possibilities that can easily be adopted in the event of one disaster that sets off a chain reaction of other types of disasters in its wake.

Paschim Medinipur district in the past has experienced disasters like flood, drought, cyclone etc. In the year 2007 this district has faced four successive floods. In the year 2013 the district experienced five successive spells of flood due to heavy rainfall in upper catchment areas and huge discharge from dams. We have also faced flood during the year 2015. It is a fact that Natural Disasters cannot be prevented. We can minimize the suffering of the affected people by providing assistance to them in case of emergency. Preparation of Disaster Management Plan-2016 is viewed as a part of preparedness with a view to take appropriate action to save human lives and properties in the face of disaster.

The Disaster Management Action Plan-2016 is a co-ordinated effort of Disaster Management Section of Paschim Medinipur Collectorate and other line departments. These departments actively engage themselves during the period of disasters like flood, cyclone etc. The action plan and contingency plan of these departments have been incorporated in this Plan.

I hope that this plan will be immensely helpful to the Government officers of Paschim Medinipur and will be an important source of information and document in the event of disasters. I further hope that this plan will also prove to be helpful in serving the purpose of saving affected people and mitigating their sufferings with the efforts and dedication of all the persons associated with Disaster Management.

Dated:

District Magistrate Paschim Medinipur

TABLE OF CONTENTS

	Page No.
List of Acronyms	2
List of Maps	2
List of Annexures	2
List of Table	2
CHAPTERS	
1. Introduction	
1.1 Background	3
1.2 Changing Context of Disaster Management and Enactment of DM Act in India and West Bengal	3
1.3 Methodology of Developing District Disaster Management Plan	4
1.4 Objectives and strategies of the plan	4
1.5 Nodal ministries related to various categories of disasters	4
1.6 Importance of Disaster Management Plan	5
1.7 The main features of Disaster Management Plan	5
2. District Profile	
2.1 Location and boundaries	6
2.2 Multifarious Regional Diversity	6
2.3 Topography	7
2.4 Natural Division	7
2.5 River System	7
2.6 History of Disaster in the district	9
2.7 Drought and Cyclone susceptibility	9
2.8 Account of pretitection and temparature	10
2.9 Some indicates of Paschim Medinipur vis-à-vis the State of West Bengal	10
2.10 Natural resources.	10
2.11 Demographic Profile	11
2.12 Land use pattern and cropping intensity.	14
3. Hazard, Vulnerability & Risk Assessment	
3.1 What is Disaster.	18
3.2 Clasification of Disaster.	18
3.3 What is Cyclonic Storm.	18
3.3.1 Status of cyclone warning centre in Paschim Medinipur.	18
3.3.2 Four Stage cyclone warning system	19
3.3.3 Standard Precautionary measures	19
a) Before Cyclonic Season	
b) When Cyclone Threatens.	
c) Post cyclonic measures	
3.3.4 Identification of cyclone prone areas of the district.	20
3.4 Drought	
3.4.1 Action Plan for drought	20
3.4.2 Objective	20
3.4.3 Sugestive areas of intervention	21
3.4.4 Action point for Block / GP	21
3.5 Risk Analysis	22
	~~~

4.	Disaster Management Functional Structure in the District	
	4.1 District Disaster Management Authority	24
	4.1.1 Role of DDMA	25
	4.2 District Disaster Management Committee	27
5.	Rehabilitation and Reconstruction Plan	
	5.1 Post Disaster reconstruction and rehabilitation	29
	5.2 Administrative relief	29
	5.3 Reconstruction of houses damage/destroyed	29
	5.4 Military Assistance	30
	5.5 Medical care	30
	5.6 Epidemic	30
	5.7 Corpse Disposal	30
	5.8 Salvage	30
	5.9 Outside assistance	30
	5.10 Special relief	30
	5.11 Information	30
	5.12 Social Rehabilitation	31
6.	Some valuable information & Action Plan/ Standard Operating Procedure	
	6.1 Flood Prone Areas	32
	6.2 Reserve Stock of Relief Materials	33
	6.3 Present position and further requirement of Relief Contingency, Cash GR and Starvation GR	33
	6.4 Camping Sites	33
	6.5 List of places sutitable for Helicopter landing	52
	6.6 List of places for dropping of Relief Materials.	54
	6.7 Standard Operating procedure of Irrigation and Waterways Department.	57
	<b>6.8</b> Standard Operating procedure of kaliaghai-kapaleswari-baghai project division under western circle – ii, i&w dte, temathani, sabong, Paschim Medinipur	62
	6.9 Standard Operating procedure of Food & Supply Department.	65
	6.10 Standard Operating procedure of Superintendent of Police, Paschim Medinipur.	67
	6.11 Standard Operating procedure of FPI & Horticulture.	82
	6.12 Standard Operating procedure of Health.	84
	6.13 Standard Operating procedure of PHE (Civil Division & Mechanical Division)	90
	6.14 Standard Operating procedure of Animal Resource Development Department	91
	6.15 Standard Operating procedure of Agriculture	96
	6.16 Standard Operating procedure of Agri-Mechanical Department	100
	6.17 Standard Operating procedure of Agri-Irrigation.	102
	6.18 Standard Operating procedure of PWD (Roads) and PWD (NH)	104
	6.19 Standard Operating procedure of Civil Defence Department.	108

Control Room of Paschim Medinipur District Disaster Management Department Phone No.: 03222-275894, 1077 (Toll free) Fax No.: 03222-271336 e-mail ID: dmdpaschimmedinipur@gmail.com

#### LIST OF ACRONYMS

CBO's	Community Based Organisation
DCG	District Crisis Group
DDMA	District Disaster Management Authority
DDMC	District Disaster Management Committee
ΙΑΡ	Incident Action Plan
VDMA	Village Disaster Management Authority
T/R/U	Total / Rural / Urban
HRVA	Hazard, Risk&Vulnerability Assessment
NDRF	National Disaster Response Forece
SDRF	National Disaster Response Fund
ACWC	Area Cyclone Warning Centre
CWDS	Cyclone Warning Dissemination System

#### LIST OF MAPS

Map-1:	District Map of Paschim Medinipur showing Blocks (Page-6)
Map-2:	Rivers and Drainage across Paschim Medinipur district (Page-8)
Map-3:	River & Drainage Map; Jhargram Sub-Division (Page-8 A)
Map-4:	River & Drainage Map; Ghatal Sub-Division (Page-8 B)
Map-5:	River & Drainage Map; Medinipur Sadar Sub-Division (Page-8 C)
Map-6:	River & Drainage Map; Kharagpur Sub-Division (Page-8 D)

#### LIST OF ANNEXURES

Annexure-I	Non Government Organization and activities
Annexure-II	GP level contact persons
IIA	Medinipur Sadar Sub-Division
IIB	Jhargram Sub-Division
II C	Ghatal Sub-Division
IID	Kharagpur Sub-Division
Annexure-III	Block and Municipality wise population - census 2001
Annexure-IV	Disaster management Telephone Directory
Annexure-V	Multipurpose Flood / Cyclone Shelter in Paschim Medinipur
Annexure-VI	Relief Godown in Paschim Medinipur

### 

LIST OF TABLE	<u>s</u>
Table 1:	Geographical Location and Climate of Paschim Medinipur District, 2006 (Page-10)
Table 2:	Forest Areas and its Percentage to Total Reporting Area in Paschim Medinipur District vis-à-vis the Whole of West Bengal, 2003-04 & 2004-05 (Page-10)
Table 3:	Some Geographical Features of Paschim Medinipur District vis-à-vis the Whole of West Bengal (Page-11)
Table 4:	Population and Its Growth in Paschim Medinipur District vis-à-vis the Whole of West Bengal, 1961 to 2001 (Page-11)
Table 5:	Monthwise rainfall recorded in the District (Page-14)
Table 6:	Month wise Highest and Lowest Temperature recorded in the District (Page-15)
Table 7:	Geographical Area (in Hect.) (Page-15)
Table 8:	Sub-Division wise area of Paddy production (Page-15)
Table 9:	Sub-Division wise non paddy area. (Page-15)
Table 10:	Crop Pattern (Page-16)
Table 11:	Block wise administrative set-up (Page-16)
Table 12:	Land holding pattern (Page-17)
Table 13:	Damage Risk Level for Earthquake, Wind Storms & Flood (Page-22)
Table 14:	Report on rain fall of the district (Page-22)

**Table 15:**Rainfall gauge station (Page-23)

### **CHAPTER-1**

#### INTRODUCTION

#### 1.1 Background

The word Disaster means a catastrophe, mishap, calamity or grave occurrence in any area, arising from natural or man-made causes, or by accident or negligence which results in substantial loss of life or human suffering or damage to, and destruction of, property, or damage to, or degradation of environment, and is of such a nature or magnitude as to beyond the coping capacity of the community of the affected area. (Disaster Management Act, 2005)

The world is becoming increasingly vulnerable to natural disasters as well as man-made. From tsunamis and earthquakes to floods and famines, mankind is ever more threatened by the forces of nature. With almost a billion people now living in unplanned urban shanty towns, with deforestation wrecking ecological defence against catastrophic natural events, and with global warming making the force of wind, rain and sun harder to predict and counter, the world is at risk as never before.

In the Indian context the country has been traditionally vulnerable to natural disasters on account its unique geo-climatic condition. Floods, droughts, cyclones, earthquake, and landslides have been recurrent phenomena. About 60% of landmass is prone to earthquake of various intensities, over 40 million hectare is prone to flood, about 8% of the total area is prone to cyclone and 68% of the area is susceptible to drought. In the decade 2000-2010, an average of about 4344 people lost their lives and about 30 million people were affected by disaster every year. The lost in terms of private, community and public asses has been astronomical.

#### 1.2 Changing Context of Disaster Management and Enactment of DM Act in India and West Bengal

A profound change in governmental disaster management has occurred during the last decades. Gone are the days of "hunkering down" and riding out the hazard event with a command and control mentality that only focused on clean-up and the rescue of survivors. In its place is an emphasis on the reduction of loss of life and property through mitigation, preparedness, response, and recovery.

The Government of India, in recognition of the importance of Disaster Management (DM) as a national priority, on 23 December 2005 took a defining step by enacting the Disaster Management Act. This is a unique legislation which provides for requisite institutional mechanism for drawing up and monitoring the implementation of the disaster management plans, ensuring measures by various wings of the Government for prevention and mitigating effects of disaster and for undertaking a holistic, coordinate and prompt response to any disaster situation.

The state of West Bengal has already adopted National Disaster Management Act, 2005. Chapter IV of DM Act, 2005 mandates every district in the country to constitute a District Disaster Management Authorities. Articles 31 of DM Act, section of the DM Act, 2005 provides that "there shall be a plan for disaster management for every district of the state. The district plan shall be prepared by the District Authority, after consultation with the local authorities, covering HRVA measures to be taken for prevention with the local authorities, covering HRVA measures to be taken for prevention and mitigation of disaster, capacity building and preparedness measures and response plan. The response plan includes allocation of responsibilities to the depth at local to district level; prompt response and relief, procurement of essential resources; establishment of communication link, and public awareness". Subsection of Article 31 says that the district plan shall be received and update annually.

#### 1.3 Methodology of Developing District Disaster Management Plan

#### METHODOLOGY OF PLAN DEVELOPMENT

- > Data collection from all line departments
- Data analysis
- Discussion with experts
- > Referring national and international literatures
- Preparation of action plans for departments
- Preparing draft plan document
- Mock drill to check the viability and feasibility of implementation methodology
- > Wide circulation for public and departmental comments
- > Preparation of the final plan document

#### 1.4 Objectives and strategies of the plan

The major objective of the disaster management plan is to minimize the impact of any disaster and increase the capacity of the administration to have coordinate effort to reduce the impact of any disaster and minimize the human and capital loss.

- > To find out the type of risks the district is vulnerable to.
- > To measure the vulnerability of life and livelihood and infrastructures to different type of risks.
- > To develop a multi-hazard preparedness plan for effective management of different type of disasters the district is vulnerable to.
- > Institutionalization of the disaster management in district administration
- > To develop strategy for mass awareness on do's and don'ts on different type of disasters.
- > To find out the resources of the district.
- > To create a cadre of skilled volunteers to respond to different type of disasters.
- > To make inter-departmental coordination more effective at the time of emergency.
- > Encouraging and empowering the local community to own the disaster management
- Regular update of the resource available in and around the district.
- > To strengthen the capacities and resilience of vulnerable community with special
- > emphasis on empowerment of women and establish community level systems for
- > pre, during and post disaster interventions through awareness generation and
- capacity building

#### 1.5. Nodal ministries related to various categories of disasters

- > Earthquakes and Tsunami- MHA/Ministry of Earth Sciences/IMD
- Floods- MHA/Ministry of Water Resources/CWC
- Cyclones- MHA/Ministry of Earth Sciences/IMD
- Drought- Ministry of Agriculture
- Biological Disasters- Ministry of Health and Family Welfare
- Chemical Disasters- Ministry of Environment & Forests
- Nuclear Disasters- Department of Atomic Energy
- > Air Accidents- Ministry of Civil Aviation
- Railway Accidents- Ministry of Railways
- > Terrorism, bomblast, Riots-Ministry of Home Affairs

#### 1.6. Importance of Disaster Management Plan

It is apparent that this district is prone to natural disasters such as floods, earthquake etc. also, it cannot ignore the man-made disasters. So the district plan is designed as per the present need and the major strategies to respond to any unexpected situation have also been considered. In the district Disaster Management plan, all the disasters will be handled properly following the given response mechanism, like Incident Response System (IRS), use of resource inventory, Standard Operative Procedures (SOP), keeping coordinate with the line agencies and proper community based awareness activities. SOP of line departments is designed to make them alert. It highlights their role and responsibilities during, after and normal time of the disaster.

#### 1.7 The main features of Disaster Management plan:

- 1. It gives importance to all the disasters equally and helps to mitigate the situation beforehand.
- 2. All the departments are assigned with their proper role and responsibilities, which are clearly indicated in the SOPs.
- 3. The District administration has to be alert round the year as disasters may occur anytime, anywhere in the in the district, irrespective of time and location.

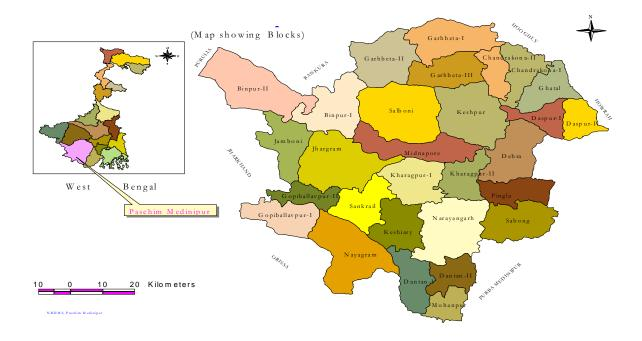
### **CHAPTER-2**

#### DISTRICT PROFILE

#### **2.1** Location and boundaries:

Paschim Medinipur, located in the southern part of West Bengal, has been carved from the erstwhile Medinipur district, the then largest district of India, and came into existence in the present form from 1st January 2002. It is situated between 22° 57′ 10″ and 21° 36′ 35″ North latitude and between 88° 12′ 40″ and 86° 33′ 50″ East longitude. Paschim Medinipur is bounded by Bankura district from the northern side and Purba Medinipur district from the south-eastern side The southern boundary of the district is merged with Balasore and Mayurbhanj district of Orissa and western boundary is merged with Singbhum and east district of Jharkhand.

**The present** population of the district is 57 lakh with 18.05 % SC and 14.87 % ST population. Geographical area of the district is 9295.28 Sq. Km. The district is further divided into four Sub-dvisions, 29 blocks and 8 municipalities.



#### Map-I : District Map of Paschim Medinipur showing Blocks.

**2.2 Multifarious Regional Diversity:** Paschim Medinipur district represents regional diversity in terms of physiographic, agro-climatic characteristics, economic development, social composition etc. Geomorphologically, the district can be sub-divided into three parts, viz. Chhotonagpur Flanks with hills, mounds and rolling lands in the westernmost part, Rahr Plain with lateritic uplands in the middle part and Alluvial plain of the east with recent deposits. It is hilly in the north-west but represents low basins in the south-east and east. It has drought-affected dry areas in the west but highly wet flood-affected in the east. Dense dry deciduous forest in the west is replaced by semi-aquatic vegetations of marsh lands in the east. It has barren lateritic, non-arable lands in the west and north-west, which gradually changes

with highly productive alluvial soil areas in the central and eastern part of the district. It is the abode of tribes and primitive tribes in the western blocks while most of the other areas are inhabited by all castes of the mass society. It represents cultural diversity across blocks.

**2.3 Topography:** The area of the district is 9295.28 Sq. Km. The general appearance of the district is that of a large and well-cultivated plain, but towards the north and west gently undulations appear, with ridges covered by a thick growth of sal trees and other scrub jungle, while the intervening depression produces rich crops of rice. Partly from the poor fertility of the soil, and also from the ruthless way forest have been cut down in past, large forest trees are scares, but still in the neighborhood of some of the villages, a few fine tamarind, *sal* and *mahua trees* still do remain. The western boundary is more broken and picturesque, for the lower ranges of the Chhotanagpur Hills line the horizon, the jungle assumes the character of forest, and large trees begin to predominate. The soil, however, is lateritic, a considerable area is unproductive, almost uninhabited, especially in the extreme north-west where there are several hills over 1000 feet in height. The remainder of the country is an almost level plain broken only by the sand hills.

**2.4 Natural Division:** Broadly speaking, there are two natural divisions of the district. The metalled road from Raniganj and Bankura, which traverses the district from north to south, passing through the station of Medinipur and onwards to Balasore and Cuttack, may be generally taken as a dividing line between them. To the east of this road, the soil is purely alluvial, the country is flat, and the land is fertile and fully cultivable. To the west, the country is undulating, the high lands of Central India here terminating in long rolling waves of laterite rock, and most of the surface consists of alternative ridges and depressions. The characteristic formation of the district is laterite, which occupies nearly the whole country in the north and west, but in the south and the east it gradually gives way to the ordinary alluvium of the Gangetic delta.

The alluvial portion may be subdivided into two divisions; first, there is a strip of purely deltaic country bordering Hooghly, intersected by numerous river and water-courses, which are subject to tidal influence. These water-streams are usually connected with one another, thereby rendering it to travel by water. This low-lying tract extends for about 20 miles inland from the Rupnarayan and Hooghly. The alluvial deposits seem to cover the final swells of the laterite formation. None of this formation as yet appeared on the surface, but the watersheds between the streams are distinct, and the general elevation of the country is higher. The second division consists of the alluvial tract constituting the remainder of the eastern half of the district. This is monotonous rice plain intersected by numerous waterways and tidal creeks, which are lined with embankments to protect the fields from flood water. Much of the area is waterlogged, and this is particularly the case with the tract bounded by the Kasai River on the south and the Silai River on the north. This latter tract is a low laying depression formed of the combined details of the Kasai and Silai rivers and intersected by numerous Khals. The river beds have been raised by the constant deposit of silt above the level of the surrounding country; the latter has to be protected from inundation by a complicated system of embankments. Many of these unfortunately obstruct the natural drainage of the country with the result that the soil being deprived of its increment of deposit is permanently depressed, while the waterways have become choked with silt and the land below them is waterlogged.

**2.5 River System:** The river system of Paschim Medinipur district consists of the Rupnarayan, the Kansai and the Subarnarekha which enters this district from Singbhum and passes into the Balasore district, where it falls into the Bay of Bengal. The principal tributary of the Rupnarayan is the Silai or Silabati. This river enters Midnapore from the Manbhum district on the north, and follows a tortuous course. It runs fast in an easterly direction through the north of the Medinipur (Sadar) Sub-division, and then

turns to the south east and south through the Ghatal Sub-division. Near Narajole it takes a sharp turn to the north, and eventually it falls into the Rupnarayan at Bhandar, 4 miles below Ghatal. The Silai is navigable throughout the year for a short distance in its lower reaches, which are within tidal influence. It is fed by two small streams from Bankura district on the north, the Purandar and Gopa, and by the Chandur and Kubai in Medinipur its rise in the north-west of the district and flows east till it empties itself into the Silai near Narajole. The Kasai enters the district in the north-west from Bankura. It flows an exceedingly tortuous course, running first south and south-west and then eastwards past the town of Medinipur, which is situated on its north bank. Below Medinipur the channel contracts rapidly, till at Kapastikti, 13 miles lower down, it bifurcates, one small branch going north and eventually into the Rupnarayan, while the main channel runs south-east. The Subarnarekha is the only other river of Paschim Midnapore requiring notice. It enters the district on the north-west from Dhalbhum and pass through the south-west of Medinipur (Sadar) sub-division intersecting Gopiballavpur thana. To the South of Dantan it enters Balasore district and finally falls into the Bay of Bengal. The Subarnarekha has a rapid stream with a sandy bed, and its banks are generally high and well defined. In seasons of high flood the river overflows it's left bank about 4 miles above the point where it leaves Paschim Medinipur district to enter Balasore district. The Dulongs is also an important river of the district.



Map-2: Rivers and Drainage across Paschim Medinipur district

#### 2.6 History of disasters in the district:

- 1. A devastating super cyclone & flood occurred in the year 1942 October, in Contai Sub-Division, due to which approximately 60,000 people died. Number of persons died 6,00,000 (approx.). After the said natural calamity, the worst famine also broke out.
- 2. In the year 1967 August, Contai Sub-division had to face a severe flood due to heavy rain. A huge number of people were rendered homeless. The Government and N.G.O had provided adequate supplies of food and shelter.
- 3. A devastating flood occurred in September 1978 September. A huge number of persons and cattle died. A large number of persons had to stay in the flood shelter; many of them had to take shelter in big trees. Government NGO's and many philanthropic organizations rushed and rescued the unfortunate flood victims.
- A severe cyclone with a tornado-like effect hit 3 blocks of the district of Midnapur District on 24.03.1998 at around 2.00 to 3.00 P.M. The number of people affected by that tornado was around 26400. The number of affected mouzas was 18 with the total area affected being 3854 hectares.
- 5. The district had to face a drought in 1998 where crop damage had been more than fifty percent.
- 6. The district had to face a flood in 1999. Total 56131 numbers of houses were damaged and 45 lakhs (approx.) population was affected.
- 7. The district had to face a severe drought in 2002 and it affected 24 blocks out of 29 blocks.
- 8. The District had to face severe flood in the year 2005 in which more than 5 lakh people in 17 numbers of blocks were affected.
- 9. In the year 2007 severe flood occurred in four successive rounds causing large scale devastating damage of dwelling houses, standing crops and public properties. The death toll was 97. Army and Air Force authority had to be deployed for rescue and relief of the marooned people. Out of 29 total blocks of this district, 25 blocks were affected in that flood.
- 10. Aila also hit an extensive area of this district in May, 2009.Heavy rainfall added with release of water from the dams during 1st quarter of September, 2009 affected some areas of this district especially in Ghatal Sub-Division.

#### 2.7 Drought & Cyclone Susceptibility:

The experiences of drought and flood are common in the district. The flood prone area is about 142647 ha. (Ghatal & part of Kharagpur sub-divisions). Draught prone area is about 335248 ha (Jhargram and Sadar sub-divisions). Ghatal and the Southern parts of Kharagpur sub-divisions are affected by water logging during the rainy season. As a result, there is frequent loss of crop. Sabang, Pingla and Narayangarh block in Kharagpur sub-division often suffer from such losses. Many areas in Jhargram sub-division have an undulating topography and laterite soil, which is unsuitable for large-scale cultivation. Drought affects the population here frequently and causes damage to the limited agriculture in the area, affecting food security of the people living here. Though the district does not have a coastline, it is affected frequently by the cyclones during the months of October and November and untimely rains during April and May.

The climate is tropical and the land surface of the district is characterized by hard rock uplands, lateritic covered area, and flat alluvial and deltaic plains. Extremely rugged topography is seen in the western part of the district and rolling topography is experienced consisting of lateritic covered area. These rolling plains gradually merge into flat alluvial and deltaic plains to the east and south east of the district. The soil is fairly fertile.

#### 2.8 Account of precipitation & temperature:

Normal rainfall in the district is around 1400 – 1500 mm. However, for the last few years, it has been highly erratic in nature.

Average temperature of the district varies widely across seasons, varying between maximum of 40.3 degree Celsius and minimum 10.3 degree Celsius in 2014. The climate is characterized by hot summer, cold winter, abundant rainfall and humidity. Rainfall fluctuates widely over years and concentrates over a few months of a year under monsoon.

Latit	ude	Long	itude	Temperatu Cels		Rainfall Normal	Rainfall Actual (m.m.)
North	South	East	West	Maxi-mum	Mini-mum	(m.m.)	2014
22°57′ 10′′	21°36 [′] 35 ^{//}	88°12′40′′	86°33′ 50″	40.3	10.3	1537	1122.1

#### Table-1 : : Geographical Location and Climate of Paschim Medinipur District

#### 2.9 Some Indicators of Paschim Medinipur vis-à-vis the whole of West Bengal

- It ranks 1st among 19 districts of the state of West Bengal in sex ratio (961) followed by Bankura and Purulia (953), Murshidabad (952), Dakshin Dinajpur (950), the all-West Bengal average being 934 in 2001.
- It ranks 2nd in terms of geographical area (9295.28 sq. km.), next to South 24-Parganas (9960 sq. km.) but is followed by Burdwan (7024 sq. km.) and Bankura (6882 sq. km.)
- It ranks 3rd in terms of rural population (45.76 lakh) following South 24-Parganas (58.20 lakh) and Murshidabad (51.33 lakh) but is followed by Burdwan (43.48 lakh), North 24-Parganas (40.83 lakh) and Purba Medinipur (40.51 lakh) as in 2001.
- It ranks 4th in terms of percentage of ST population (14.87) following Jalpaiguri (18.87), Purulia (18.27) and Dakshin Dinajpur (16.12).

**2.10 Natural Resources:** Paschim Medinipur is rich in a variety of environmental resources like land, forest and human resources. As per Census of India, total geographical area of Paschim Medinipur district in 2001 (9.75 thousand sq. km.) accounted for 11.01 per cent of the total geographical area of the state (88.75 thousand sq.km.). Total forest area of the district was 1.70 thousand sq. km. which accounted for 14.31 per cent of the total forest area of the state (11.88 thousand sq. km.).

		2003-04		2004-05			
District/ State	Reporting area ('000hectares)	Forest area ('000hectares)	Percentage of forest to Reporting area	Reporting area ('000hectares)	Forest area ('000hectares)	Percentage of forest to Reporting area	
Paschim Medinipur	928.6	169.7	18.27	928.6	171.9	18.51	
West Bengal	8687.5	1171.3	13.48	8687.5	1174.8	13.52	
Per Cent	10.69	14.49	136	10.69	14.63	137	

#### Table 2: Forest Areas and its Percentage to Total Reporting Area in Paschim Medinipur District vis-àvis the Whole of West Bengal, 2003-04 & 2004-05

*Source:* Government of West Bengal, *District Statistical Handbook*, Paschim Medinipur 2006

Similarly, percentage shares of the district to all West Bengal area under orchard, permanent pasture and grazing land, barren and unculturable waste, culturable waste, fallow land other than current fallow were above its percentage share to its geographical area. Percentage shares of the district in non-agricultural area, urban area, and irrigated area were, however, below that in geographical area of the State, which indicates that there is deficiency of the district in these indicators and demands planned intervention of the government and panchayats in these areas for improvement of economic conditions of people of this district.

_			•					(in th	ousand h	ectares)	
District/ State	Geographical Area ('000 sq. km.)	Area Under Orchard and other (2004-05)	Permanent pasture and Grazing Land (2004-05)	19 4	Cultural Waste land (2004-05)	Fallow land other than Current Fallow(2004-05)		Area Under non- agricultural use (2004-05)	Rural Area (Sq Km)2001	Urban Area (Sq Km)2001	Irrigated Area ('000 hectares) 2002-03
Paschim Medinipur	9.79	9.93	0.62	4.03	5.06	4.59	21.84	158.46	9076	219	345.31
West Bengal	88.75	58.54	4.54	25.75	35.56	25.34	314.00	1874.24	85427	3324	4974
Per cent	11.01	16.96	13.66	15.65	14.23	18.11	6.96	8.45	10.62	6.58	6.98

## Table 3: Some Geographical Features of Paschim Medinipur District vis-à-vis the Whole of West Bengal

Source: Government of West Bengal, Statistical Abstract 2005

#### 2.11 Demographic profile:

Inhabited villages (over 7500) of the district show highly differential features and indicators of human development. While there are pockets/agglomerations of highly prosperous and developed villages in the eastern part of the district, there are also villages of distress in the western part. 637 villages have been identified by the Government of West Bengal as backward villages that belong mostly to the western part. There is high concentration of backward villages in the drought prone blocks.

Net area under cultivation is 585222 ha. (63 per cent of the reporting area of the district), whereas 18932 ha. (2 per cent), 20132 ha. (2.16 per cent) and 141290 ha (15.20 per cent) of land come under category of culturable waste, barren and uncultivable and area under non-agricultural use respectively.

As per *Census of India*, total population of the 29 blocks of Paschim Medinipur district was 23.80 lakh in 1961, which increased in 2001 to 51.93 lakh accounting for 6.48 per cent of the total population of the State. The rate of growth of population of the district during 1961 to 1971 was 27.52 per cent, which has come down to 15.76 per cent during 1971 to 2001. The decadal growth rate of population of the district during 1971 to 2001 was below that of the State as a whole.

District/ State		Рори	lation (in	lakh)		Growth rate of population (Per cent)			
	1961	1971	1981	1991	2001	1961- 71	1971- 81	1981- 91	1991- 01
Paschim Medinipur	23.80	30.35	36.97	48.46	51.93	27.52	21.81	21.34	15.76
West Bengal	349.26	443.12	545.81	680.78	801.76	26.87	23.17	24.73	17.77
Per cent	6.81	6.85	6.77	6.59	6.48	102.42	94.13	86.29	88.69

Table 4: Population and Its Growth in Paschim Medinipur District vis-à-vis the Whole of West Bengal

#### DEMOGRAPHIC FEATURES

#### BPL Information (2002)

DEMOGRAPHIC FEATURES		BPL Information (2002)	
Population (Census 2001)	5193411	Total Rural Families	1058290
Male	2648048	Total BPL Families	349745
Female	2545363	% of BPL families	32.88%
Scheduled Castes	18.07%		
Scheduled Tribes	14.87%	Birth Rate ( Per 1000)	2.00 (2002)
Rural Population	4686264	Death Rate ( Per 1000)	7.30 (2002)
Urban Population	507147	Infant Mortality Rate	55 (2002)
		Mother Mortality Rate	1.4
Area (in Sq.K.M.)	9295.28	Couple Protection Rate	59%
Urban	218.85	Life expectancy at Birth	67.5 yrs.
Rural	9076.43		
		FISHERIES	
Total Households (2001)	900700	Total water area	18824hec.
Decennial Growth Rate	16.32%	Ponds / Tanks	18420 hec.
Density of population (Per Sq.k.m.)	561.4	River and canals	11000 hec.
Sex Ratio	962	Bills and Boars	404.00 hec.
(No. of Female per 1000 Male)	8735	Total Fisherman (in No.) Fish Production	31500
<u>Total Mouza</u> Inhabited	7498	Fish Seed	80.12 crores
Uninhabited	1237	Table Fish	48000 M.T.
Total Town	1237	Fishermen Co-Operatives & Groups	214
Municipality	8	a) Primary	23
Non - Municipal Town	6	b) Central	1
Literacy Rate (2001)	60.70%	c) Groups	190
Male	70.13%	Fisherman Model Village	3
Female	50.90%	Fishermen Houses through IAY	495
		Requirement of Table Fish	48000M.T.
MINOR IRRIGATION SOURCES			
Deep Tube Wells (DTW)	141	ANIMAL RESOURCE DEV.	
Area irrigated	4975 Hec.	Total Cattle	22.38 lakh
High Discharge Tube Wells (HDTW)	72	Buffalo	0.70 lakh
		Sheep	0.87 lakh
Area irrigated	2611 Hec.	Goat	12.35 lakh
Medium Duty Tube Wells	40	Fowl	23.84 lakh
Area irrigated	813 Hec.	Duck	4.56 lakh
Low Duty Tube Wells	442	Pig	0.75 lakh
Area irrigated	1686 Hec.	Milk Production	
Surface Flow Irrigation	8	Egg Production	
Area irrigated	2685 Hec.		
River Lift Irrigation Area irrigated	367 18719 Hec.		
AGRICULTURE (in acres)	10/19 Het.	ELECTRIFICATION	
Net area under cultivation	585222	Total Mouza	8735
Area under forest	173038	Inhabited Mouza	7478
Area under orchard & other	3855	Mouza Electrified	4654
			-62.24%
Barren & uncultivable land	20132	132 K.V. Sub-Station	4
		33 K.V. Sub-Station	23
Fallow & other current fallow	25072	Total Dom. / Comm. / Ind. Consumer	136448
Area under non-agrl use	144403	Decentralised Bulk Consumer	95
Gross Cropped area	989813	Total load demand	210 MVA
Cropping Intensity	172%	Lokedeep	3041
Net irrigated area	298672	PHE	104
% on net area	52%		-
Production (2005-06)		LAND & LAND REFORMS	
Cereals (Aush,Amon, Boro, Wheat, Maize) Area (in thousand hec.)	692 201	Total agril land vested Vested land distributed	256159.67 Acre
Area (III Uluusallu Ilec.)	683.291	יכזנפט ומווט טוזנו וגטנפט	192050.04 Acre

Production (in M.T.)	17,74,142	Patta Holders	652331 Nos.
Pulses ( Kalai, Mug, etc. )		Bargadars recorded	149173 Nos.
Area (in thousand hec.)	15.013	Land owned by Bargadar	76874 Acre
Production (in thousand M.T.)	11.622	Collection on Revenue & Cess (31/03/04)	4.21Crore
Oil Seeds ( Mustered, Til, Ground Nut		Collection on Minor Minerals	9.68 Crore
Area (in thousand hec.)	81.293		
Production (in thousand M.T.)	85.555	PANCHAYAT & R.D.	
Potato	03.333	Zilla Parishad	1
Area (in thousand hec.)	72.885	Panchayat Samity	29
Production (in thousand M.T.)	1610.39	Gram Panchayat	290
Vegetables(Bhadoi, Winter, Summer)		Gram Sabha	290
Area (in thousand hec.)	56.45	Average Electors per Gram Sabha	9427
Production (in thousand M.T.)	565.6	Gram Sansad	3491
Jute	4.22	Average Electors per Gram Sansad	787
Area (in thousand hec.)	4.22 7.935	COTTAGE & S.S.I	
Production (in thousand M.T.)	7.955		7606
Sugarcane Area (in thousand hec.)	4.06	Registered SSI (31.03.03) Employment	40398
Production (in thousand M.T.)	309.58	Unemployed assisted in PMRY	40398 1874
EDUCATION	509.58	onemployed assisted in Plviki	1074
Primary Education		Handloom	
	<b>CF</b>		10120
No. of Circles	65	Total Handlooms	10120
Govt. aided Primary Schools	4622	Registered Handloom Co-Operative	117
Total Students	449096 lakh	Looms under Co-Operative	8059
Total Teachers Sishu Siksha Kendra	11377 2496	S.C. Weavers' Co-Operative Weavers benefited in :	623
Total Students	2496 116199 lakh	a) Old age Pension	60
Sahayaks/Sahayikas	5559	b) CPF/Thrift Fund	538
Anganwadi Centres	4535	c) Work Shed Scheme	478
Special School for Child Labour	28	d) Medical facilities	339
Upper Primary Schools	747	e) Group Savings	76
PTTI	3	Sericulture	70
Secondary Education	5	Area under Mulberry cultivation	977.34Acres
Total Secondary School	747	Area under Tasar cultivation	1659 Acres
Co-Education/Boys	658	Farmers engaged in :	1000 / 10/ 00
Girls	89	a) Mulberry	1642
Higher Secondary	151	b) Tasar	1566
High School	362		
Jr. High	219	HEALTH & FAMILY WELFARE	
Sr. Madrash ( Co-ed)	3	Medinipur Medical College Hospital	1
High Madrash (Co-ed)	5	Sub-Divisional Hospital	3
Jr. Madarash	7	Rural Hospital	9
Others Educational Institutions		ВРНС	20
Teachers' Training Institute	3	P.H.C	82
College (Degree)	19	Sub-Centre	858
University (V.U.)	1	T.B. Sanatorium	1
No of Medical Colleges	1	Urban Family Welfare Centre	2
No. of Homoeopathic Medical College	1	Leprosy Control Unit	9
I.I.T. ( KGP)	1	State Homoeo Centre	40
No of I. T. I.	2	State Medical Unit	1
No of Polytechnics	1	WATER SUPPLY & SANITATION	
Total Library	158	No. of Rural Water Supply functioning	22
		Rural Population covered	2.59 lakh
		Sanitary Latrine availed families (June,01)	2.35

No. of Tube Well

Mouza covered

45 205

#### 2.12 Land Use Pattern, Cropping Intensity and Irrigation

- Distribution of geographical area of the district and land use pattern across shows that Binpur-II block has the largest geographical area followed closely by Jhargram and Salboni and the smallest block being Mohanpur.
- Narayangarh block records the largest net cropped area, the smallest being again Mohanpur.
- Area under pasture and orchard is largest in Salboni followed by Jhargram, the smallest being observed again in Mohanpur.
- It is revealed that Pingla block recorded in 2005-06 the highest cropping intensity (199 per cent) followed by Daspur-I, Sabang and Garbeta-I, Jhargram. Sankrail and Jamboni registering the lowest.

The Kangsabati Dam located on the Kumari and Kangsabati River at Mukutmonipur in Bankura District is the main irrigation scheme which provides water in agrarian fields for both Kharif and Rabi crops.

Ground water supports by dint of deep tubewells and shallow tubewells serve as supplementary irrigation.

Month	Av of 30 yr	Av of last 10 yr	2013	2014	2015	2016	Remarks
Jan	13.6	14.4	0.0	0.0	15.3	22.7	
Feb	26.0	13.8	9.8	48.0	8.7	78.6	
Mar	33.5	27.8	3.3	16.7	25.4	44.3	
Apr	48.2	47.8	62.2	9.6	126.1	5.1	
May	136.1	118.3	184.2	150.0	77.3	22.3	up to 06.05.16
Jun	236.9	255.7	185.2	152.6	146.4		
Jul	313.8	337.1	383.3	203.9	585.4		
Aug	315.2	315.9	378.3	298.3	214.8		
Sep	242.2	270.9	319.1	192.1	209.1		
Oct	132.8	127.4	394.8	50.9	24.4		
Nov	23.5	7.8	0.0	0.0	0.0		
Dec	5.8	6.4	0.0	0.0	16.8		
Yearly Total	1527.6	1543.3	1920.2	1122.1	3464.7		

 Table 5: Monthwise rainfall recorded in the District

#### Rain Recording Station:-

i) Total Number of Rain recording stations in Paschim Medinipur District.

- a) Midnapore SCRS [ at Abash, Midnapore] Ph No.-03222-275680
- b) Jhargram SARF [ at Jamda, Jhargram] Ph No.-03221-255243
- c) Pingla SARF [ on Mundamari-Moyna Road, near Mundamari] Ph No.03222-217812
- Khirpai SARF [ on Khirpai-Arambagh Road, near Khirpai]
   Ph No.03225-249732 [of the Asstt. Director of Agril (Sabong Block)]
- e) Sabong BSF [ near Barjiban on Temathani-Sabong Road] Ph No.03222-249732 [ of the Asstt. Director of Agril (Sabong Block)]

Station	SARF, Jh	argram	SARF,	Pingla	SARF, k	Chirpai	SCRS, Me	edinipur
Month	Maxi	Mini	Maxi	Mini	Maxi	Mini	Maxi	Mini
Jan	26.5	10.3	24.8	11.2	23.2	12.6	25.1	11.1
Feb	28.0	14.3	28.2	14.9	27.1	15.8	28.4	14.4
Mar	33.7	19.6	32.2	19.1	32.3	20.9	33.2	18.7
Apr	40.3	23.4	37.3	22.8	37.1	25.4	40.0	25.4
May	39.5	25.3	37.4	24.8	37.7	26.6	38.7	26.4
Jun	36.6	26.3		25.4	34.9	27.4	35.8	26.4
Jul	33.6	25.7		26.2	32.3	27.0	32.6	26.3
Aug	33.5	25.8		26.1	31.3	26.0	33.1	25.2
Sep	33.3	25.3		26.1	31.2	26.4	32.6	28.0
Oct	33.6	22.0		22.9	31.1	23.8	32.9	25.5
Nov	30.5	16.7		20.0	29.5	16.9	30.8	27.4
Dec	26.6		26.8		25.5	13.1	30.6	22.6

Temperature (°C) recorded at different Stations of the District during 2014

Table 6: Month wise Highest and Lowest Temperature recorded in the District:-

SI.	Name of the	Agricultu	ral Land (ha)	-	Grazing	Forest		Total
No	Sub-division	High	Medium	Low	land	Land (ha)	Others	area
1.	Midnapur	36430	62615	20498	7681	50150	67124	244498
2.	Kharagpur	47961	129393	39872	4383	9006	51611	282226
3.	Jhargram	71775	66851	23980	5703	73279	64889	306477
4.	Ghatal	15016	28097	31087	2404	1050	18743	96397
Total		171182	286956	115437	20171	133485	202367	929598

Table 7: Geographical Area (in Hect.)

SI. No	Name of the Sub-division	Agricultural	Agricultural Land (ha)				
		High	Medium	Low			
1.	Midnapur	23109	57772	34664			
2.	Kharagpur	39091	97728	58636			
3.	Jhargram	26469	66172	39704			
4.	Ghatal	9751	24378	14626			
Total		98420	246050	147630			

Table 8: Paddy

SI. No	Name of the Sub-division	Agricultural Land (ha)				
		High	Medium	Low		
1.	Midnapur	1999	1999	0		
2.	Kharagpur	10885	9798	1088		
3.	Jhargram	15131	15130	0		
4.	Ghatal	10178	10178	5089		
Total	<u>.</u>	38193	37105	6177		

Table 9 : Non-Paddy

SI. No.	Name of the Sub-division	Type of Crops	Area Cultivated (in Hect.)	Area under Crop insurance (in Hect.)
		1. Aman Paddy	1. Aman Paddy-115545	
1.	Midnapore	2. Potato	2. Potato-46260	
		3. Til	3. Til-23060	
2.	Kharagour	1. Aman Paddy	1. Aman Paddy-195455	
Ζ.	Kharagpur	2. Boro Paddy	2. Boro Paddy-89295	
		1. Aman Paddy	1. Aman Paddy-132345	
3.	Jhargram	2. Mustard	2. Mustard-5230	
		3. Groundnut	3. Groundnut-9350	
		1. Aman Paddy	1. Aman Paddy-48755	
	Chatal	2. Boro Paddy	2. Boro Paddy-27225	
4.	Ghatal	3. Potato	3. Potato-18150	
		4. Til	4. Til-13205	

Table 10: Crop Pattern

			Panchayat				No. of De-	No. of
SI. No.	Block name	Samity	Gram	Gram Sansad	Mouza	Inhabited Mouza	populated Mouza	House- hold
1	2	3	4	5	6	7	8	9
1	Midnapore Sadar	1	9	106	268	226	42	22833
2	Salboni	1	10	106	528	407	121	25993
3	Keshpur	1	15	185	634	541	93	40724
4	Garbeta-I	1	12	131	356	286	70	29100
5	Garbeta-II	1	10	95	334	263	71	20135
6	Garbeta-III	1	8	89	233	190	43	20472
7	Kharagpur-I	1	7	92	268	225	43	23137
8	Kharagpur-II	1	9	94	353	323	30	26304
9	Debra	1	14	174	477	458	19	41581
10	Pingla	1	10	116	182	173	9	26571
11	Keshiary	1	9	88	220	200	20	21079
12	Dantan-I	1	9	100	199	181	18	22251
13	Dantan-II	1	7	88	128	118	10	18928
14	Narayangarh	1	16	182	517	463	54	41468
15	Mohanpur	1	5	67	103	100	3	13627
16	Sabong	1	13	139	232	225	7	35696
17	Jhargram	1	13	110	604	485	119	25313
18	Binpur-I	1	10	101	553	417	136	23043
19	Binpur-II	1	10	112	470	397	73	25688
20	Jamboni	1	10	73	388	283	105	17544
21	Nayagram	1	12	90	336	291	45	20513
22	Sankrail	1	10	78	287	246	41	17202
23	Gopiballavpur-I	1	7	65	216	196	20	15139
24	Gopiballavpur-II	1	7	66	192	175	17	15663
25	Chandrakona-I	1	6	82	132	126	6	17223
26	Chandrakona-II	1	6	60	131	122	9	14863
27	Ghatal	1	12	130	145	138	7	28549
28	Daspur-I	1	10	123	162	156	6	27846
29	Daspur-II	1	14	144	87	87	0	33091
	Total :	29	290	3086	8735	7498	1237	711576

Table 11: BLOCK WISE ADMINISTRATIVE SET-UP

cl		Total	Area under	Irrigate		Num	ber of	
SI.	Name of Block	area (in	cultivation	d area	Small	Marginal	Patta	Described in the second
No.		Sq.Km.)	(hect.)	(hect.)	farmers	farmers	holders	Bargadars
1	Midnapore	336.81	17700	3399	3800	12945	22326	5339
2	Salboni	559.41	24260	10268	8825	5960	9352	5397
3	Keshpur	481.5	37580	22678	10445	15360	16326	10659
4	Garbeta-I	356.84	19891	13915	2315	23573	19596	5640
5	Garbeta-II	445.48	20550	11631	8606	3690	17600	2639
6	Garbeta-III	305.62	18885	8235	3784	6773	33688	2446
7	Kharagpur-I	281.94	18500	4705	7542	12562	19022	2963
8	Kharagpur-II	271.46	20880	18508	7562	11245	13829	5701
9	Debra	342.29	28400	13659	20865	17123	21605	9153
10	Pingla	220.24	18262	14881	12222	8895	16890	3986
11	Keshiary	292.26	21030	10183	14315	20744	15838	3767
12	Dantan – I	252.16	20663	5710	4118	12687	16442	4452
13	Dantan – II	186.48	15887	4193	4297	7775	10552	2568
14	Narayangarh	504.02	40046	11325	7064	11391	25562	9842
15	Mohonpur	140.6	12000	6185	3132	8282	6742	1747
16	Sabang	308.53	21083	15858	1687	3233	19354	6390
17	Jhargram	539.64	28806	13034	6670	12875	26685	7155
18	Binpur-I	362.96	18763	7199	3696	13261	16358	3264
19	Binpur-II	576	22870	8885	6575	14513	21564	1973
20	Jamboni	326.6	20450	6862	4892	8625	16860	3164
21	Nayagram	503.15	22800	1920	822	11345	21754	2074
22	Sankrail	275.6	20760	10589	4748	5952	7373	3292
23	Gopiballavpur-I	172	15265	7695	1338	12255	19781	1658
24	Gopiballavpur-II	201.77	14652	5070	4700	9225	16361	3125
25	Chandrakona-I	214.16	17000	8795	2725	6498	11453	5157
26	Chandrakona-II	175.03	13100	7660	3186	8076	14395	4890
27	Ghatal	229.91	17900	11450	1370	3026	7710	6852
28	Daspur-I	166.58	13200	9390	1806	21587	5283	4459
29	Daspur-II	164.8	13000	9080	1075	22630	1533	2405
	Total	9193.84	594183	282962	164182	332106	471834	132157

Table 12: LAND HOLDING PATTERN

### **CHAPTER** -3

#### HAZARD, VULNERABILITY AND RISK ASSESSMENT

A Hazard, Risk and Vulnerability Assessment (HRVA) examine the **hazards** that may impact a community and the risk that each hazard event poses to the community as a whole and to vulnerable elements of the community. The objective of the Hazard, Vulnerability and Risk Analysis is to:

- 1. Investigate prominent natural and human caused events.
- 2. Identity any threat that may require timely response to protect lives, property and reduce economic loss.
- 3. Identity vulnerable groups who need more concern during any calamity.

#### **3.1 WHAT IS A DISASTER**

- 1. Disaster may be defined as an occurrence arising with little or no warning, which causes or threatens heavy loss of life and property and, therefore, requires mobilization of resources that are to be provided by the emergency services.
- 2. Disaster is a crisis resulting from failure in human interaction with the physical and social environment. Disaster outstrips the capacity of individual and society to cope with the adversity.

Natural	Man-made	Activity based
Earth Quake	Epidemics	Industrial Accident
Flood	Terrosit attack	Road Accident
Cyclone	Climate change related	Rail Accident
Land slide	Communal, Ethnice violane	Air Accident
Epidemics		River Accident

#### **3.2 CLASSIFICATION OF DISASTER**

#### **3.3 WHAT IS A CYCLONIC STORM**

A cyclonic storm is a rotational low pressure system in tropics and is a vast violent whirl wind 150 to 800 km. across, 1 to 17 km. High, spiraling around a centre and progressing along the surface of the sea at a rate of 300 to 500 km.

"AS REGARDS CYCLONE THE ENTIRE PASCHIM MEDINIPUR DISTRICT IS A VERY HIGH DAMAGE RISK ZONE".

-- (AS per UNDP Disaster Risk Management Programme)

#### 3.3.1 STATUS OF CYCLONE WARNING CENTRES IN PASCHIM MEDINIPUR.

- a. There is only one cyclone warning dissemination system at Paschim Medinipur. The cyclone warning system has been installed in Relief Section of Paschim Medinipur Collectorate. It is not functioning properly at present and will be repaired early by the IMD, Kolkata.
- b. One Satellite Phone was provided to the Office of the District Magistrate, Paschim Medinipur earlier and it has been sent to the Disaster Managmenet Department, of Government of West Bengal for repairing.

Usually, all S.D.O.s / B.D.O.s are instructed to arrange for transmission of Cyclone message if any, at respective areas through announcement as and when required / instructed. All other concerned departments are instructed to arrange for emergent relief accordingly.

#### 3.3.2 FOUR STAGE CYCLONE WARNING SYSTEM:

**Stage I**: With the formation of Depression over Bay of Bengal, the Chief Secretary. Govt. of West Bengal is informed by the Director General of Meteorology, IMD about its formation, location and potential danger.

**Stage II**: When the depression is likely to intensify into a cyclone storm or of higher intensity and likely to hit West Bengal coast within next 48 hours the numbered cyclone alert messages are issued at regular intervals and the message is passed to the Govt. of West Bengal over fax also to AIR/TV for repeated broadcast. All the concerned officials are advised to remain in touch with IMD for latest development. Fishermen warnings are also issued regularly.

**Stage III**: When the CS/SCS/VSCS/Super Cyclone is likely to hit West Bengal coast withtin 24 hours, numbered cyclone warning bulletins are issued six times a day to Govt. of West Bengal and also to AIR/TV for repeated broadcast.

**Stage IV** : After crossing the coast a de-warning message is issued.

#### 3.3.3 STANDARD PRECAUTIONARY MEASURES

#### A. BEFORE CYCLONE SEASON

- 1. Check houses, secure loose tiles, repair doors and windows.
- 2. Remove dead or dying trees, anchor movable objects like lumber piles, loose sheets, garbage cans, sign boards etc.
- 3. Demolish condemned buildings.
- 4. Keep hurricane, torch lights ready for use with kerosene and dry cells.
- 5. Keep transistor set ready with dry cells.
- 6. Keep some wooden boards and paper tapes ready for boarding glass windows.

#### **B. WHEN CYCLONE THREATENS**

- 1. Keep radio on listen to latest weather bulletin / warning. Pass on information to others.
- 2. Avoid being misled by rumours.
- 3. Board up glass windows provide strong support to outside doors.
- 4. If wooden boards not available, paste paper strips on glasses.
- 5. Get extra dry food store extra drinking water.
- 6. Keep hurricane, lantern, torch handy.
- 7. Make provisions for children and adults requiring special diets.
- 8. Kerosene tin, cans, agricultural implements garden tools and other objects become weapons of destruction in strong winds store keep them in covered room.
- 9. Be sure that window / door on opposite side of wind can be opened.
- 10. Be alert for high waters where rivers may flood due to heavy rains.
- 11. Well build double storied buildings on high ground may serve as cyclone shelter.
- 12. Get away from low lying areas early if advised to evacuate do not run risk of being marooned.
- 13. Move valuable articles to upper floors to minimize flood damage.
- 14. Remove cattle to safer places.
- 15. Remember if "eye" passes over this area, there will be full in wind for about half an hour followed by stronger winds from opposite direction.
- 16. Be calm and meet emergency.

#### C. POST CYCLONE MEASURES

- 1. Remain in shelters until advised to return home.
- 2. Get inoculated at the nearest hospital.
- 3. Keep away from loose and dangling wire from electric lamp post.
- 4. Report anti-social activities, if noticed, to police.
- 5. Drive vehicles carefully.
- 6. Report actual losses to appropriate authorities without exaggeration.
- 7. Health dept. Should disinfect wells or other drinking water sources.
- 8. Help removing dead bodies and carcasses for immediate disposal.

#### 3.3.4 IDENTIFICATION OF CYCLONE PRONE AREAS OF THIS DISTRICT

Dantan-I & II, Mohanpur, Narayangarh, Sabong, Keshiary and Nayagram Blocks are the most vulnerable blocks which are prone to cyclonic storm. Other parts of this district may also be affected.

Standard precautionary measures as advised by the Disaster Management Department have been widely circulated to the Block, Municipal and Sub-Divisional authorities. They have also been directed to disseminate the warning massages to the public at large on receipt of alarm/weather forecast from the Metrological Department, Kolkata.

The block authorities of cyclone prone areas have been requested to prepare a contingent plan for combating cyclonic storm. A community based Disaster Management Training has been imparted to the local youths by the Civil Defence Department of the Government so that those trained personnel be deployed for rescue and relief operations etc. during disaster period.

#### 3.4 DROUGHT

Drought has been described as a "creeping disaster" in the United Nations Publications. Thus emphasizing that a situation of drought develope gradually given sufficient warning of its coverage extents and intensity unlike a flood, cyclone or earthquake which offers little or no time and little opportunity for immediate planning and preparedness.

One of the essential preparatory measures is to keep a close watch on the behaviors of Monsoon and to initiate advance action to remove or minimize the unfavourable impact of weather conditions.

#### 3.4.1 Action Plan for Drought:

A large portion of Paschim Medinipur District is a drought-prone area. This is due to undulating topography, laterite and porous soil having a little water holding capacity. Almost the whole western side of the district faces drought every year. The district had to face a severe drought in 2002 and it affected 24 blocks out of 29. As a result, cultivation of Aman paddy hampered tremendously and cattle lives were also affected. People of those 24 blocks suffered a lot due to prevailing drought situation.

#### 3.4.2 Objectives:

- 1. Focus on employment generation;
- 2. Speed up the pace of development creating employment and productive assets which would trigger the overall development;
- 3. Provide income generation activities to the affected population through SHGs for creating productive assets in affected areas e.g. water tanks, desilting of drainage canals, etc.
- 4. To create at least 1.5 lakh additional mandays per month per 1 lakh population during next 4 months.

#### 3.4.3 Suggestive areas of intervention:

- 1. Excavation / re-excavation of ponds and tanks for harvesting rain water;
- 2. Construction of field channels of RLI / DTW,
- 3. Construction of water harvesting structures and cross-bundhs on the rivulets / perennial water sources for cultivation of Rabi crops;
- 4. Development of waste lands;
- 5. Intensification of development activities in aforestation;
- 6. Repair / reconstruction of village roads;
- 7. Special wage employment programme for women/SC/ST population;
- 8. Regular monitoring of foodgrains supplies prioritization on availability of foodgrains for wage employment programmes;
- 9. Activating self-help groups for income generation.

#### **3.4.4 Action points for the Block / Gram Panchayat:**

- 1. Changes in annual action plan already prepared under NREGS, if necessary, to combat the prevailing situation;
- 2. Fill up the ponds with water by connecting this with canals in advance;
- 3. Dove tailing of various schemes towards drought management in close coordination with all departments functioning at the district level;
- 4. Enhance the water harvesting structures;
- 5. Identify lands for eligible works;
- 6. Employment generation in suitable schemes in consultation with the Agriculture, I &W, Fishery, Forestry, Animal Resource and PW Deptts.
- 7. Activate SHGs for income generating activities;
- 8. Labour intensive works should be given top priority;
- 9. Awareness generation among the people for water harvesting and water recharging / preventing moisture evaporation.

Risk Level	Extent of damage				
Damage risk level for earthquake					
High Damage Risk (H)	Gaps in walls; parts of buildings may collapse; separate parts				
	of the building lose their cohesion; and inner walls collapse				
Moderate Damage Risk (M)	Large and deep cracks on walls fall of chimneys on roofs.				
Low damage Risk (L)	Small Cracks in walls; fall of fairly large pieces of plaster,				
	pantiles slip off; cracks in chimneys, part may fall down.				
Da	mage Risk levels for Wind Storms				
Very High Damage Risk	Generally similar to: High Risk" but damage is expected to be				
(VH)	more widespread as in the case of cyclonic storms.				
High Damage Risk (H)	Boundary walls overturn, walls in house and industrial				
	structures fail; roofing sheets, and tiles or whole roofs fly;				
	large scale destruction of life-line structures such as lighting				
	and telephone poles, a few transmission line towers /				
	communication towers may suffer damage; and non				
	engineered / semi constructions suffer heavy damage.				
Moderate Damage Risk (M)	Loose tiles of clay fly, roofs sheets fixed to battens fly;				
	moderate damage to telephone and lighting poles; moderate				
	damage to non-engineered/semi-engineered buildings.				
Very Low	Loose metal or fibre cement sheets fly; a few lighting and				
damage Risk	telephone poles go out of alignment; sign boards hoardings				
(VL)	partially damaged; well detailed non-engineered/semi-				

	engineered buildings suffer very little damage.
	Damage Risk levels for Flood
Very High Damage Risk (VH)	Total collapse of buildings; roof and some walls collapse;
	floating away of sheets, thatch etc; erosion of foundation;
	severe damage to life line structures and systems.
High Damage Risk (H)	Gaps in wall; punching of holes through wall by flowing water; parts of buildings may collapse; light roofs float away; erosion of foundation, sinking or tilting; undercutting of
	floors, partial roof collapse.
Moderate Damage Risk (M)	Large and deep cracks in walls; loss of belongings; damage to electric fittings.
Low damage Risk (L)	Small cracks in walls; fall of fairly large pieces of plaster
Very Low damage Risk (VL)	Fine cracks in plaster; fall of small pieces of plaster.

#### Table 13: Damage Risk Level for Earthquake, Wind Storms & Flood

#### 3.5 RISK ANALYSIS

#### Flood

The main reasons for flood in the district are as following-

- A dam at the confluence of river Kangsabati and river Kumari at Ambikanagar in the district of Bankura was constructed for providing irrigation as well as insurance against drought and moderate floods in the area. Before construction of Dam, there was free flow through the river and the river was capable to carry adequate floodwater. After construction of Dam, water carrying capacity of the river has been reduced gradually due to siltation of the river bed and non-release of flushing dose from the dam time to time.
- 2. The down stream of the river gets silted up constantly due to tidal effect.
- 3. Besides, this lower part of the river has been jacketed by putting up and raising of ex-zamindary bundhs.
- 4. Due to the gentle longitudinal slope of the river bed it has lost drainage efficiency.
- 5. Construction of boro-bundhs across the river for Rabi and Boro irrigation are also causing siltation of the river-bed.
- 6. Other rivers of the district such as Keleghai, Subarnarekha, Silabati, Rupnarayan are also causing floods due to the same reasons.
- 7. The major cause of flood in Kangsabati basin is not the local rainfall, but the spill way discharge of water from Kangsabati Dam. If the release of water from Kangsabati Dam can be regulated in a proper way, intensity of flood can be reduced.

Total rainfall
1298.8 mm.
2106.0 mm.
1780.44 mm.
1270.1 mm.
1001.1 mm.
1717.9 mm.
1113.3 mm.
2331.26 mm
1157.163 mm
1449.7 mm

#### The average rain fall of the district since 2006

AVERAGE ANNUAL RAINFALL - 1600 MM

#### TABLE 14: REPORT ON RAIN FALL OF THE DISTRICT

1.	Ghatal			
2.	Balichak	Operated by Irrigation & Water Ways		
3.	Lachmapur	Operated by Irrigation & Water Ways Department		
4.	Garhbeta			
5.	Sabong			
6.	Midnapore			
7.	Pingla			
8.	Sabong	Operated by Agriculture Department		
9.	Khirpai			
10.	Jhargram			

#### Table 15: Rainfall gauge station

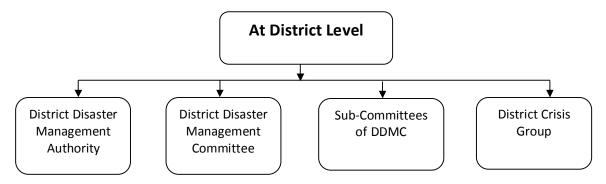
#### Following steps should be taken to ensure prompt action:

- 1. During the rainy season, special importance should be given to the collection and dissemination of report on the rainfall in the district particularly in the catchment areas of the Kangsabati, Rupnarayan, Keleghai, Kapaleswari, Kshirai and Silabati rivers.
- 2. The discharge of water from Kangsabati and D.V.C. dams should be monitored and in the case of the emergency discharge of water, message should be transmitted on an emergent basis.
- 3. The Assistant Engineer, Central Water Commission, Paschim Medinipur should send reports regularly on discharge of water from Durgapur barrage and Kangsabati dam.
- 4. Reports of water level in important rivers as well as warning received from Indian Meteorological Department, Kolkata should be communicated to Block level forthwith.
- 5. The Executive Engineers, Midnapore West Division, Midnapore East Division and Kangsabati Canal Projects are requested to send reports on water level at various gauge points on important embankments regularly during monsoon.
- 6. The Principal Agricultural Officer, Paschim Medinipur should send daily rainfall reports at various rain gauge stations under his jurisdictions.
- 7. Early receipt of the information of the discharge from D.V.C. is important for assessment of flood situation and taking precautionary measures particularly for Ghatal Subdivision.

### CHAPTER- 4

#### DISASTER MANAGEMENT: FUNCTIONAL STRUCTURE IN THE DISTRICT

The disaster management will be more effective and sustainable if it is instituonalized. For this purpose Government of India has already passed the Disaster Management Act, 2005 Act No.53 of 2005, on 23rd December, 2005, which has already been adopted by Government of West Bengal. The Government of West Bengal, in exercise of powers conferred by the Act, has established the West Bengal State Disaster Management Authority vice Notification No.1281-FR-1st August, 2007 and also established District Disaster Management Authority vide Notification No.1291-FR-1st August 2007. The District Magistrate is overall in charge for the entire disaster management activities in the District. As per Section 28 of the Disaster Management Act, 2005, the District Authority may constitute one or more Advisory Committee and District Disaster Management Committee for better implementation of disaster management activities in the district.



#### 4.1 District Disaster management authority

As per Notification No.1291-FR-1st August, 2007 the District Disaster Management authority consisting Chairperson and six members having Head Quarter at District level has been established. It acts as the district planning, coordinating and implementing body for disaster management and take all measures for the purpose of Disaster Management in accordance with the guidelines laid down by the National and the state Authority

#### District Disaster Management Authority (D.D.M.A.) (GO No.1308-FR dated 01.08.2007)

- 1. Collector of the District: CHAIRPERSON
- 2. Sabhadhipati of Zillah Parishad: CO-CHAIRPERSON
- 3. Addl. District Magistrate (Disaster Management) : CEO, Ex-officio Member
- 4. Superintendent of Police: Ex-officio Member
- 5. Chief Medical Officer of Health: Ex-officio Member
- 6. Executive Engineer, Irrigation : Ex-officio Member
- 7. All Sub-Divisional Officers : Ex-officio Member

At the District Level, there should be a District Disaster Management committee, at Block Level, there should be a Block Disaster Management Committee and at village level there should be village level there should be village Disaster Management Committee.

Apart from these disaster management committees, at each level there should be a disaster management plan as per vulnerability to disaster of that particular area along with the various task forces like search and rescue, first aid, early warning system, food management, shelter management, dead body disposal force etc.

At the Village Level, Panchayat are the decision making bodies of all development activities in the villages. Therefore, every Panchayat should have a Village level Disaster Management Committee (VDMC) headed by the Pradhan which is responsible for carrying out activities from Planning to Execution in Disaster Management. There should be a separate village disaster management plan for every village as per vulnerability to disaster of the particular village. The plan encompasses prevention, mitigation and preparedness measures. The VDMC chaired by Pradhan includes, ward members, gramsevak, local Government functionaries including doctors/paramedics of primary health centers located in the village, primary school teachers etc. also a search and rescue team as well as first aid team have to be set up and trained at every village. The Disaster Management Teams at the village level will consist of members of youth organizations like Nehru Yuva Kendra and other non-governmental organizations as well as able bodied volunteers from the village. The teams are to be provided basic training in evacuation, search and rescue, first aid trauma counseling etc.

At Sansad Level, the village where Sansad members are members of VDMC they should get involved in taking all sort of major decisions related to Disaster Management, whether it is the Disaster Management Preparedness Plan or preparation to respond during the disaster. They are important identities in the village representing the community. The Disaster Management Committee will review the disaster management plan at least once in a year. It would also generated awareness among the people in the village about do's and do not do's for specific hazards depending on the vulnerability of the village.

At Block Level, every Block in the district should have a Block Disaster Management Committee headed by Chairperson Panchayat Samiti and all line departments at block level are its members.

**At District Level**, the disaster management committee should be constituted under the chairmanship and co-chairpersonship of Deputy Commissioner and Chairperson respectively.

The District Disaster Management Authority shall act as the District Planning; coordinating and implementing body for disaster management and take all measures for the purpose of disaster management in the district in accordance with the guidelines laid down by the National Authority and the State Authority.

#### 4.1.1 The role of District Disaster Management Authority

- I. Prepare a disaster management plan including district response plan for the district;
- Coordinate and monitor the implementation of the National Policy, West Bengal State Disaster Management Policy, national Disaster Management plan, West Bengal Disaster Management Plan and District Disaster Management Plan;
- III. Ensure that the areas in the district vulnerable to disasters are identified and measures for the prevention of disasters and the mitigation of its effects are undertaken by the departments of the Government at the district level as well as by the local authorities.
- IV. Ensure that the guidelines for prevention of disasters, mitigation of its effects, preparedness and response measures as laid down by the National Authority and the West Bengal State Authority are followed by all departments of the Government at the district level and the local authorities in the district;
- V. Give directions to different authorities at the district level and local authorities to take such other measures for the prevention or mitigation of disasters as may be necessary.
- VI. Lay down guidelines for prevention of disaster management plans by the departments of the Government at the districts level and local authorities in the district;

- VII. Monitor the implementation of disaster management plans prepared by the departments of the Government at the district level.
- VIII. Lay down guidelines to be followed by the Departments of the West Bengal Government at the district level for purpose of integration of measures for prevention of disasters and mitigation in their developmental plans and projects and provide necessary technical assistance therefore;
- IX. Monitor the implementation of measures referred to in Item N.
- X. Review the state capabilities for responding to any disaster or threatening disaster situation in the district and give directions to the relevant departments or authorities at the district level for their up-gradation as may be necessary.
- XI. Review the preparation measures and give directions to the concerned departments at the district level or other concerned authorities where necessary for bringing the preparedness measures to the levels required for responding effectively to any disaster or threatening disaster situation;
- XII. Organize and coordinate specialized training programmes for different levels of officers, employees and voluntary rescue workers in the district;
- XIII. Facilitate community training and awareness programmes for prevention of disaster or mitigation with the support local authorities, government and non-governmental organisations;
- XIV. Set up, maintain, review and upgrade the mechanism for early warnings and dissemination of proper information to public;
- XV. Prepare, review and update district level response plan and guidelines;
- XVI. Coordinate response to any threatening disaster situation or disaster;
- XVII. Ensure that the departments of the Government at the district level and the local authorities prepare their response plans in accordance with the district response plan;
- XVIII. Lay down guidelines for, or give direction to, the concerned department of the Government at the district level or any other authorities within the local limits of the district to take measures to respond effectively to any threatening disaster situation or disaster;
- XIX. Advise, assist and coordinate the activities of the Departments of the Government at the district level, statutory bodies and other governmental and nongovernmental organisations in the district engaged in the disaster management;
- XX. Coordinate with, and give guidelines to, local authorities in the district to ensure that measures for the prevention or mitigation of threatening disaster situation or disaster in the district are carried out promptly and effectively;
- XXI. Provide necessary technical assistance or give advice to the local authorities in the district for carrying out their functions;
- XXII. Review development plans prepared by the Departments of the Government at the district level, statutory authorities or local authorities with a view to make necessary provisions therein for prevention of disaster or mitigation.
- XXIII. Examine the construction in any area in the district and, if it is of the opinion that the standards for the prevention of disaster or mitigation laid down for such construction is not being or has not been followed, may direct the concerned authority to take such action as may be necessary to secure compliance of such standards;
- XXIV. Identity buildings and places which could, in the event of any threatening disaster situation or disaster, be used as relief centres or camps and make arrangements for water supply and sanitation in such buildings or places;
- XXV. Establish stockpiles of relief and rescue materials or ensure preparedness to make such materials available at a short notice;
- XXVI. Provide information to the State Authority relative to different aspects of disaster management;
- XXVII. Encourage the involvement of non-governmental organisations and voluntary social-welfare institutions working at the grassroots level in the district for disaster management;
- XXVIII. Ensure communication systems are in order, and disaster management drills are carried out periodically;

XXIX. Perform such other functions as the West Bengal Government or the West Bengal Disaster Management authority may assign to it or it deems necessary for disaster management in the district.

#### 4.2 Disaster Management Committee (DDMC)

Disaster is caused by various types of calamities and each calamity creates its own problems. To handle and solve all such problems, a well knit organisation and trained man-power is required and team or high level officials required for managing the disaster. To minimize the effects of disaster, proper planning and coordination at the level of the Chairperson of the District Disaster Management Authority is must. Therefore, District Disaster Management Committee (DDMC) under the chairmanship of Deputy Commissioner should be formed. The Committee should meets once in a year under the chairmanship of the Deputy Commissioner to review the overall mitigation and preparedness activities in respect of Disaster management in the district. The Committee should consists of the following functionaries-

#### DISTRICT DISASTER MANAGEMENT COMMITTEE, PASCHIM MEDINIPUR

1.	The Sabhadhipati, Zilla Parishad, Paschim Medinipur	Chairman.
2.	The District Magistrate, Paschim Medinipur	Vice-chairman
3.	The Additional District Magistrate (Gen), Paschim Medinipur	Member Secretary
4.	The Superintendent of Police, Paschim Medinipur	Member
5.	The Karmadhakshya, Tran Sthayee Samity, Zilla Parishad, Paschim Medinipur.	Member
6.	The Chief Medical Officer of Health., Paschim Medinipur	Member
7.	The Executive Engineer, P.W.D., Paschim Medinipur	Member
8.	The Executive Engineer, P.H.E., Paschim Medinipur	Member
9.	The Executive Engineer, I.&W.Deptt., Paschim Medinipur	Member
10.	The Principal Agriculture Officer, Paschim Medinipur	Member
11.	The District Animal Resources Dev. Officer, Paschim Medinipur	Member
12.	The District Disaster Management Officer, Paschim Medinipur	Member
13.	The District Inspector of Schools (Primary), Paschim Medinipur	Member
14.	The District Inspector of Schools (Secondary), Paschim Medinipur	Member
15.	Hon'ble Members of Legislative Assembly	Member
	(All MLAs of Paschim Medinipur District)	

In the similar manner disaster management committees have been constituted at the subdivision lvel and block level to coordinate and supervise the disaster management operations.

:

:

#### Sub -Divisional Disaster Management Committee

- 1. Sub Divisional Officer
- 2. Sub Divisional Disaster Management Officer
- 3. Subdivisional Controller of Food & Suppliers
- 4. Subdivisional Police Officer
- 5. Subdivisional Officer (Irrigation)
- 6. Secretary, Red Cross Society
- 7. Subdivisional Agriculture Officer
- 8. Assistant Engineer ( PWD )
- 9. Assistant Engineer (PWD Roads)
- 10. Assistant Chief Medical Officer of Health
- 11. O/C Civil Defence
- 12. Members of Legislative Assembly
- 13. Chairperson of all municipality
- 14. All B.D.Os & All Sabhapaties

- Chairperson
- Convener /Member

#### **Block level Disaster Management Committee**

1. Sabhapati, Panchayat Samity

### Chairperson

- 2. Block Development Officer
- 3. Block Disaster Management Officer
- 4. Agriculture Development Officer
- 5. Block Medical Officer of Health
- 6. O/C of Police Station
- 7. Karmadhakshya of Tran Styaee Samity
- 8. All Pradhans
- 9. All M.L.A in the block area
- 10. All block level officers of line departments

#### District Crisis Management Group (GO No.401 (35)-RL/O/I/7M-37/08 dated 03.03.2016)

:

:

- 1) The District Magistrate will head the District Crisis Management Group. It will have the following members:
  - a) Commissioner of Police / Superintendent of Police
  - b) A representative of IB
  - c) Dy. Development Commissioner / Additional District Magistrate

Any other district officer, as appropriate may be co-optd as a member, Senior most officer of the Armed Forces and CAPFs posted in the district be also included in the Group. Where the NSG have been requisitioned for assistance, the NSG Task Force Commander may be co-opted as a member. Where NDRF is deployed or stationed, their representative may be co-opted as a member.

- 2) This Group will be responsible for on-scene management of the incident / emergency in the district level. All agencies will provide resources to this Group as required. Where a specialist Response team is deputed by the State / Central Group, this Group will normally abide by the advice of the said specialist Response team; but the ultimate decision will be that of the District / State Crisis Management Group.
- 3) There will be Control Room at the State level and at the district levels. The Control Room will be linked to the Control of the Ministry of Home Affairs by telephones, fax, interence and satellite phones.
- Regular communication exectse shall be conducted with all stakeholders.
- 5) District Crisis Management Group will also meet periodically at least once in three months and as and when a crisis is at hand.
- 6) The District Magistrate will brief the media suitably from time to time regarding the progress in handling the contingency / emergency.

Secretary

### **CHAPTER-5**

#### **REHABILITATION AND RECONSTRUCTION PLAN**

Rehabilitation and reconstruction comes under recovery phase immediately after relief and rescue operation of the disaster. This post disaster phase continues until the life of the affected people comes to normal. This phase mainly covers damage assessment, disposal of debris, disbursement of assistance for houses, formulation of assistance packages, monitoring and review, cases of non-starters, rejected cases, non-occupancy of houses, relocation, town planning and development plans, awareness and capacity building, housing insurance, grievance redressal and social rehabilitation etc.

#### 5.1 Post Disaster Reconstruction and Rehabilitation

Post disaster reconstruction and rehabilitation should pay attention to the following activities for speedy recovery in disaster hit areas. The contribution of both government as well as affected people is significant to deal with all the issues properly.

Damage assessment Disposal of debris Disbursement of assistance for houses Formulation of assistance packages Monitoring and review Cases of non-starters, rejected cases, non-occupancy of houses Relocation Town planning and development plans Reconstruction as Housing Replacement Policy Awareness and capacity building Housing insurance Grievance redressal

#### 5.2 Administrative Relief

The district is the primary level with requisite resources to respond to any natural calamity, through the issue of essential commodities, group assistance to the affected people, damage assessment and administrating appropriate rehabilitation and restoration measures.

The district level relief committee consisting of official and non-official members including the local legislators and the members of parliament review the relief measures. Paschim Medinipur district is sub-divided into 4 sub-divisions i.e. Medinipur Sadar, Kharagpur, Jhargram and Ghatal. The head of sub-division is called the Sub-Divisional Officer (SDO) while development officer (BDO). When a disaster is apprehended, the entire machinery of the district, including the officers of technical and other departments, swings into action maintains almost continuous contact with each village in the disaster threatened area.

#### 5.3 Reconstruction of House Damaged / Destroyed

House should be reconstructed in the disaster hit areas according to the following instructions:

- Owner Driven Reconstruction
- Public Private Partnership Programme (PPPP)

- Under the PPPP the house are reconstructed by the NGOs for the beneficiaries to be registered in the joint names of the husband and wife.
- All the houses should be insured.
- Owner Driven Reconstruction
- > Financial, technical and material assistance provided by the Government.
- > The designs for seismic reconstruction of houses provided by the Government.
- > The material assistance provided through material banks at subsidized rates.
- Design of 20 model houses provided to the public to choose from with an option to have one's own design.

#### 5.4 Military Assistance

If the district administration feels that the situation is beyond its control then immediate military assistance could be sought for carrying out the relief operation.

#### 5.5 Medical Care

Specialized Medical Care may be required to help the affected population preventive medicine may have to be taken to prevent outbreak of diseases.

#### 5.6 Epidemics

In the relief camps set up for the affected population, there is a likelihood of epidemics from a number of sources. The strategy should be to subdue such sources and immunize the population against them. The public health centres, health departments can practice vaccination drives, public awareness to drink boiled water, use chlorine tablets to purify the water sources.

#### 5.7 Crops Disposal

Disposal of dead bodies is to be carried out as a part of the operation to prevent outbreak of epidemics. Minimum official requirements should be maintained as it is a very sensitive issue. The following points may be considered by the concerned authorities at the time of corpse disposal:-

- 1. Mass photographs of corpses,
- 2. Consent of the relatives or hand over them
- 3. Make panchnama of concerned localities.

#### 5.8 Salvage

A major effort is needed to salvage destroyed structure and property. Essential services like communications, roads, bridges, electricity would have to be repaired and restored for normalization of activities.

#### 5.9 Outside Assistance

During disaster situation, considerable relief flows in from outside, thus there is an immediate need to co-ordinate the relief flows so that the maximum coverage is achieved and there is no duplication of work in the same area.

#### 5.10 Special Relief

Along with compensation packages, essential items may have to be distributed to the affected population to provide for temporary sustenance.

#### 5.11 Information

Information flow and review is essential part of the relief exercise. Constant monitoring is required to assess the extent of damage, which forms the basis of further relief to the affected areas.

#### 5.12 Social Rehabilitation

#### **Disabled persons**

- ☑ Artificial limbs fitted to affected persons.
- Image: Modern wheelchairs, supportive devices provided.

#### Children

- ☑ Orphaned children are fostered.
- Day centers set up
- Orphanages established.
- Child help lines established.

#### Paraplegics

- ☑ Pension scheme introduced for paraplegics.
- Physiotherapy under continuous supervision of doctors.

#### **Old Persons**

- ☑ Aged persons given pensions.
- Old Age Homes established.

#### Women

Pension sanctioned.

### **CHAPTER-6**

### SOME VALUABLE INFORMATION AND DISASTER SPECIFIC ACTION PLAN / STANDARD OPENING PROCEDURE FOR PASCHIM MEDINIPUR DISTRICT ADMINISTRATION

#### 6.1 FLOOD PRONE AREAS

The topography of the district is such that eastern part of the district is affected more than the western part of the district. The list of affected blocks and municipalities is as follows:

Name of the Sub-Division	Vulnerable Blocks / Municipality	Partly affected Blocks / Municipality	Water logging Blocks / Municipality					
	1. Ghatal	1. Chandrakona-I	1. Chandrakona-II					
	2. Daspur-l	2. Kharar Municipality	2. Khirpai Municipality					
Ghatal	3. Daspur-II	3.Ramjibanpur Municipality	3.Chandrakona Municipality					
	4. Chandrakona-I		4. Ghatal Municipality					
	5. Chandrakona-II							
	6. Sabong	4. Dantan-I	5. Kharagpur-I					
	7. Pingla	5. Dantan-II	6. Kharagpur-II					
Kharagpur	8. Narayangarh	6. Debra	7. Keshiary					
		7. Mohanpur						
	9. Medinipur Sadar	8. Garhbeta-I	8.Midnapur Municipality					
	10. Keshpur							
Medinipur Sadar	11. Garhbeta-II							
odddi	12. Garhbeta-III							
		9. Gopiballavpur-I						
		10. Gopiballavpur-II						
Jhargram		11. Nayagram						
		12. Binpur-l						
		13. Sankrail						

## 6.2 RESERVE STOCK OF RELIEF MATERIALS

Items	Available	Further Requirement
Polysheet	30,137 (N.C.)	50,000 Pcs.
Saree	3462 Pcs.	10,000 Pcs.
Dhuti	1155 Pcs.	10,000 Pcs.
Lungi	2611 Pcs.	50,000 Pcs.
Children Garments	1300 Pcs.	20,000 Pcs.
Blankets	555 Pcs.	10,000 Pcs.
Male Wrapper	2660 Pcs.	10,000 Pcs.
Salwar Kamij	1900 Sets.	10,000 Sets.
Punjabi & Paijama	1800 Pcs.	10,000 Sets.
Spl. GR (Rice)	102.1 MT	500 MT
Spl. GR (Wheat)	Nil	100 MT

#### The present stock position of Relief Material and foodgrains at the District Hqrs. is as follows:

# 6.3 PRESENT POSITION AND FURTHER REQUIREMENT OF RELIEF CONTINGENCY FUND, CASH G.R AND STARVATION GR FOR THE YEAR 2016-17

Name of item	Total amount received	Expenditure incurred / disbursement / sub- allotment made in this month	Balance in hand	Further requirement
Contingency fund U/H "2245"	Nil	Nil	Nil	Rs.50,00,000/-
Cash G.R.	Nil	Nil	Nil	Rs.5,00,000/-
Starvation GR	Nil	Nil	Nil	Rs.5,00,000/-

## 6.4 CAMPING SITES

After receiving the flood warning message people staying in low-lying areas which are inundated in every flood should be alerted first. They should be shifted to safer locations and different camping sites. A list of camping sites is given below:

# LIST OF CAMPING SITES

### **GHATAL SUBDIVISION**

#### **GHATAL BLOCK**

Name of school used as rescue shelter	Latitude	Longitude
Sultanpur Pry. School	22.46146	87.42289
Laxmanpur Pry. School	22.45125	87.42430
Soai Pry. School	22.45455	87.44022
Kismat Dirghagram High School	22.43172	87.42515
Khasbarh High School	22.44483	87.44028
Irhpala High School	22.44318	87.42420
Joykundu GP Office	22.43552	87.43127
Jodupur Flood shelter (Abondand)	22.43123	87.42230
Methela Pry. school	22.42177	87.44031

DoulatchakFlood Shelter         22.42240         87.45329           Baragati Harijan Pry. school         22.42135         87.45307           Banharisingpur Promodh Dasgupta High School         22.44355         87.44445           Dandipur Manmatha Hazra High School         22.441221         87.41598           Jalsara Flood Shelter         22.40476         87.39488           Birsingha Football Ground         22.40471         87.39584           Mulgram Pry. School         22.40471         87.39504           Alui High School         22.39480         87.38595           Dharampur Pry. School         22.39230         87.38595           Dharampur Pry. School         22.39200         87.38555           Chaklachipur High Madrasha         22.37449         87.38034           Dighaanandapur Flood Shelter         22.37359         87.38440           Konarpur Sitalananda High School         22.37359         87.38440           Konarpur Sitalananda High School         22.37359         87.38073           Gholsai GP Office         22.36352         87.37309           Raghunathpur High School         22.37392         87.41125           Ajabnagar - I GP Office         22.37392         87.41427           BangralPry. School         22.38326         87.41125	Kharakpur Pry. School	22.42319	87.44263
Banharisingpur Promodh Dasgupta High School         22.44355         87.44445           Dandipur Manmatha Hazra High School         22.41221         87.41598           Jalsara Flood Shelter         22.40476         87.39488           Birsingha Football Ground         22.40471         87.39588           Mulgram Pry. School         22.30480         87.38595           Dharampur Pry. School         22.3920         87.38595           Dharampur Pry. School         22.39000         87.38595           Dharampur Pry. School         22.39000         87.38595           Chaklachipur High Madrasha         22.37449         87.38034           Dighaanandapur Flood Shelter         224021.6''         8738'25''           Maharajpur High School         22.37359         87.38440           Konarpur Sitalananda High School         22.37089         87.37223           Chowka Netaji Bidyamandir         22.36352         87.37309           Raghunathpur High School         22.36352         87.37135           Gholsai GP Office         22.36352         87.37135           Gholsai Flood Shelter         22.36352         87.41125           Ajabnagar - I GP Office         22.38246         87.41147           BangralPry. School         22.40216         87.42053 <td></td> <td>22.42240</td> <td>87.45329</td>		22.42240	87.45329
Dandipur Manmatha Hazra High School         22.41221         87.41598           Jalsara Flood Shelter         22.40476         87.39488           Birsingha Football Ground         22.40471         87.39588           Mulgram Pry. School         22.40027         87.39504           Alui High School         22.39480         87.38595           Dharampur Pry. School         22.39230         87.39592           Iswarpur Pry. School         22.39000         87.38555           Chaklachipur High Madrasha         22.37449         87.38034           Dighaanandapur Flood Shelter         224021.6''         8738'25''           Maharajpur High School         22.37359         87.38440           Konarpur Sitalananda High School         22.37089         87.37223           Chowka Netaji Bidyamandir         22.36352         87.37309           Raghunathpur High School         22.36352         87.37135           Gholsai GP Office         22.37392         87.41125           Ajabnagar - I GP Office         22.38236         87.41447           BangralPry. School         22.38324         87.41115           Rathipur Bardabanipith High School         22.38324         87.41115           Jabnagar - I GP Office         22.38246         87.41447	Baragati Harijan Pry. school	22.42135	87.45307
Jalsara Flood Shelter         22.40476         87.39488           Birsingha Football Ground         22.40471         87.39588           Mulgram Pry. School         22.40027         87.39504           Alui High School         22.39480         87.38595           Dharampur Pry. School         22.39230         87.38595           Disharampur Pry. School         22.39200         87.38555           Chaklachipur High Madrasha         22.37449         87.38034           Dighaanandapur Flood Shelter         224021.6"         8738'25"           Maharajpur High School         22.37417         87.39323           Islampur GP Office         22.37359         87.38440           Konarpur Sitalananda High School         22.37089         87.37223           Chowka Netaji Bidyamandir         22.36352         87.37309           Raghunathpur High School         22.36352         87.37135           Gholsai GP Office         22.36352         87.37135           Gholsai Flood Shelter         22.37329         87.41115           Ajabnagar - I GP Office         22.38324         87.40416           Joynagar High School         22.38324         87.41417           Balaramgarh High Madrasa         22.39490         87.41396           Ghatal Block HQ	Banharisingpur Promodh Dasgupta High School	22.44355	87.44445
Birsingha Football Ground         22.40471         87.39588           Mulgram Pry. School         22.40027         87.39504           Alui High School         22.39480         87.38595           Dharampur Pry. School         22.39200         87.38595           Dharampur Pry. School         22.39000         87.38355           Chaklachipur High Madrasha         22.37449         87.38034           Dighaanandapur Flood Shelter         224021.6''         8738'25''           Maharajpur High School         22.37417         87.39323           Islampur GP Office         22.3709         87.38440           Konarpur Sitalananda High School         22.36352         87.37309           Raghunathpur High School         22.36352         87.37309           Raghunathpur High School         22.36352         87.37309           Jamira High School         22.36352         87.37135           Gholsai Flood Shelter         22.36352         87.3716.4''           ElochakFlood Shelter         22.37392         87.41125           Ajabnagar - I GP Office         22.38346         87.41147           BangralPry. School         22.38346         87.41115           Rathipur Bardabanipith High School         22.38346         87.41135           Joynag	Dandipur Manmatha Hazra High School	22.41221	87.41598
Mulgram Pry. School         22.40027         87.39504           Alui High School         22.39480         87.38595           Dharampur Pry. School         22.39230         87.39592           Iswarpur Pry. School         22.39000         87.38355           Chaklachipur High Madrasha         22.37449         87.38034           Dighaanandapur Flood Shelter         224021.6''         8738'25''           Maharajpur High School         22.37449         87.38034           Dighaanandapur Flood Shelter         22.37447         87.39323           Islampur GP Office         22.37359         87.38440           Konarpur Sitalananda High School         22.37089         87.37233           Chowka Netaji Bidyamandir         22.36352         87.37309           Raghunathpur High School         22.36352         87.37135           Gholsai GP Office         22.36352         87.37135           Gholsai Flood Shelter         22.37392         87.41125           Ajabnagar - I GP Office         22.38326         87.41447           BangralPry. School         22.38346         87.41147           Balaramgarh High Madrasa         22.39490         87.41336           Ghatal Block HQ         22.40216         87.45553           Pratappur Golap Sunda	Jalsara Flood Shelter	22.40476	87.39488
Alui High School         22.39480         87.38595           Dharampur Pry. School         22.39230         87.39592           Iswarpur Pry. School         22.39000         87.38355           Chaklachipur High Madrasha         22.37449         87.38034           Dighaanandapur Flood Shelter         224021.6''         8738'25''           Maharajpur High School         22.37417         87.39323           Islampur GP Office         22.37359         87.38440           Konarpur Sitalananda High School         22.37089         87.37223           Chowka Netaji Bidyamandir         22.36352         87.3709           Raghunathpur High School         22.36305         87.36492           Jamira High School         22.36'35.1''         87.37135           Gholsai GP Office         22.36'35.1''         87.37146.4''           ElochakFlood Shelter         22.36'35.1''         87.37146.4''           Iaongral Pigh School         22.38326         87.41125           Ajabnagar - I GP Office         22.38326         87.41447           BangralPry. School         22.39490         87.41353           Jaynagar High School         22.40216         87.41353           Balaramgarh High Madrasa         22.39020         87.41353           Pratapp	Birsingha Football Ground	22.40471	87.39588
Dharampur Pry. School         22.39230         87.39592           Iswarpur Pry. School         22.39000         87.38355           Chaklachipur High Madrasha         22.37449         87.38034           Dighaanandapur Flood Shelter         224021.6''         8738'25''           Maharajpur High School         22.37417         87.39323           Islampur GP Office         22.37359         87.38440           Konarpur Sitalananda High School         22.37089         87.37223           Chowka Netaji Bidyamandir         22.36352         87.37309           Raghunathpur High School         22.36352         87.37309           Raghunathpur High School         22.36352         87.37135           Gholsai GP Office         22.36352         87.37135           Gholsai Flood Shelter         22.36351.'''         87.3716.4''           ElochakFlood Shelter         22.38236         87.41447           BangralPry. School         22.38324         87.40416           Joynagar High School         22.39490         87.41253           Rathipur Bardabanipith High School         22.39490         87.41353           Pratappur Golap Sundari High School         22.39020         87.41353           Pratappur Golap Sundari High School         22.39020         87.45553	Mulgram Pry. School	22.40027	87.39504
Iswarpur Pry. School         22.39000         87.38355           Chaklachipur High Madrasha         22.37449         87.38034           Dighaanandapur Flood Shelter         224021.6''         8738'25''           Maharajpur High School         22.37417         87.39323           Islampur GP Office         22.37359         87.38440           Konarpur Sitalananda High School         22.37089         87.37223           Chowka Netaji Bidyamandir         22.36352         87.3709           Gholsai GP Office         22.36352         87.37309           Raghunathpur High School         22.36305         87.36492           Jamira High School         22.36352         87.37135           Gholsai Flood Shelter         22.36'35.1''         87.37'16.4''           ElochakFlood Shelter         22.38236         87.41125           Ajabnagar - I GP Office         22.38236         87.41447           BangralPry. School         22.40216         87.42053           Joynagar High School         22.40208         87.41353           Pratappur Golap Sundari High School         22.40208         87.41353           Pratappur Golap Sundari High School         22.39020         87.45553           Shyamsundarpur Rajkumar High School         22.3900         87.45553 </td <td>Alui High School</td> <td>22.39480</td> <td>87.38595</td>	Alui High School	22.39480	87.38595
Chaklachipur High Madrasha         22.37449         87.38034           Dighaanandapur Flood Shelter         224021.6″         8738'25″           Maharajpur High School         22.37417         87.39323           Islampur GP Office         22.37359         87.38440           Konarpur Sitalananda High School         22.37089         87.37223           Chowka Netaji Bidyamandir         22.35400         87.38073           Gholsai GP Office         22.36352         87.37309           Raghunathpur High School         22.36352         87.37492           Jamira High School         22.36352         87.37135           Gholsai Flood Shelter         22.36332         87.3715.4″           ElochakFlood Shelter         22.37392         87.41125           Ajabnagar - I GP Office         22.38324         87.40416           Joynagar High School         22.38324         87.40416           Joynagar High School         22.40208         87.4115           Rathipur Bardabanipith High School         22.40208         87.41353           Pratappur Golap Sundari High School         22.39040         87.41353           Pratappur Golap Sundari High School         22.3900         87.45553           Shyamsundarpur Rajkumar High School         22.3900         87.45553	Dharampur Pry. School	22.39230	87.39592
Dighaanandapur Flood Shelter         224021.6''         8738'25''           Maharajpur High School         22.37417         87.39323           Islampur GP Office         22.37359         87.38440           Konarpur Sitalananda High School         22.37089         87.37223           Chowka Netaji Bidyamandir         22.35400         87.38073           Gholsai GP Office         22.36352         87.37309           Raghunathpur High School         22.36352         87.37309           Jamira High School         22.36352         87.37135           Gholsai Flood Shelter         22.36352         87.37135           Gholsai Flood Shelter         22.36'35.1''         87.3716.4''           ElochakFlood Shelter         22.37392         87.41125           Ajabnagar - I GP Office         22.38326         87.41447           BangralPry. School         22.38324         87.40416           Joynagar High School         22.40216         87.42053           Balaramgarh High Madrasa         22.39020         87.41353           Pratappur Golap Sundari High School         22.39020         87.45553           Shyamsundarpur Rajkumar High School         22.39020         87.45553           Shyamsundarpur Rajkumar High School         22.39060         87.45221 </td <td>Iswarpur Pry. School</td> <td>22.39000</td> <td>87.38355</td>	Iswarpur Pry. School	22.39000	87.38355
Maharajpur High School         22.37417         87.39323           Islampur GP Office         22.37359         87.38440           Konarpur Sitalananda High School         22.37089         87.37223           Chowka Netaji Bidyamandir         22.35400         87.38073           Gholsai GP Office         22.36352         87.3709           Raghunathpur High School         22.36305         87.36492           Jamira High School         22.36352         87.37135           Gholsai Flood Shelter         22.36352         87.37135           Gholsai Flood Shelter         22.36352         87.3716.4"           ElochakFlood Shelter         22.37392         87.41125           Ajabnagar - I GP Office         22.38236         87.41447           BangralPry. School         22.38324         87.40416           Joynagar High School         22.40208         87.41396           Ghatal Block HQ         22.40208         87.41353           Pratappur Golap Sundari High School         22.39020         87.4553           Shyamsundarpur Rajkumar High School         22.3900         87.4553           Shyamsundarpur Rajkumar High School         22.3900         87.4553           Shyamsundarpur Rajkumar High School         22.3900         87.4553	Chaklachipur High Madrasha	22.37449	87.38034
Islampur GP Office         22.37359         87.38440           Konarpur Sitalananda High School         22.37089         87.37223           Chowka Netaji Bidyamandir         22.35400         87.38073           Gholsai GP Office         22.36352         87.37309           Raghunathpur High School         22.36352         87.37309           Raghunathpur High School         22.36352         87.37135           Gholsai Flood Shelter         22.36'35.1''         87.37'16.4''           ElochakFlood Shelter         22.37392         87.41125           Ajabnagar - I GP Office         22.38236         87.41447           BangralPry. School         22.38344         87.40416           Joynagar High School         22.38346         87.41115           Rathipur Bardabanipith High School         22.40216         87.42053           Balaramgarh High Madrasa         22.39490         87.41353           Pratappur Golap Sundari High School         22.39020         87.41553           Shyamsundarpur Rajkumar High School         22.39020         87.47515           Ratneswarbati Netaji High School         22.3900         87.45533           Shyamsundarpur Rajkumar High School         22.3900         87.4553           Shyamsundarpur Rajkumar High School         22.39507	Dighaanandapur Flood Shelter	224021.6"	8738'25''
Konarpur Sitalananda High School22.3708987.37223Chowka Netaji Bidyamandir22.3540087.38073Gholsai GP Office22.3635287.37309Raghunathpur High School22.3630587.36492Jamira High School22.3533287.37135Gholsai Flood Shelter2236'35.1"87.37'16.4"ElochakFlood Shelter22.3823687.41125Ajabnagar - I GP Office22.3832487.40416Joynagar High School22.3834687.41115Rathipur Bardabanipith High School22.4021687.42053Balaramgarh High Madrasa22.3949087.41353Pratappur Golap Sundari High School22.3902087.47515Ratneswarbati Netaji High School22.390087.45533Shyamsundarpur Rajkumar High School22.390087.45144Sripur Pry. School22.3950787.45144Sripur Pry. School22.3830087.44362Manoharpur Pry. School22.3830087.46020Marks Mrityu Satabarsiki Vidyala22.3855287.45420	Maharajpur High School	22.37417	87.39323
Chowka Netaji Bidyamandir22.3540087.38073Gholsai GP Office22.3635287.37309Raghunathpur High School22.3630587.36492Jamira High School22.3533287.37135Gholsai Flood Shelter22.36'35.1''87.37'16.4''ElochakFlood Shelter22.3739287.41125Ajabnagar - I GP Office22.3823687.41447BangralPry. School22.3832487.40416Joynagar High School22.3834687.41115Rathipur Bardabanipith High School22.4021687.42053Balaramgarh High Madrasa22.3949087.41396Ghatal Block HQ22.4020887.41353Pratappur Golap Sundari High School22.3902087.47515Ratneswarbati Netaji High School22.3906087.46221Harisingpur Pry. School22.3857387.44362Manoharpur Pry. School22.3830087.46020Marks Mrityu Satabarsiki Vidyala22.3855287.45420	Islampur GP Office	22.37359	87.38440
Gholsai GP Office22.3635287.37309Raghunathpur High School22.3630587.36492Jamira High School22.3533287.37135Gholsai Flood Shelter22.353287.37135Gholsai Flood Shelter22.36'35.1"87.37'16.4"ElochakFlood Shelter22.3739287.41125Ajabnagar - I GP Office22.3823687.41447BangralPry. School22.3832487.40416Joynagar High School22.3834687.41115Rathipur Bardabanipith High School22.4021687.42053Balaramgarh High Madrasa22.3949087.41396Ghatal Block HQ22.4020887.41353Pratappur Golap Sundari High School22.3902087.47515Ratneswarbati Netaji High School22.3906087.46221Harisingpur Pry. School22.3957387.45144Sripur Pry. School22.3830087.46020Manoharpur Pry. School22.3830087.46020Marks Mrityu Satabarsiki Vidyala22.3855287.45420	Konarpur Sitalananda High School	22.37089	87.37223
Raghunathpur High School         22.36305         87.36492           Jamira High School         22.35332         87.37135           Gholsai Flood Shelter         2236'35.1''         87.37'16.4''           ElochakFlood Shelter         22.37392         87.41125           Ajabnagar - I GP Office         22.38236         87.41447           BangralPry. School         22.38324         87.40416           Joynagar High School         22.38346         87.41115           Rathipur Bardabanipith High School         22.39490         87.41396           Ghatal Block HQ         22.40208         87.41353           Pratappur Golap Sundari High School         22.39020         87.45553           Shyamsundarpur Rajkumar High School         22.39020         87.45553           Shyamsundarpur Rol         22.3900         87.45553           Shyamsundarpur Pry. School         22.39507         87.45144           Sripur Pry. School         22.38573         87.44362           Manoharpur Pry. School         22.38300         87.46020           Maris Mrityu Satabarsiki Vidyala         22.38552         87.45420	Chowka Netaji Bidyamandir	22.35400	87.38073
Jamira High School         22.35332         87.37135           Gholsai Flood Shelter         2236'35.1"         87.37'16.4"           ElochakFlood Shelter         22.37392         87.41125           Ajabnagar - I GP Office         22.38236         87.41447           BangralPry. School         22.38324         87.40416           Joynagar High School         22.38346         87.41115           Rathipur Bardabanipith High School         22.40216         87.42053           Balaramgarh High Madrasa         22.39490         87.41396           Ghatal Block HQ         22.40208         87.41353           Pratappur Golap Sundari High School         22.39020         87.45553           Shyamsundarpur Rajkumar High School         22.39000         87.45553           Shyamsundarpur Rolap School         22.3900         87.46221           Harisingpur Pry. School         22.39507         87.45154           Sripur Pry. School         22.38300         87.44362           Manoharpur Pry. School         22.38300         87.46020           Marks Mrityu Satabarsiki Vidyala         22.38552         87.45420	Gholsai GP Office	22.36352	87.37309
Gholsai Flood Shelter2236'35.1"87.37'16.4"ElochakFlood Shelter22.3739287.41125Ajabnagar - I GP Office22.3823687.41447BangralPry. School22.3832487.40416Joynagar High School22.3834687.41115Rathipur Bardabanipith High School22.4021687.42053Balaramgarh High Madrasa22.3949087.41396Ghatal Block HQ22.4020887.41353Pratappur Golap Sundari High School22.3902087.45553Shyamsundarpur Rajkumar High School22.3906087.46221Harisingpur Pry. School22.3950787.45144Sripur Pry. School22.3830087.46020Manoharpur Pry. School22.3830087.46020Marks Mrityu Satabarsiki Vidyala22.3855287.45420	Raghunathpur High School	22.36305	87.36492
ElochakFlood Shelter22.3739287.41125Ajabnagar - I GP Office22.3823687.41447BangralPry. School22.3832487.40416Joynagar High School22.3834687.41115Rathipur Bardabanipith High School22.4021687.42053Balaramgarh High Madrasa22.3949087.41396Ghatal Block HQ22.4020887.41353Pratappur Golap Sundari High School22.3902087.45553Shyamsundarpur Rajkumar High School22.3906087.46221Harisingpur Pry. School22.3950787.45144Sripur Pry. School22.3857387.44362Manoharpur Pry. School22.3855287.45420	Jamira High School	22.35332	87.37135
Ajabnagar - I GP Office22.3823687.41447BangralPry. School22.3832487.40416Joynagar High School22.3834687.41115Rathipur Bardabanipith High School22.4021687.42053Balaramgarh High Madrasa22.3949087.41396Ghatal Block HQ22.4020887.41353Pratappur Golap Sundari High School22.3902087.45553Shyamsundarpur Rajkumar High School22.3902087.47515Ratneswarbati Netaji High School22.3906087.46221Harisingpur Pry. School22.3950787.45144Sripur Pry. School22.3857387.44362Manoharpur Pry. School22.3855287.45420	Gholsai Flood Shelter	2236'35.1''	87.37'16.4''
BangralPry. School22.3832487.40416Joynagar High School22.3834687.41115Rathipur Bardabanipith High School22.4021687.42053Balaramgarh High Madrasa22.3949087.41396Ghatal Block HQ22.4020887.41353Pratappur Golap Sundari High School22.3902087.45553Shyamsundarpur Rajkumar High School22.3906087.46221Harisingpur Pry. School22.3950787.45144Sripur Pry. School22.3857387.44362Manoharpur Pry. School22.3855287.45420	ElochakFlood Shelter	22.37392	87.41125
Joynagar High School         22.38346         87.41115           Rathipur Bardabanipith High School         22.40216         87.42053           Balaramgarh High Madrasa         22.39490         87.41396           Ghatal Block HQ         22.40208         87.41353           Pratappur Golap Sundari High School         22.40152         87.45553           Shyamsundarpur Rajkumar High School         22.39020         87.47515           Ratneswarbati Netaji High School         22.39060         87.46221           Harisingpur Pry. School         22.38573         87.44362           Manoharpur Pry. School         22.38300         87.46020           Marks Mrityu Satabarsiki Vidyala         22.38552         87.45420	Ajabnagar - I GP Office	22.38236	87.41447
Rathipur Bardabanipith High School22.4021687.42053Balaramgarh High Madrasa22.3949087.41396Ghatal Block HQ22.4020887.41353Pratappur Golap Sundari High School22.4015287.45553Shyamsundarpur Rajkumar High School22.3902087.47515Ratneswarbati Netaji High School22.3906087.46221Harisingpur Pry. School22.3950787.45144Sripur Pry. School22.3857387.44362Manoharpur Pry. School22.3850087.46020Marks Mrityu Satabarsiki Vidyala22.3855287.45420	BangralPry. School	22.38324	87.40416
Balaramgarh High Madrasa22.3949087.41396Ghatal Block HQ22.4020887.41353Pratappur Golap Sundari High School22.4015287.45553Shyamsundarpur Rajkumar High School22.3902087.47515Ratneswarbati Netaji High School22.3906087.46221Harisingpur Pry. School22.3950787.45144Sripur Pry. School22.3857387.44362Manoharpur Pry. School22.3830087.46020Marks Mrityu Satabarsiki Vidyala22.3855287.45420	Joynagar High School	22.38346	87.41115
Ghatal Block HQ22.4020887.41353Pratappur Golap Sundari High School22.4015287.45553Shyamsundarpur Rajkumar High School22.3902087.47515Ratneswarbati Netaji High School22.3906087.46221Harisingpur Pry. School22.3950787.45144Sripur Pry. School22.3857387.44362Manoharpur Pry. School22.3850087.46020Marks Mrityu Satabarsiki Vidyala22.3855287.45420	Rathipur Bardabanipith High School	22.40216	87.42053
Pratappur Golap Sundari High School         22.40152         87.45553           Shyamsundarpur Rajkumar High School         22.39020         87.47515           Ratneswarbati Netaji High School         22.39060         87.46221           Harisingpur Pry. School         22.39507         87.45144           Sripur Pry. School         22.38573         87.44362           Manoharpur Pry. School         22.38300         87.46020           Marks Mrityu Satabarsiki Vidyala         22.38552         87.45420	Balaramgarh High Madrasa	22.39490	87.41396
Shyamsundarpur Rajkumar High School22.3902087.47515Ratneswarbati Netaji High School22.3906087.46221Harisingpur Pry. School22.3950787.45144Sripur Pry. School22.3857387.44362Manoharpur Pry. School22.3830087.46020Marks Mrityu Satabarsiki Vidyala22.3855287.45420	Ghatal Block HQ	22.40208	87.41353
Ratneswarbati Netaji High School         22.39060         87.46221           Harisingpur Pry. School         22.39507         87.45144           Sripur Pry. School         22.38573         87.44362           Manoharpur Pry. School         22.38300         87.46020           Marks Mrityu Satabarsiki Vidyala         22.38552         87.45420	Pratappur Golap Sundari High School	22.40152	87.45553
Harisingpur Pry. School22.3950787.45144Sripur Pry. School22.3857387.44362Manoharpur Pry. School22.3830087.46020Marks Mrityu Satabarsiki Vidyala22.3855287.45420	Shyamsundarpur Rajkumar High School	22.39020	87.47515
Sripur Pry. School         22.38573         87.44362           Manoharpur Pry. School         22.38300         87.46020           Marks Mrityu Satabarsiki Vidyala         22.38552         87.45420	Ratneswarbati Netaji High School	22.39060	87.46221
Manoharpur Pry. School         22.38300         87.46020           Marks Mrityu Satabarsiki Vidyala         22.38552         87.45420	Harisingpur Pry. School	22.39507	87.45144
Marks Mrityu Satabarsiki Vidyala 22.38552 87.45420	Sripur Pry. School	22.38573	87.44362
	Manoharpur Pry. School	22.38300	87.46020
Gopmahal         Pry.School         22.38280         87.46368		22.38552	87.45420
	Gopmahal Pry.School	22.38280	87.46368

## CHANDRAKONA – I BLOCK

Name of school used as rescue shelter	Latitude (N)	Longitude(E)
Khanpur Gangcha High School	22.66099	87.59213
Paikpara Pry. School	22.64916	87.58031
Pandua High School	22.67083	87.58319
Kuldaha Bord Pry. School	22.62412	87.58034
Monoharour Dakshin Pry. School	22.60962	87.58759
Gopalpur Pry. School	22.62955	87.60604
Jadavpur Pry. School	22.62798	87.58345
Gamaria Pry. School	22.61245	87.60697
Chandur Pry. School	22.61666	87.56378
Sitarampur Pry.School	22.61545	87.57840

## CHANDRAKONA-II BLOCK

- 1. Bhagabantapur Gyanadasundari High School
- 2. Mahespur Jr. High School at Maheshpur
- 3. Krishnapur Rahamania R. Hish School
- 4. Pa lascha bri Nigamananda High School
- 5. Ihakra Hish Secondarv School

Bhagabantapur – II GP Bhagabantapur – II GP Bhagabantapur – I GP Basanchora GP Bandipur – I GP

# DASPUR-I BLOCK

Name of school used as rescue shelter	Latitude(N)	Longitiude(E)
Narajole Raj College	22.566851	87.6032829
Supapursuri High School	22.603810	87.558720
Nayagram High School	22.593230	87.581370
Harirajpur Pry. School	22.564110	87.593610
Danikola Pry. School	22.589600	87.600250
Hazakundu SSK	22.595800	87.594120
Simana High school	22.602850	87.588680
Boluri Pry. School	22.606730	87.575120
Bachrakundu Pry. School	22.577200	87.640100
Singaghai Pry. School	22.561530	87.576360
Rajnagar Union High School	22.577350	87.669950
Ramgarh Pry. School	22.565640	87.658390
Rajnagar G.P. office	22.577056	87.670000
Hossenpur Pry. School	22.565640	87.658390
Gurli - Suratpur Pry. School	22.605650	87.676670
Nandanpur High School (H.S)	22.530390	87.720110
Rambati Pry. School	22.510000	87.721833
Tilanda Pry. School	22.526870	87.734590
Basantapur S.S.K	22.526870	87.734590
Sayedkarim Pry. School	22.518960	87.719480
Balitora Basanabala High School	22.530400	87.711600
Jotisab Pry. School	22.507800	87.696700
Paikanboalia Pry. School	22.499500	87.712600
Parbotipur High Schhol	22.509670	87.736520
Tiorberia High School	22.497920	87.745990
Gobindanagar Gandhi Satabarshiki Jr. High School	22.531778	87.737056
Chakboalia Pry. School	22.494020	87.729280
Soulan Sisu-Siskha Kendra(SSK)	22.551400	87.698240
Tatarpur Pry. School	22.551400	87.698240
Kadilpur Pry. School	22.556180	87.706070
Brahmanbasan High School	22.557780	87.695750
Har-Sarberia High School	22.539980	87.696710
Dhankhal D.K. Girls School	22.541730	87.663210
Nabin Maheshpur Krishnanagar K.B High School	22.521950	87.676530
Makarampur Jr. High School	22.541810	87.670250

## DASPUR-II BLOCK

1.	Khanjapur Union High School,	G.P. Khanjapur / Khanjapur
2.	Gopalpur Deshbandhu High School,	G.P. Khanjapur / Gopalpur
3.	Kalagaria Daswardar Balika Vidyalay,	G.P. Khanjapur / Kalagaria
4.	Kamalpur Flood Shelter,	GP Kamalpur / Kamalpur
5.	Keshabchak Deshgourab High School	GP Kamalpur / Keshbchak
6.	Jotekanuramgarh K.N. Paul High School	
7.	Dori Ayodhya K.C. Jr. High School	GP Ranichak / Dori Ayodhya
8.	Kumarchak Mahendra High School	GP Ranichak / Kumarchak
9.	Ranichak Deshpran High School	GP Ranichak / Ranichak
10.	Bhuta DAV High School	GP Sahachak / Bhuta
11.	Baruna Satsangha Jr. High School	GP Sahachak / Baruna
12.	Ghanashyambati Satsangha Madrasa	GP Sahachak / Ghanasyambati
13.	Chaipat Flood Shelter	GP Chaipat / Chaipat
14.	Chaipat High School	GP Chaipat / Chaipati
15.	Chaipat Girls' High School	GP Chaipat / Chaipat
16.	Kaijuri Vidyasagar High School	GP Benai / Kaijuri
17.	Arit Vivekananda Vidya Mandir	GP Benai / Arit
18.	Kheput High School	GP Kheput / Uttarbarh
19.	Kheput Girls' High School	GP Kheput / Uttarbarh
20.	Nischintapur Flood Shelter	GP Nischintapur / Nischintapur
21.	Panchgachia Gostobihari H.S.	GP Nischintapur / Panchgachia
22.	Chaksultan Flood Shelter	GP Goshathi / Chaksultan
23.	Sonakhali High School	GP Goshati / Sonakhali
24.	Sonakhali Girls' H.S.	GP Goshati / Sonakhali
25.	Jotebhagaban H.S.	GP Goshati / Jotebhagaban
26.	Palaspai Bhagabati Balika Vidyalay	GP Palaapai / Palapai
27.	Bhagabnchak Ptiram Siksha Niketan	GP Palaspai / Bhagabanpur
28.	Goura Sonamui KG H.S.& KBA G.HS	GP Goura / Sonamui
29.	Nabin Manua High School	GP Goura / Nabin Manua
30.	Rampur Manua KKIRR High School	GP Goura / Rampur
31.	Khukurdah ICMM High School	GP Khukurdaha / Khukurdaha
32.	Kashinathpur J.K. High School	GP Khukurdaha / Kashinathpur
33.	Lakshyakundu R.N. Routh H.S.	GP Khukurdaha / Lakshyakundu
34.	Joteghanashyam Nilmani H.S.	GP Joteghanashyam / Joteghanashyam
35.	Gomakata GR High School	GP Joteghanasyam / Gomakata
36.	Maguria Flood Shelter	GP Dudhkomra / Maguria
37.	Sreebora High School	GP Dudhkomra / Sreebora
38.	Dudhkomra High School	GP Dudhkomra / Dudhkomra
39.	Kultikri K. H.S.	GP Dudhkomra / Kultikri

**KHARAGPUR SUBDIVISION** 

## SABONG BLOCK

Name of school used as rescue shelter	(Lat. & Long.)
Nowgan Flood rescue centre	N 22° 09' 23.4" E 087° 35' 14.4"
Rautarabari Pry. School	N 22° 08' 7.14 " E 087° 54' 7.99"
Dasagram S.S. High school	N 22° 11' 5.69" E 087° 51' 6.43"

Bilkua High School	N 22° 09' 5.56" E 087° 53' 2.46"
Guadangri Pry. School	N 22° 09' 3.54" E 087° 51' 5.64"
Chaulkuri rescue centre	N 22° 07' 20.7" E 087° 36' 16.6"
Lokepith High School	N 22° 11' 8.53" E 087° 06' 37.68"
Naziveri High School	N 22° 10' 6.22" E 087° 06' 70.07 "
Bishnupur Union High School	N 22° 08' 21.1" E 087° 40' 13.3"
Bishnupur flood shelter	N 22º08'21.1" E 087º40'13.3"
Chaulkuri flood shelter	N 22°07'20.7" E 87°36'16.6"
Nowgan flood shelter	N 22º09'23.4" E 087º35'14.4"
Rautarabari Pry. School	N 22° 05' 13.7 " E 087° 32' 52.76"
Bilkua High School	N 22° 05'44.02" E 087° 31' 56.86"
Neziveri High School	N 22° 06' 22.39" E 087° 40' 12.25 "
Lokepith High School	N 22° 07' 6.71" E 087° 38' 15.65"
Bishnupur Union High School	N 22° 08' 21.1" E 087° 40' 13.3"
Dasagram S.S. High school	N 22° 06' 0.94" E 087° 30' 59.15"
Sabang Sajanikanta College	N 22° 13' 13.44" E 087° 33' 51.48"
Debhog G.P. office	N 22° 13' 18.4" E 087° 33 ' 48.2"
Nowgan G.P. office	N 22° 09 01.5' " E 087° 34 ' 32.0 "
Danrra G.P. office	N 22° 10' 12.3 " E 087° 32 ' 18.2 "
Dasagram G.P. office	N 22 ° 06' 54.3 " E 087° 30 ' 59.2 "
Sarta G.P. office	N 22° 07 ' 22.3 " E 087° 32 ' 18.1 "
Chaulkuri G.P. office	N 22 ° 07 ' 57.6 " E 087° 35 ' 56.8 "
Narayanbarh G.P. office	N 22° 09 ' 06.3 " E 087° 36 ' 58.9 "
Sabang G.P. office	N 22° 10 ' 48.3 " E 087° 35 ' 38.2 "
Balpai G.P. office	N 22° 13 ' 18.4 " E 087° 33 ' 48.2 "
Bhemua G.P. office	N 22° 17 ' 42.2 " E 087° 40 ' 53.2 "
Mohar G.P. office	N 22° 09 ' 51.7 " E 087° 41 ' 15.2 "
Bural G.P. office	N 22° 10 ' 19.2 " E 087° 38 ' 44.4 "
Bishnupur G.P. office	N 22° 08 ' 21.5 " E 087° 40 ' 12.8 "

# **DEBRA BLOCK**

Name of school used as rescue shelter	Latitude	Longitude
Harinarayanpur Flood Shelter Harinarayanpur	N 22.323180	E 87.373190
Amdanagar Pry. School, Amdanagar	N 22.530780	E 87.574930
Patna High School, Patna	N 22.543420	E 87.584380
Bhabanipur Pry. School, Bhabanipore	N 22.552710	E 87.596860
Akalpoush Pry. School, Kumarsanda	N 22.531900	E 87.605400
Bankakul Pry. School, Bankakul	N 22.530780	E 87.574930
Gopinathpur Pry. School	N 22°55'6.10"	E 87.602100
Kunarpur Sanda High School	N 22°55'6.10"	E 87.602100

# KHARAGPUR – I BLOCK

- 1. Flood Shelter at Amba under Kalaikunda
- 2. Dharendra High School.
- 3. Risha Hut at Risha.
- 4. Bidhan Chandra High School, Gokulpur.
- 5. Barkola Vivekananda High School.
- 6. Kenduapal Pry. School.
- 7. Jinsahar Vidyasagar Club at Jinsahar.
- 8. Matkatpur Pry. School.

9.

Charkaboni High School.

Name of school used as rescue shelter	Latitude & Longitude
Krishnanagarpry.school.	N-22,22,57 E-87,23,36
Janardanpur High School	N-22,23,50 E-87,25,21
Telipukur High School	N-22,23,56 E-87,28,56
Ayma Gopalpur M.S.K.	N-22,24,42 E-87,26,49
Pelageria Pry. School at Pelageria	N-22,23,44 E-87,27,21
Meudipupur High School at Meudipur	N-22,25,22 E-87,28,35
Mukshedpur High School at Mukshudpur	N-22,23,17 E-87,30,08
Routhmoni R.C. High School, Routhmoni	N-22,17,36 E87,27,41
Radhaballavchak High School	N-22,16,54 E-87,29,04
10KhutiaGokulpur High School at-Bar-Gokulpur	N-22,15,44 E-87,27,56
11. Madpur High School at Madpur	N-22,21,58 E-87,26,32
12. MadpurBalikaBidyalaya at- Madpur	N-22,22,4 E-87,26,17
13. BhandariaKalika High School At-Bhandaria	N-22,21,20 E-87,27,19
14. Barbanshi Higher Secondary School At -Barbanshi	N-22,21,8 E-87,28,16
15.Kanikha Satish Chandra High School at -Kanikha	N-22,22,44 E-87,28,28
16.Paparara High School, at-Paparara	N-22,20,33 E-87,26,49
17.Harina High School at Harina	N-22,23,17 E-87,30,05
18. Munibgarh Girls High School, Munibgarh	N-22,23,36 E-87,26,33
19.Khatranga High School at-Khatranga	N-22,20,16 E-87,24,10
20.Rajabala Balihati Upper Pry, Balihati	N-22,23,46 E87,22,24
21. Dubgohal High School at- Dubgohal	N-22,21,36 E-87,22,14
22.Mawa Iswar Chandra High School, at-Mawa	N-22,18,20 E-87,26,16
23. Chakmakrampur High School, Chakmakrampur	N-22,18,45 E-87,25,14
24.Sankoa G.C. High School,Sankoa	N-22,17,09 E-87,24,39
25. Tentulmuri High School, Tentulmuri	N-22,15,21 E-87,24,03
26.Changual K.P.Vidyayatan,Changual	N-22,18,37 E-87,22,35
27.Balarampur A.N.M.Vidyapith, Balarampur	N-22,18,16 E-87,20,11
28.Benapur High School at- Benapur	N-22,17,40 E-87,24,44
29. Changual Block Primary Health Centre At- Changual	N-22,18,19 E-87,22,15

# KHARAGPUR- II BLOCK

## **PINGLA BLOCK**

Name of school used as rescue	Latitude (N) & Longitude (E)		
shelter	D	М	S
Office of the BDO, Pingla	22	17	3.5
Office of the BDO, Philgia	87	35	8.3
Office of the DI & DO Dingle	22	17	3.5
Office of the BL&LRO, Pingla	87	35	8.3
Office of the ADSP Bingle	22	17	3.5
Office of the ADSR, Pingla	87	35	8.3
Office of the ADA, Pingla	22	17	3.5
	87	35	8.3
Office of the S L of School Bingle	22	17	3.5
Office of the S.I of School, Pingla	87	35	8.3
Office of the PLDO Dingle	22	17	6.26
Office of the BLDO,Pingla	87	35	9.88
Plack Paliat Cadavus Dingla	22	17	3.5
Block Relief Godown,Pingla	87	35	8.3

	Г	[	
Pingla Hospital	22	17	10.57
- •	87	34	58.01
Pingla police Station	22	16	40.47
	87	35	09.44
Pingla Post Office	22	16	40.77
	87	35	12.20
Pingla Rabindrasadan Auditorium	22	17	04.17
	87	35	08.51
UBI, Pingla	22	17	11.20
ODI, Filigia	87	35	06.06
SBI,Pingla	22	16	34.02
SDI,FIIIgia	87	35	08.45
	22	16	30.04
PNB, Jamna	87	32	54.72
Dinele There Mahawiduslave	22	16	0.44
Pingla Thana Mahav idyalaya	87	37	35.98
	22	18	13.13
Mundamari Bus stand	87	33	05.74
	22	16	38.50
Jamna Bus stand	87	32	52.29
	22	15	50.47
Maligram Bus stand	87	38	26.91
	22	18	48.52
Gobardhanpur D.C. Balika H.S.	87	39	33.76
	22	17	56.90
Saharda Kalipada H.S.	87	38	51.36
	22	19	41.77
Upalda High School	87	42	05.14
	22	17	48.15
Pindrui High School	87	40	40.72
	22	18	17.96
Abulla MSK	87	41	22.23
	22	16	22.25
Lakshmipari H.S.			
	87	40	0.40
Bagnabarh H.S.	22	15	28.00
	87	41	29.65
Barisha High School	22	14	49.34
	87	41	37.89
Jalchak N.N. Vidyayatan	22	14	27.48
. ,	87	40	15.20
Jalchak Balika Vidyalaya	22	7	32.48
1 1 -	87	41	56.83
Kusumda G.P.	22	18	22.29
	87	33	5.4
Jamna G.P.	22	16	44.47
	87	35	11.61
Dhaneswarpur G.P.	22	14	14.92
	87	32	38.86
Karkai C. D.	22	13	56.13
Karkai G.P.	87	35	12.87
	L <i>J,</i>		,

Maligram G.P.	22 87	15 38	50.47 26.91
Khirai G.P.	22	17	42.93
Killard.r.	87	37	2.1
Cabardhannur C.D.	22	18	48.52
Gobardhanpur G.P.	87	39	33.76
Pindrui G.P.	22	17	48.15
	87	40	40.72
Jalchak I	22	15	28.00
JAICHAKI	87	41	29.65
Jalchak-II	22	14	27.48
Jaichak-II	87	40	15.20

# DANTAN-I BLOCK

Name of school used as rescue shelter	Lat. & Long.
Mukundapur SSK	N-22º03'16.4" E-087º11'57.9"
Routarapur Pry. School,	N-22º02'28.0" E-087º12'31.2"
Rautarapur MSK	N-22 ⁰ 02'50.6" E-087 ⁰ 12'06.3"
Mul Rautarapur Pry. Schoolat	N-22 ⁰ 03'15.5" E-087 ⁰ 12'31.2"
Borah Purba Pry. School	N-22º03'25.4" E-087º12'43.0"
Antri High School	N-22º02'28.0" E-087012'31.2"
Borah High School	N-22 ⁰ 01'51.6" E-087 ⁰ 12'42.8"
Maheshpur Pry. School	N-22º00'55.9" E-087º13'25.2"
Rajnagar Pry. School	N-22 ⁰ 01'19.1" E-087 ⁰ 13'39.5"
Maljamuna High School	N-22 ⁰ 01'47.1.1" E-087 ⁰ 15'25.4.5"
Deuli Pry. School	N-22 ⁰ 01'17.4" E-087 ⁰ 14'23.0"
Charda Pry. School	N-22º00'45.0" E-087º16'07.5"
Uchudiha High School	N-22º00'35.2" E-087º15'18.0"
Uchudiha Pry. School	N-22º00'42.7" E-087º15'07.4"
Tararui High School	N-22º00'02.5" E-087º16'17.2"
Tararui Pry. School	N-21°59'45.9 E-087°16'19.3"
Kharakhai Pry. School	N-21°59'57.9" E-087°15'43.5"
Bakurpada Pry. School	N-21°59'30.2" E-087°15'09.6"
Nilpura Pry. School	N-22º00'08.8" E-087º13'21.7"
Kotepada High School	N-21°59'23.4" E-087°13'42.6"
Kotepada Pry. School	N-21 ⁰ 59'23.1" E-087 ⁰ 13'44.1"
Singda Pry. School	N-21°58'35.8" E-087°14'18.2"
Singda M.S.K.	N-21°58'35.8" E-087°14'18.2"
Pundra Pry. School	N-21°58'06.4" E-087°14'42.3"
In the house of Purna Bera	N-21057'45.9" E-087014'35.7"
Pulsandapur Pry. School	N-21°58'51.4" E-087°14'52.4"
Tararui G.P.Office	N-21°58'50.8" E-087°14'53.4"
Kusturia Part Basic Pry. School	N-21°58'08.2" E-087°15'56.5"
Kusturia Pry. School	N-21°58'57.5" E-087°15'46.3"
Soripur SSK, at Soripur,	N-21 ⁰ 57'46.4" E-087 ⁰ 15'50.7"
Angua Pry.School	N-21°53'46.6" E-087°16'23.0"
Angua High School	N-21°54'00.1" E-087°16'30.0"
Benapur Pry. School	N-21°53'33.8" E-087°17'15.7"
Tukarui Pry. School	N-21°52'59.0" E-087°17'09.6"
Gargaria Pry. School	N-21º52'12.2" E-087º15'54.7"

Bipatna Nursery	N-21 ⁰ 51'22.9" E-087 ⁰ 15'03.4"
Sonakonia Pry. School	N-21°52'00.3" E-087°15'16.3
Hasimpur Bus terminus	N-21°52'52.4" E-087°15'30.0"
Malpara Pry. School	N-21°53'27.6" E-087°15'04.5"
Palasia SSK	N-21053'56.5" E-087 ⁰ 14'37.8"
Lalitapur Pry. School	N-21°54'31.8" E-087°14'46.7"
Gholai High School	N-21°55'00.9" E-087°16'17.0"
BalabhadrapurPry. School	N-21 ⁰ 55'01.4 E-087 ⁰ 16'17.7"
Jamua High School(MSK)	N-21 ⁰ 54'57.6" E-087 ⁰ 17'27.5"
Jamua Pry. School,	N-21°54'38.5" E-087°17'30.9"
Krishna maitybarh Pry. School	N-21 ⁰ 57'38.2" E087 ⁰ 17'42.7"
Utar Roybarh Pry. School	N-21°56'52.2" E-087°17'15.7"
Dantan Binapani Girl's High School	N-21°56'40.0" E-087°16'41.8"
chatal Para Pry. School	N-21°57'005" E-087°16'49"
Durgapur Pry. School	N-21°55'29.0" E-087°17'39.3"
Choulia Pry. School, at Choulia	N-21°56'19.4" E-087°17'09.1"
Sukumar Sengupta Sishu uddan	N-21º55'45.7" E-087º16'13.6"
EktarpurTakinagar Pry. School	N-21°56'32.5" E-087°16'32.5"
Bhagbat Charan Pry. School	N-21°58'50.8" E-087°14'53.0"
Bhagbat Charan High School	N-21°56'55.3" E-087°16'35.7"
Dantan High School	N-21 ⁰ 57'01.5 E-087 ⁰ 16'37.2"
Sastanagar Pry. School	N-21°56'55.3" E-087°16'35.7"
Jhinukpalasia SSk	N-21 ⁰ 57'35.5" E-087 ⁰ 15'54.8"
Makmalpur SSk	N-21°57'28.7" E-087°15'14.1"
Manikadangar Pry. School	N-21 ⁰ 57'11.1" E-087 ⁰ 15'14.0"
Belmula Pry. School	N-21°57'15.7" E-087°14'21.4"
Naikulbaincha Pry.School	N-21°56'40.3" E-087°15'09.5"
Kunjabaghra SSk	N-21°56'40.2" E-087°15'09.5",

## DANTAN-II BLOCK

1	Sauri Bholanth High School	Saurikotbar
2	Jahalda High School	Porolda
3	Sabra Ramkrishna High School	Sabra
4	Baramohanpur High School	Hemchandra (Under Narayangarh Dev. Block)
5	Kedar Junior High School	Sabra
6	Garhharipur High School	Haripur
7	Turka High School	Turka
8	Jenkapur High School	Jenkapur
9	Keshrambha High School	Talda

## NARAYANGARH BLOCK

Name of school used as rescue shelter	Latitude	Longitude
NAYAPUKUR PRIMARY SCHOOL	22.19334	87.31828
DHANGHORI PRIMARY SCHOOL	22.22435	87.31387
BELTI PRIMARY SCHOOL	22.20154	87.34354
SHITLI PRIMARY SCHOOL	22.21685	87.33352
BINAI PRIMARY SCHOOL	22.18971	87.3432
ASNABANI PRIMARY SCHOOL	22.19585	87.36203
DAHARPUR PRIMARY SCHOOL	22.19508	87.38879
DAHARPUR SABARPALLY PRIMARY SCHOOL	22.19508	87.38879

22.20352 22.22387 22.207306 22.21468	87.36969 87.36414 87.380972
22.207306	
	87 380972
22 21 1 CO	
	87.39186
22.214806	87.391222
22.23472	87.38529
22.246194	87.380111
	87.39862
	87.40322
-	87.423306
	87.430556
	87.412806
	87.429083
	87.430972
	87.423778
22.22775	87.430722
22.22775	87.430722
22.230861	87.444
22.223528	87.434722
22.223528	87.434722
22.207361	87.457194
22.200361	87.458778
22.205667	87.474639
22.205667	87.474639
22.11194	87.28458
22.185778	87.469083
22.171222	87.490417
22.221583	87.494667
22.221583	87.494667
22.2081	87.48863
22.2216	87.49462
22.22665	87.49237
22.13303	87.30888
22.137472	87.435222
	87.4354
	87.4374
	87.44188
	87.43258
	87.46329
	87.46305
	87.48565
	87.46402
22.158	87.46352
22.15307	87.46188
22.156025	87.46255
22.1550241	87.46215
22.14919	87.47479
	87.49206
22.19356	87.4091
	22.23987         22.23314         22.224944         22.237278         22.208889         22.21011         22.210222         22.210222         22.22775         22.230861         22.230861         22.230861         22.230861         22.207361         22.205667         22.205667         22.11194         22.205667         22.11194         22.205667         22.11194         22.205667         22.11194         22.205667         22.11194         22.205667         22.11194         22.12583         22.21583         22.221583         22.1303         22.1303         22.13825         22.15846         22.16753         22.16753         22.16753         22.16753         22.16915         22.16307         22.15307         22.1550241         22.15338         22.15338         22.15338         22.1550241         22.15338

KANTAGERIA PRY. SCHOOL	22 19405	97 41 690
GOBINDAPUR PRY. SCHOOL	22.18405 22.184	87.41689
		87.4165
	22.1839	87.43055
KUBIRPUR PRY. SCHOOL	22.19638	87.45564
BANKATALA PRY. SCHOOL	22.18373	87.4311
TENTULIA BHUMJAN PRY. SCHOOL	22.18015	87.44043
BENADIHA PALGERIA PRY. SCHOOL	22.16538	87.41759
KATHALIYA PRY. SCHOOL	22.13155	87.4172
POLSITA PRY. SCHOOL	22.13985	87.41131
DAISANDA PRY. SCHOOL	22.14516	87.4289
KUCHLI PRY. SCHOOL	22.15406	87.41824
NARAYANGARH RAJ. PRY. SCHOOL (NORTH SOUTH )	22.14846	87.3964
NARAYANGARH R.R.C.L UCHHA SIKSHA NIKETAN	22.17366	87.38377
BAHURUPA PRY. SCHOOL	22.17067	87.37522
NARAYANGARH NABADWIP BALIKA VIDYAPITH	22.1677	87.38711
PADAMPUR PRY SCHOOL	22.16465	87.38515
NARAYANGARH P.W.D. DUCK BANGLOW	22.1517	87.38384
KASBA PRY. SCHOOL	22.15719	87.38928
DARIMARA PRY. SCHOOL	22.13908	87.37657
RAIPUR PRY. SCHOOL	22.1241	87.39858
RAIPUR JR. HIGH. SCHOOL	22.12656	87.37788
Aharmunda Pry. School	22.12914	87.33435
Bagrui Pry. School	22.12795	87.34837
Kashipur Pry. School	22.13632	87.34452
Naljhara Pry. School	22.13409	87.36776
Chaknanua Pry. School.	22.15487	87.35748
Metyal Janakalyan Niharbala Siksha Sadan	22.16532	87.34592
Metyal Pry. School	22.16434	87.345778
Metyal J.N.Siksha Sadan	22.16532	87.34592
Jamuna Pry. School	22.16114	87.33108
Parijatpur Pry. School	22.15382	87.31367
Markunda Pry. School	22.16989	87.29744
Markunda M.S.K.	22.16778	87.286733
Belda Pravati Balika Vidyapith	22.07471	87.34231
Saradamoyee Pry. School	22.07249	87.34472
Birendra Pry. School	22.07021	87.36121
Garhkrishnapur Pry. School	22.09565	87.33887
Bengda Pry. School	22.103694	87.339444
Binodpur Pry. School	22.07375	87.32034
Sarisha II Pry. School	22.09839	87.32079
SARISHA S.S.K.	22.096556	87.328083
Kamiachak Pry. School	22.10751	87.35126
KONTABONI S.S.K.	22.116528	87.341333
Patli Pry. School	22.110520	87.34295
Kukrageria SSK	22.10275	87.304167
Banshiarh Pry. School	22.11765	87.31129

Bantota Pry. School	22.12149	87.32177
Barbelia S.S.K.	22.12247	87.3178
Susinda Gouranga Pry. School(Uttar Parsha)	22.06236	87.33388
HARIBARH PRIMARY SCHOOL	22.06578	87.332
Chotomatkatpur Santa Bala S.S.K	22.06978	87.313
Belda College(New Building)	22.07519	87.3312
Deuli Sudhir Pry. School	22.07746	87.33042
Deuli Sudhir HIGH. School	22.07746	87.33042
Belda Gangadhar Academy	22.04208	87.20221
Belda Himangshu Sk. Pry. School	22.07423	87.31945
SABUJPALLY S.S.K.	22.07456	87.3245
Belda Binapani Pry. School	22.0754	87.34117
Belda Gangadhar Academy	22.06905	87.34144
Kutki Pry. School	22.0337	87.29791
EKTAL PRIMARY SCHOOL	22.016778	87.2915
Babalpur Pry. School	22.01625	87.28565
Nekurseni Primary School	22.01094	87.30743
EKTAL PRY. SCHOOL	22.0108	87.3165
Sunria Pry. School	22.01433	87.32641
Nahaparh Dogra Pry. School	22.01839	87.3355
Kashimpur Pry. School	22.01735	87.3134
Pancha Durga Ranisarai Nahaparh Pry. School	22.02226	87.32207
Khatnagar Pry. School	22.0226	87.31369
Behala PRY. SCHOOL	22.03993	87.31604
SALAJPUR S.S.K.	22.033806	87.32075
RASULPUR PRY. SCHOOL	22.055566	87.36758
KASBA ASANDA PRY. SCHOOL	22.065472	87.361556
HARIBARH PRY. SCHOOL	22.05923	87.36264
Arjuni Desbandhu Vidyapith	22.04543	87.35342
CHATLA PRY. SCHOOL	22.04343	87.352972
SUJANAGAR PRY. SCHOOL	22.041778	87.336
DHANYASHREE PRY. SCHOOL	22.02975	87.354306
	22.02726	87.36272
MURADPUR PRY. SCHOOL	22.028139	87.37775
Nima Pry. School	22.02122	87.34786
Ramnagar S.S.K.	22.0154	87.34448
KESHABCHAK PRY. SCHOOL	22.01491	87.36329
MANNYA PRY. SCHOOL	22.00744	87.35852
TRIKALPUR PRY. SCHOOL	21.99543	87.3722209
GANGUTIA PRY. SCHOOL	21.998694	87.378083
CHENGUTIA PRY. SCHOOL	21.99058	87.37731
KHAKURDA PRY. SCHOOL	22.00598	87.24375
Asti S.S.K	22.01059	87.24179
AMDIHA KSHUDIRAM PRY. SCHOOL	22.01258	87.23472
ASDA PRIMARY SCHOOL	22.01206	87.23246
KARANJI PRY. SCHOOL	22.01303	87.22542

KAJICHAK PRY. SCHOOL	22.02241	87.2228
BANSHICHAK PRY. SCHOOL	22.05251	87.37263
TUTRANGA PRY. SCHOOL	22.04798	87.3873
BANAMALIPUR PRY. SCHOOL	22.04461	87.40269
RAMA PRY. SCHOOL	22.04993	87.41555
Basutia pry. School	22.04876	87.403456
ISWABPUR PRY. SCHOOL	22.05842	87.39715
TARUA PRY. SCHOOL	22.0736	87.40723
Pachasbetla Pry. School	22.064578	87.412345
UTTAR MULKURIA PRY. SCHOOL	22.062678	87.4247
NAYABASAN PRY. SCHOOL	22.07611	87.37361
ASANDA SIKSHA NIKETAN	22.06796	87.36663
Poktapool Primary School	22.08447	87.42432
BAKHRABAD BHARATI VIDYAPITH	22.08565	87.42134
ADAMPUR PRIMARY SCHOOL	22.09684	87.39564
BAKHRABAD PRY. SCHOOL	22.09177	87.43625
KORKORA PRY. SCHOOL	22.10992	87.43177
HOSENPUR PRY. SCHOOL	22.10393	87.43908
AKANDA PRY. SCHOOL	22.0974	87.45367
Deulia Bapuji Siksha Sadan	22.0872	87.44368
HIYAT CHAK PRY. SCHOOL	22.0974	87.45367
BARDAI PRY. SCHOOL	22.08959	87.46501
DIGLAR S.S.K.	22.08754	87.45574
JAGATPUR PRY. SCHOOL	22.07928	87.47614
KHULIA PRY. SCHOOL	22.08183	87.4493
SASINDA JR. BASIC SCHOOL	22.07024	87.25045
Takrar Pry. School	22.10533	87.40536
RADHANAGAR ADARSHA PRIMARY SCHOOL.	22.0532	87.45763
SALJORA PRY. SCHOOL	22.07438	87.46377
SARSA PRY. SCHOOL	22.06743	87.45368
Birbarpur Pry. School	22.125456	87.47678
Chenga Pry. School	22.12657	87.48789
MANIKARA PRY. SCHOOL	22.13661	87.49829
SIYARA S.S.K.	22.13476	87.4767
SIARA PRY. SCHOOL	22.13085	87.50474
TAKLA PRY. SCHOOL	22.12753	87.4851
Gomua S.S.K	22.12654	87.4723
TAKLA PRY. SCHOOL	22.12753	87.4851
DURIA SIBANANDA PRY. SCHOOL	22.10645	87.48711
DURIA BATITAKI PRY. SCHOOL	22.10838	87.48054
DURIA DAKSHIM DARIDHAR SIBANANDA PRY. SCHOOL	22.09523	87.47568
PAHARPUR PRY. SCHOOL	22.05525	87.45891
DOLAIBARH PRY. SCHOOL	22.11120	87.4378
CHAKMUKUNDA BASANTI BIDYAPITH	22.12333	87.46766
KHURSHI PRY. SCHOOL	22.12488	87.46192
KHURSHI PRY. SCHOOL (EAST)	22.13501	87.46192
	22.13301	07.40132

PORAKELLA PRY. SCHOOL	22.12263	87.44258
Balichaturi Pry. School	22.12203	87.44238
GOPINATHPUR HIGH SCHOOL	22.12078	87.43507
Jonardanpur S.S.K.	22.12782	87.43522
Pachasbetya Pry. School	22.12043	87.42452
GAITA HIGH SCHOOL	22.12430	87.36909
Kotbar pry School	22.12145	87.3578
Budarui Pry school		
REDIPUR PRY. SCHOOL	22.11567	87.3487 87.3565
	22.11045	
REDIPUR PRY. SCHOOL		87.3692
DANGARPARA PRY. SCHOOL	22.10558	87.37515
Praharajpur Pry. School	22.10767	87.36623
DEULBARH PRY. SCHOOL	22.10842	87.36965
GONUA PRY. SCHOOL	22.08877	87.3749
SANGANUA S.S.K.	22.08865	87.3543
GONUA PRY. SCHOOL	22.08877	87.3749
ADAMPUR PRY. SCHOOL	22.09684	87.39564
Keshipur Pry. school	22.10778	87.39677
RAJPUR PRY. SCHOOL	22.10985	87.39311
PARULDA PRY. SCHOOL (UTTAR)	22.10812	87.41899
PARULDA PRY. SCHOOL (DAKSHIN)	22.10334	87.41604
Bhatpara Pry. School	22.11345	87.40564
Kushbasan High School	22.09161	87.39938
Lakshmanda SSK	22.07675	87.38933
MAHAMMADPUR PRY. SCHOOL	22.05928	87.47547
BAIRAMPUR PRY. SCHOOL	22.06032	87.46813
RAGHUNATHPUR PRY. SCHOOL	22.04097	87.48294
SASINDA SAGAR CHANDRA HIGH SCHOOL	22.04034	87.47784
SASINDA BOARD PRY. SCHOOL	22.03128	87.46598
GOHIRA PRY. SCHOOL	22.02062	87.27057
KASHIA S.S.K.	22.04378	87.45457
RADHANAGAR ADARSHA PRY. SCHOOL	22.0532	87.45763
RADHA NAGAR RENUA N.K.A. SIKSHASADAN	22.05498	87.44746
RAMSARISHA S.S.K.	22.05597	87.43675
PAIKHOLA PRY. SCHOOL	22.05692	87.43448
Laudungri Primary School	22.05894	87.42041
TARIAPUNJI PRY. SCHOOL	22.05283	87.42662
GANGURIA PRY. SCHOOL	22.01447	87.26268
GURDALA PRY. SCHOOL	22.01258	87.25436
SITANGSHU BALIKA VIDYAPITH	22.00589	87.25067
Baramohanpur Uttar ICDS	22.00578	87.24576

## **MOHANPUR BLOCK**

	<ol> <li>Sautia High School,</li> <li>Arnuya High School,</li> <li>Samsara Patpara High School,</li> <li>Akpura PL Sikshaniketan High School,</li> <li>Bangihatia MSK</li> <li>Siyalsai High School</li> <li>Mathuribar Antla MSK</li> <li>Shyambag Primary School</li> <li>Adalpur SSK</li> <li>Dhourjamua Primary School</li> <li>Adalpur SSK</li> <li>Dhourjamua Primary School</li> <li>Mohanpur High School</li> <li>Mohanpur Usha Sasi Balika Vidyalaya</li> <li>Community Hall (Bodhan)</li> <li>Rajnagar MSK</li> <li>Bagda SKUS</li> <li>Nilda High School</li> <li>Dhuipara High School</li> <li>Dhuipara High School</li> <li>Somain High School</li> <li>Banita High School</li> <li>Rajnagar MSK</li> <li>Bagda SKUS</li> <li>Nilda High School</li> <li>Dhuipara High School</li> <li>Borai High School</li> <li>Kumarda MSK</li> <li>Tanua High School</li> <li>Begunia High School</li> <li>Amarda MSK</li> <li>Begunia High School</li> <li>Amarda MSK</li> <li>Begunia Pry. School</li> </ol>	Sautia GP / Arnuya Sautia GP / Samsara Sautia GP / Akpura Sautia GP / Bangihatia Siyalsai GP / Siyalsai Siyalsai GP / Mathuribar Siyalsai GP / Mathuribar Siyalsai GP / Shyambag Siyalsai GP / Shyambag Siyalsai GP / Adalpur Siyalsai GP / Dhourjamua Mohanpur GP / Mohanpur Mohanpur GP / Mohanpur Mohanpur GP / Baita Do / Mohanpur Do / Mohanpur Do / Rajnagar Do / Rajnagar Nilda GP / Nilda Do / Gomunda Do / Dobaipara Do / Dobaipara Do / Borai Do / Kumarda Tanua GP / Tanua Do / begonia Do / Amarda Do / Amarda Do / Begunia Do / Begunia
28. Dantunia Pry. School Do / Dantunia	28. Dantunia Pry. School	Do / Dantunia

# **KESHIARY BLOCK**

Name of school used as rescue shelter	Lat / Long
Kulbon High School	22°5′52″ N 87°13′59″ E
Indra Pabnia Pry. School	22°7′55″ N 87°8′52″ E
Haripura Pry. School	22°5′9″ N 87°10′01″ E
Panasganj Pry. School	22°5′18″ N 87°10′37″ E
Jyoti Krishnapur M.S.K.	22°4′11″ N 87°10′58″ E
Sukharole Pry. School	22°4′31″ N 87°13′23″ E
Pirot Jr. High School	22°5′34″ N 87°12′26″ E
Anarh M.S.K.	22°6′40″ N 87°12′21″ E
Sukhdubi Pry. School	22°6′3″ N 87°12′21″ E
Keshiary High School	22°6′43″ N 87°14′20″ E
Phandarh High School	22°5′51″ N 87°18′17″ E
Kaliapara High School	22°4′17″ N 87°18′57″ E
Sundrarh High School	22°5′04″ N 87°10′0″ E
Gaganeswar High School	22°5′22″ N 87°15′20″ E
Parulia M.S.K.	22°4′27″ N 87°14′13″ E

#### JHARGRAM SUBDIVISION

#### JHARGRAM BLOCK

1.	Coveyster Llich Cohool	CD Dadhanagar
	Sevayatan High School,	GP Radhanagar
2.	Sevayatan Girls' School,	GP Radhanagar
3.	Dakshinsole Pry. School,	GP Radhanagar
4.	Community Hall, Badhora, Baida Pry. School,	GP Bandhgora
5.	Amjhuki Pry. School,	GP Bandhgora
6.	Ranchandrapur Pry. School,	GP Sapdhara
7.	Nedabahara GP Office,	GP Nedabahara
8.	Nedabahara Pry. School,	GP Nedabahara
9.	Salboni GP Office,	GP Salboni
10.	All Pry. School,	GP Salboni
11.	Joypur Pry. School,	GP Manikpara
12.	Muraboni MSK,	GP Manikpara
13.	Indardanga Pry. School,	GP Sardiha
14.	Garmohan Pry. School,	GP Sardiha
15.	Kismat Balijuri Pry. School,	GP Sardiha
16.	Khalsiuli High School,	GP Chubka
17.	Chowkichati Pry. School,	GP Dudhkundi
18.	Bardanga Jr. High School,	GP Dudhkundi
19.	Sagarbhanga Pry. School,	GP Dudhkundi
20.	Naharia Pry. School,	GP Lodhasuli.
21.	Aguiboni Pry. School,	GP Aguiboni
22.	Ektal High School,	GP Aguiboni
23.	Baitagobindapur Pry. School,	<b>GP</b> Patasimul
24.	Patasimul SC High School,	GP Patasimul
25.	Asti Pry. School,	GP Chandri.
26.	Salguria Pry. School,	GP Chandri
27.	Aushpal Pry. School,	GP Chandri
28.	Prantik Service Station,	GP Chandri
	-	

29. Tuna Carage,

1. Baita Srigopal Jr. High School, JL-901

4. Gohomindanga High School, JL-879

6. Chamtiarah Primary School, JL-803

School & Lalgarh Pry.School JL-790

7. Damujana Primary School, JL-811

5. Bamalsini Primary School, JL-808

2. Baita Primary School, JL-901

3. Barkola Jr. High School, JL-817

13. Dalarampur Primary School, JL-468

GP Chandri

- 14. Papatpur Primary School, JL-478
- 15. Nachipur High School, JL-571
- 16. Lalghata Primary School, JL-567
- 17. Khosaguri Primary School, JL-707
- 18. Tilaboni High School, JL-463
- 19. Muraboni High School,-723
- 20. Ranarani High School, JL-735
- 21. Fullerha Primary School, JL-909
- 22. Balarampur Primary School, 986
- 23. Dahijuri Mahatma Vidyapith,970
- 24. Belatikri Primary School, 762
- 10. Birkanath Pry. School, JL-771

8. Lalgarh R.K.Vidyapith, JL-790

9. Lalgarh Saradamoni Jr.High,

- 11. Kanthapahari Vidyapith, JL-591
- 12. Sijua Primary School, JL-572

48

**BINPUR-I BLOCK** 

## SANKRAIL BLOCK

Name of school used as rescue shelter	Lat (N)	Long (E)
Rohini CRD High School	22.16419	87.08794
Ragra RNM Acadamy	22.18182	87.0304
Andhari Pry. School	22.17795	87.0678
Chhatri Jr. High School	22.23453	87.08853
Chhorda High School	22.24608	87.2212
Gobindapur Pry. School	22.24449	87.16101
Laudaha V A S T High School	22.14054	87.12802
Kalrui Pry. School	22.12186	87.12503
Bhangagarh BPHC	22.19245	87.21212

# NAYAGRAM BLOCK

Name of rescue shelter with location and address	Lat. (N) & Long. (E)
Patina S C High scool	22°09'44", 87°00'14"
Rangamatia Pry. School	22°09'10", 87°01'21"
Pathardahara Pry. School	22°06'28", 87°01'12".
Kashia MSK	22°06'22", 86°58'51"
Bachhurkhoard SC Jr High School.	22°07'57", 87°04'01".
Barakhankhri AJKV Jr High School.	22°07'06", 87°05'39"
Kalmapukuria B.S.C.High School	22°08'21", 87°02'42".
Nimainagar MSK	22°03'43", 87°08'15"
Morchi Golapnath SC Jr High School	22°01'28", 87°03'29".
Khorika BMSC H.S. School	22°00'12", 87°08'32".
Nayagram Bani Vidhyapith(HS)	22°01'49", 87°10'15".
Tuphuria Pry. School	22°00'21", 87°11'15"
Khudmorai Gajendra SC High School.	21°58'43", 87°12'32".
Kumarpur Pry. School	21°59'38", 87°12'07".
Govindapur Pry. School	21°57'36", 87°08'43".
Banskuthi Jr High School	21°53'36", 87°03'47".
Baligeria SC High School	21°58'50", 87°06'07".
Nagripada SC Jr High School	21°54'50", 87°02'26".
Satpautia ICDS	21°56'32.49" 87°3' 59.76"

## **GOPIBALLAVPUR-I BLOCK**

- 1. Babudumro High School,
- 2. Noagaon Community Hall,
- 3. Bangsidharpur Pry. School,
- 4. Madansole High School,
- 5. Madansole Pry. School,
- 6. Janaghati Pry. School,
- 7. Manichberia Pry. School,
- 8. Athangi Pry. School,
- 9. Morko Pry. School,

Satma GP / Badudumro Satma GP / Noagon Satma GP / Bangsidharpur Amarda GP / Madansole Amarda GP / Madansole Amarda GP / Janaghati Amarda GP / Manichberia Amarda GP / Athangi Sasra GP / Morko

- 10. Sasra Pry. School, 11. Tikayatpur Pry. School, 12. Panchkahania High School, 13. Betkala Pry. School, 14. Shyamsundar Pry. School, 15. Sumitrapur Community Hall, 16. Ashui High School, 17. Kaima Pry. School, 18. Nayabasan J.K. Vidyapith 19. Sijua Pry. School, 20. Kapasia Pry. School, 21. Subarnarekha College, 22. Parulia Pry. School, 23. Topgeria Pry. School, 24. Tentulia Pry. School, 25. Gopalpur Pry. School 26. Bankra SS Vidyapith 27. Nimdiha Pry. School 28. Bhola Pry. School 29. B.A.B. MSK
- 30. Mahipal Pry. School

Sasra GP / Sasra Sasra GP / Tikayatpur Sasra GP / Panchkahania Sasra GP / Betkala Saria GP / Shyamsundar Saria GP / Sumitrapur Saria GP / Ashui Saria GP / Kaima Gopiballavpur GP / Nayabasan Gopiballavpur GP / Sijua Gopiballavpur GP / Kapasia Gopiballavpur GP / Subarnarekha Gopiballavpur GP / Parulia Alampur GP / Topgeria Alampur GP / Tentulia Alampur GP / Gopalpur Alampur GP / Bankra Alampur GP / Nimdiha Kendugari GP / Bhola Kendugari GP / B.A.B Kendugari GP / Mahipal

#### **GOPIBALLAVPUR-II BLOCK**

- 1. Chorchita High School,
- 2. Kolesole Pry. School,
- 3. Askola Pry. School,
- 4. Dhadangri High School,
- 5. Gohalura MSK
- 6. Sardiha Pry. School
- 7. Paikambi High School
- 8. Malincha High School & Pry. School
- 9. Gundurghora Pry. School
- 10. Rantua High School
- 11. Beliaberah High School
- 12. Balipal Pry. School
- 13. Ramchandrapur High School
- 14. Amdapal Pry. School
- 15. Panchrkuhi Pry. School
- 16. Petbindhi DKM High School
- 17. Dangria Pry. School
- 18. Baghuasole High School
- 19. Mahapal High School

Chorchita GP / Chorchita Chorchita GP / Kolesole. Nota GP / Asksola Nota GP / Asksola Tapsia GP / Gohalura Tapsia GP / Sardiha Tapsia GP / Paikambi Kuliana GP / Malincha Kuliana GP / Gundurghora Kuliana GP / Rantua Kuliana GP / Beliaberah Kharbandi GP / Balipal Kharbandi GP / Ramchandrapur Kharbandi GP / Amdapal Kharbandi GP / Panchrkuhi Petbindhi GP / Petbidhi Petbindhi GP / Dangria Petbindhi GP / Baghuasole Petbindhi GP / Mahapal

# MIDNAPORE SADAR SUBDIVISION

## MIDNAPORE SADAR BLOCK

1.	Mahatapnagar High School	Pathra GP
2.	Telya High School	Pathra GP
3.	Harishpur D.P. High School	Panchkhuri
4.	Panchkuri H.S. School	Panchkhuri

- 5. Chunadanga H.S. School
- 6. Banpura G.P. Office

Pathra GP Panchkhuri-II GP Panchkhuri-I GP Panchkhuri-II GP Banpura GP

# GARBETA-I BLOCK

Corresponding Rescue Centre (name of School etc.)	Co-ordinates of Rescue Center
Dhadika High School	N- 22° 53' 56.74" E- 87° 21' 52.76"
Nohari High School	N- 22 ° 52' 52.76" E- 87 °18.24' 24.68"

#### **GARBETA-II BLOCK**

Corresponding Rescue Centre (name of School etc.)	Co-ordinates of Rescue Center
Goaltore High School	N- 22° 42' 33.4'' E- 087° 10' 14.9''
Amlasuli I.N. High School	N- 22 ° 50' 59.6'' E- 087 ° 10' 51.1''
Deriapur Pry. School	N- 22° 50' 45.8" E- 087° 12' 17.8"
Gopalnagar Pry. School	N- 22° 50' 44.5" E- 087° 15' 48.9"
Suniyakone Pry. School	N- 22° 50' 29.3'' E- 087° 16' 02.7''
Hoomgarh Girl's high School	N- 22° 49' 42.2' E- 087° 14' 57.1''
Lalbahadur Sastri High School.	N- 220 51' 26.4" E- 0870 13' 13.4"
Dhobasole M.S.K.	N- 220 54' 07.2" E- 0870 13' 37.8"

## **GARBETA-III BLOCK**

Corresponding Rescue Centre (name of School etc.)	Co-ordinates of Rescue Center
Nayabasat PM Siksha Niketan	N- 22.7130 E- 87.3007
Manikbandh High School	N- 22.6975 E- 87.4289
Uriasai Pry. School	N- 22.6890 E- 87.4114

# **KESHPUR BLOCK**

Corresponding Rescue center (Name of school)	Latitude, Longitude and Straight distance from H.Q. of rescue center.
Golar pry. School	N-22°36'896" E-87°30'857"
Mugbasan Pry. School	N-22° 35'623" E-87° 28'780"
Mundalika High. School	N-22° 35'863" E-87° 29'476"
Jagannathpur Pry. School	N-22° 35'021" E-87° 27'584
Gobindapur Pry. School	N-22 °34'751" E-87 °25'688"
Kotai Pry. School	N-22° 35'332" E-87° 22'683"
Amrakuchi Pry.School	N-22° 29'259" E-87° 24'975"
Lauria Pry. School	N-22° 33'490" E-87° 26'392"
Keshpur H.School, Sorai Pry School	N-22° 33'451" E-87° 27'671"
Kalagram High School	N-22° 35'168" E-87° 32'340"

Basanchak Pry.	N-22° 33'846" E-87° 32'340"
Kanchantala High School	N-22° 31'872 E-87° 34'019
Dhalhara High School, Parulia Pry. School	N-22° 30'702 E-87° 27'407
Khasbarh High School	N-22° 27′939 E-87° 27′736
Biswanathpur Pry.School,	N-22° 28'707 E-87° 31'589

# 6.5 LIST OF PLACES SUITABLE FOR LANDING OF HELICOPTER

SI. No.	Name of sub- division	Name of Block	No. Name of the Site	Latitude & Longitude of the
	aivision			place
1.			Elahiganj Maidan	N-22 ⁰ 26'03.0" E-87 ⁰ 21'55.5"
2.		Medinipur Sadar	Enayetpur Football Ground	N-22 ⁰ 25' 58.7" E-87 ⁰ 12' 6.5"
3.			Midnapore College Collegiate Ground	N-22 ⁰ 25' 21.9" E-87 ⁰ 19'33
4.			ARTI Ground	N- 22 ⁰ 35' 53.3" E- 87 ⁰ 19' 10.2"
5.			Pirakata High School Ground	N- 22 ⁰ 33' 50.9" E- 87 ⁰ 10' 43.4"
6.	Medinipur Sadar	Salboni	Bhimpur High School	N- 22 ⁰ 36' 19.9" E- 87 ⁰ 06' 38.7"
7.	linipur		Debogram High School Play Ground	N- 22 [°] 40' 33.3" E- 87 [°] 10.36' 36.0"
8.	Med	Garhbeta-I	Anchal Singh Stadium Ground	N- 22 ⁰ 51' 14.8" E-87 ⁰ 20' 49.3"
9.			Talbandi School Football Ground	N- 22 ⁰ 51' 28.0'' E- 087 ⁰ 13' 36.7''
10.		Garhbeta-II	Metaldoba Football Ground	N- 22 ⁰ 49' 09.0'' E- 087 ⁰ 14' 21.3''
11.			Sorai Ground, Keshpur, Paschim Medinipur	N-22 ⁰ 34'14.6 " E-87 ⁰ 28'27.2"
12.		Keshpur	Sukuamar Sengupta Mahavidyalay Ground	N-22 ⁰ 33'01.7 " E-87 ⁰ 27'14.8"
13.			Reshmi Metaliks Vehicle Parking Ground	N-22 ⁰ 22' 41" E- 87 ⁰ 16'45.9"
14.			Football Ground behind RAMCO	N-22 ⁰ 19' 19.3" E-87 ⁰ 14'47.3"
15.		Kharagpur-I	Co., Kalaikunda-1 No. Gate Inda Anandapalli (Near Inda	N-22 ⁰ 21' 35.2"
16.	Spur		College) Mirpur Adibasi Sporting Club	E-87º 20' 06.2" N-22º 19' 14.3"
	Kharagp		Ground, Hijli, Kharagpur	E-87 ⁰ 19' 33.5"
17.	Khē	Kharagpur-II	Bar Basantapur, Opposite Telipukur Hat, Basantapur	N-22 ⁰ 23' 50.32" E-87 ⁰ 29'11.90"
18.			Play Ground of Barida High School	22°12′15″ N 87°11′55″ E
19.		Keshiary	Play Ground of Khajra High School	22°7′38.9″ N 87°13′49.7″ E
20.			Play Ground of Santrapur High	22°8′43″ N

Dantan-II Pingla Sabong Narayangarh	Sabra Uttar Dhaneswarpur Goru Hat ground at Dhaneswarpur Boalia Batitaki Basantapur HS Ground Boalia Play Ground Bakhrabad (Uttar Korkora) Belda Stadium, Belda Gajasimul Ground ( Mouza-Bara	E-087 °23'58.4" N-22 ° 00'36.0" E-087 °25'17.8" N-22° 22' 37.8" E-87° 54'43.56" N-22° 13' 26.2" E-87° 31'48.3" N-22° 13' 34.8" E-87° 32' 50.8" N-22° 06'51.9" E-87° 22'24.7" N-22° 02' 47.6" E-87° 20' 39.6"
Pingla Sabong	Sabra Uttar Dhaneswarpur Goru Hat ground at Dhaneswarpur Boalia Batitaki Basantapur HS Ground Boalia Play Ground	N-22 ° 00'36.0" E-087 °25'17.8" N-22° 22' 37.8" E-87° 54'43.56" N-22° 13' 26.2" E-87° 31'48.3" N-22° 13' 34.8" E-87° 32' 50.8" N-22° 06'51.9"
Pingla	Sabra Uttar Dhaneswarpur Goru Hat ground at Dhaneswarpur Boalia Batitaki Basantapur HS Ground	N-22         0         0'36.0"           E-087         °25'17.8"           N-22°         22'37.8"           E-87°         54'43.56"           N-22°         13'26.2"           E-87°         31'48.3"           N-22°         13'34.8"
Pingla	Sabra Uttar Dhaneswarpur Goru Hat ground at Dhaneswarpur Boalia Batitaki	N-22 ⁰ 00'36.0" E-087 ⁰ 25'17.8" N-22 ⁰ 22' 37.8" E-87 ⁰ 54'43.56" N-22 ⁰ 13' 26.2"
	Sabra Uttar Dhaneswarpur Goru Hat ground at Dhaneswarpur	N-22 ⁰ 00'36.0" E-087 ⁰ 25'17.8" N-22 ⁰ 22' 37.8"
Dantan-II	Sabra Uttar Dhaneswarpur Goru Hat	N-22 ⁰ 00'36.0"
Dantan-II	Sabra	
		E-87 ⁰ 25'48.68" N-21 ⁰ 58'45.6"
	Purunda Play Ground	E 87.564078 N-21 ⁰ 56'53.64"
	Marahtola Satyaswar Institution	N 22.453483
	Lowada High School Ground	N 22.566842 E 87.546558
		E 87.630967
		E 87.577324 N 22.475517
		N 22.412657
Debra		E 87.550678
	Bhaiabari Institution Ground	E 87.596860 N 22.358256
	`Bhabanipore High School Ground	N 22.552810
	Boulasini High School Ground	N 22.538701 E 87.556960
	School	E 87.632050
	Golgram R B B M Higher secondary	E 87.627827 N 22.469830
	Trilochanpur K.K.High School	N 22.506305
	Play Ground of Phandarh High School	22°05′49.8″ N 87°18′18.1″ E
	School	87°13′52.37″ E
		87°13′09.9″ E 22°7′37.91″ N
	Play Ground of Nachhipur High	22°05′28.5″ N 87°12′00 0″ F
	School	87°10′43.1″ E
		22°06′40.8″ N
		22°9′29.2″ N 87°11′36.6″ E
		Play Ground of Nachhipur High School         Play Ground of Bimaleswar Primary School         Play Ground of Phandarh High School         Trilochanpur K.K.High School         Golgram R.B.B.M Higher secondary School         Boulasini High School Ground         `Bhabanipore High School Ground         Debra         Bhajahari Institution Ground         Debra Harimati Saraswat Vidyamandir         Golgram Flood Shelter         Lowada High School Ground         Marahtola Satyaswar Institution         Purunda Play Ground

				E-86°58'15.5"
			Kharika Netaji Sadharan Pathagar	N-22 ⁰ 00' 29.3"
46.		Nayagram	& Club Ground	E-87 ⁰ 08' 35.6"
			Chhatinasole Tarun Sangha	N-22 ⁰ 11' 29.9"
47.		Gopiballavpur-I	Football Ground	E-86 ⁰ 55'25.6"
48.		Binpur-II	Muransole Kurumutu Club Ground	N-22 ⁰ 37' 58.97" E-86 ⁰ 45' 56.60"
49.			Belpahari S.C. High School Ground	N-22 ⁰ 38' 6.72" E-86 ⁰ 45' 50.56"
50.		Sankrail	Hatibandhi Play Ground	N-22 ⁰ 9' 36.33" E-87 ⁰ 5' 6.32"
51.			Sabuj Sangha Ground	N- 22 ⁰ 36' 11.2" E- 87 ⁰ 43' 18.4"
52.		Dannun l	Kalora school ground	22°32'42.1"N 87°43'41.3"E
53.		Daspur-I	Talibhata football ground	22°33'56.4"N 87°43'32.0"E
54.			Nimtala football ground	22°38'09.5"N 87°42'31.6"E
55.			Sonakhali BPHC attached Ground	N-22 ⁰ 32' 52.6" E-87 ⁰ 46'3.3"
56.		Daspur-II	Chaipat High School Ground	N-22 ⁰ 34' 8.03" E-87 ⁰ 48' 20.8"
57.	Ghatal		Aurobinda Stadium	N-22 ⁰ 39'22.5" E-87 ⁰ 44' 8.9"
58.	0	Ghatal	Kushpata Belpukur Ground, Near Krishna Mandir	N-22 ⁰ 39' 0" E-87 ⁰ 44' 19.3"
59.			Krishnapur R.H. School Ground at Krishnapur	N-22 [°] 49' 29" E- 87 [°] 32' 3"
60.			Bhagabantapur J.S. High School Ground at Bhagabantapur	N- 22 ⁰ 48' 3" E- 87 ⁰ 30' 7"
			Basanchora Primary Health Centre	N- 22 ⁰ 46' 44"
61.		Chandrakona-II	Ground at Chhatraganja	E- 87º 31' 18"
62.			Chandrakona Jirat High School Ground at Chandrakona	N- 22 [°] 44' 3" E- 87 [°] 31' 10.4"
63.			Jhakra H.S. School Ground at Jhakra	N- 22 ⁰ 41' 20" E- 87 ⁰ 33' 29"

## 6.6 LIST OF PLACES SUITABLE FOR AIR DROPPING OF RELIEF MATERIALS

		Gajasimul Ground ( Mouza-Bara Banpur, Jl No- 677, Plot No-		
		65,67,68) (N-22º20'41.05" E-87º03'45.18")		
Jhargram	2.	Jhargram Rajabari Ground (N-22°25'46.52" E-86°59'54.82")		
	3.	Pukuria Rajpara Football Ground (N-22°25'12.5" E-86°58'15.5")		
	4.	Jhargram Jamda Circus Maidan (N-22°28'3.16" E-86°59'29.55")		
	1.	Satma Gram Panchayat, JL-10		
	2.	Hatibari Gram Panchayat, JL-01		
Gopiballavpur-I	3.	Karbonia Gram Panchayat, JL-73		
	4.	Asanboni Gram Panchayat, JL-65		
	5.	Gopiballavpur Gram Panchayat, JL-208		

	1 Congobondh (Dathhindhi C.D.) II 994
	1. Gangabandh (Pathbindhi G.P.), JL-884
Gopiballavpur-II	2. Baldi (Nota G.P.) , JL-93
	3. Rentua (Kuliana G.P.) , JL-202
	4. Ghoraidanga, JL-280
	1. Rohini, JL -252
	2. Dahi, JL-104
	3. Bishnupur, JL-263
Sankrail	4. Salboni, JL-98
	5. Laudaha, JL-279
	6. Rogra, JL-59
	7. Kukrakhupi, JL-48
	8. Amaldari, JL-244
	1. Kharikamathani Football ground, JL-148
Nayagram	2. Kalmapukuria High School ground, JL-75
	3. Jamirpal Hospital ground, JL-235
	4. Patina Jr. High School ground, JL-07
	1. Lalgarh High School ground, JL-790
	2. Gohemidanga High School ground, JL-879
	3. Dharampur School ground, JL-867
	4. Nachinpur High School, JL-571
Binpur-I	5. Belatikri Jamda Road, 762
	6. Rana Rani High School, JL-735
	7. Kantapahari Football ground, JL-591
	8. Binpur Hospital Ground, JL-426
	9. Andhari R.B. High School, JL-945
	1. Pallishree Rice Mill at Lutunia, JL-123
	2. Place of Bus stand at Dehati, JL-319
	3. Football ground of Sabong S.M.High School, JL-293
Sabong	4. Football ground of Dasagram HighSchool, JL-318
50001B	5. Football ground of Julkapaur near Block S. Farm, JL-178
	6. Football ground of Chandkuri High School, JL-169
	7. Football ground of Chaulkuri Jr. High School, JL-362
	8. Football ground of Tilantapara High School, JL-248
	1. Chakmukunda Basanti Vidyapith
	2. Playground of Uttar Parulia Primary School
Narayangarh	3. Playground of Gama Primary School
	4. Ground of Gouranga Rice Mill at Belda
	5. Ground of Narayangarh Lakshmi Narayan Rice Mill
Dingle	1. Jalchak N.N. Vidyatan High School Ground
Pingla	2. Mundamari U.N. Vidyapith School Ground
Dantan-II	1. Satunia Ground, Sabra (N21 ⁰⁵ 58'45.6";E087 ⁰ 23'58.4")
Dantan-II	2. Ground of Dhaneswarpur Haat (N22 ⁰ 00'36.0";E087 ⁰ 25'17.8")
	1. Trilochanpur K.K. High School
	2. Golegram R.B.B.M. H.S. School
	3. Beulasini High School
	4. Bhabanipur High School
Debra	5. Bhajahari Insitiution
	6. Debra Herimati Saraswati Bidyamandir
	7. Flood Shelter Golegram
	8. Lowada High School
	9. Marhtala Satyeswar Institution
<b>1/h 1</b>	1. Janardanpur High School Ground.
Kharagpur –II	2. Sankoti Rice Mill.
L	

	3. B.D.O. Office compound
	1. Jalchak High School ground, JL-236
	<ol> <li>Pingla College ground , JL-83</li> </ol>
	3. RagpurHat at Gobardhanpur
	4. Pindrui High School ground, JL-209
Pingla	5. Gobardhanpur High School, JL-204
Filigia	6. Pingla Football ground
	7. Barisha Bridge, JL-233
	-
	<ol> <li>Saracha High School, JL-201</li> <li>Lakshmipur Bazar, JL-227</li> </ol>
Mohanpur	<ol> <li>Mohanpur Solapatta Road near Gomunda</li> <li>Dhuipara High School Play Ground.</li> </ol>
	1. Hati Halka, JL-210
	2. Mahatabnagar, JL-250
	3. Bajpara, JL-276
	4. Tala Palsia, JL-278
Midnapore Sadar	5. Pathra, JL-248
-	6. Raghunathpur, JL-271
	7. Ayma Danga, JL-218
	8. Harishpur, JL-206
	9. Birsingpur, JL-215
	10. Dherua, JL-28
	1. Sandhipur S.S. High School, JL-894
	2. Sanmura V.S.S. High School, JL-808
	3. Mohanpur Primary School
	4. Dhadika Jr. High School, JL-559
	5. Banerjee Danga High School
Garbeta-I	6. R.K.Mission Jr. High School
	7. Nohari High School, JL-503
	8. Monglapota High School, JL-637
	9. Fulmanipur Moulara Sarat Chandra Jr. School
	10. Garbeta High School, JL-570
	11. Moyta Jr. High School, JL-395
Garbeta-II	1. Hoomgarh Chandabila High School ground, JL-279
Gai vetd-ll	2. Lal Bahadur Shastri Jr. H.S.School ground, JL-247
	1. Golar Pry. School
	2. Mugbasan High School
	3. Bajuara Pry. School
	4. Mundalika Pry. School
	5. Gobindapur Pry. School
	6. Jagannathpur Pry. School
	7. Kotai Pry. School
	8. Amrakuchi Pry. School
Kasha a	9. Panchami Pry. School
Keshpur	10. Nagda Pry. School
	11. Louria Pry. School
	12. Keshpur High School
	13. Sorai Pry. School
	14. Kalagram High School
	15. Chhutergeria High School
	16. Kanchantala High School
	17. Mogra Pry. School
	18. Sarishakhola GP Office

	19. Ghoshpur High School
	20. Dhalhara High School
	21. Parulia Pry. School
	22. Khasbarh High School
	23. Jhentla High School
	24. Biswanathpur Pry. School
	25. Pakuria Pry. School
	26. Ghoshdiha High School
	1. Dewanchak Primary School
Ghatal	2. Irpala High School
Glata	3. Jalsara High School
	4. Sri Aurobinda Stadium at Ghatal
	1. Talibhata Football ground
	2. Kalara Football ground
	3. Rajnagar High School
Daspur-l	4. Daspur Football ground
	5. Narajole High School
	6. Nimtala Football ground
	7. Nandanpur High School
	1. Khukurdaha High School ground, JL-150
	2. Gopiganj Irrigation Bungalow, JL-219
Desmur II	3. Chaipat High School(Roof), JL-216
Daspur-II	4. Sonakhali High School Roof, JL-172
	5. Jyoteghanashyam High School, JL-240
	6. Sreebara High School, JL-247
Chandrakona-I	1. Chandpur High School
Chandrakona-I	2. Municipal Ground at Khirpai
Chandrakana "	3. Basanchhara S.H.C. Ground
Chandrakona-II	4. Chandrakona Jirat High School ground

# 6.7 PREVENTIVE AND PREPARATORY MEASURES OF IRRIGATION & WATERWAYS DIRECTORATE WEST MIDNAPORE DIVISION

# A) The following River Gauge & Rain Gauge Station has been maintained by this Division

SI. No.	Stations	River	P.D.L.(M) M.G.T.S.	D.L.(M) M.G.T.S.	E.D.L.(M) M.G.T.S.	HFL (M)	Remarks
1	Midnapore		11.0.1.5.	11.0.1.5.	11.0.1.5.	(111)	Rain Gauge
2	Mohanpur	Kangsaboti/ Cossye	25.45	25.75	26.36		River Gauge
3	Saldahari	Old Cossye	15.39	16	16.61		Do
	Gopiballavpur,						Rain Gauge
4	Asui	Subarnarekha	45.00	45.50	46.50		& River
	Dharampur						Gauge
5	Gadhhat	Silabati	8.38	8.99	9.60	11.12	Rain Gauge & River Gauge
6	Banka	Silabati	14.47	15.08	15.69	16.34	River Gauge
7	Bandar	Rupnarayan	6.24	6.85	7.46	9.47	Do
8	Ranichak	Rupnarayan	4.72	5.33	5.94	9.14	Do
9	Gopigang	Rupnarayan	4.42	5.03	5.65	8.41	Do
10	Old Cossye	Kalmijole	8.68	9.29	9.90	11.12	Do

## B) Reporting of River Gauges & Rain Gauges at different Authorities.

Rain gauge stations are maintaining under this Division at i) Midnapore. (ii) Gopiballavpur, (iii) Gadhhat. Daily river gauge reports are to be collected from C.W.C. in connection with Kangsaboti Project. River & Rain gauge data will be prepared as per approved format and weekly format as per G.F.C.C. Proforma and sent to the following authorities :-

i) District Magistrate, Paschim Medinipur.

ii) Chief Engineer's flood cell.

# C) Weekly flood inspection report :

Weekly flood report is to be submitted by the concerned Sub-Divisional Officer as usual following last year's procedure.

## D) As reported by the Sub- Divisional Officers & Sub Assistant Engineers (regarding stock):-

1) The stock position of empty cement poly bags at different stations are as follows:-

Sl.No	Name of Sub-Division	Name of Section	No. of empty poly bag	No. of nylon crates
1	a) Lacchmapore Irrigation Subdiv	ision:-		
	i) Lacchmapore Section	2000	Nil	
	ii) Khanamohan Section		66000	Nil
	iii) Anicut (Hd. Qtr.) Sectio	on	24400	1848
	iv) Balichak Section		5000	Nil
	v) Anicut Section	v) Anicut Section		
	vi) Simlageria Section	240	Nil	
	Total	0	1848	
2	b) Jhargram (I) Sub Division			
	i) Jhargram (Hd. Qtr. ) Sect	ion	5000	Nil
	ii) Gopiballavpur (I) Sectio	on	10600	Nil
	Total		15600	Nil
3	C) Ghatal (I) Sub-Division			
	i)Dushaspur-I		5460	Nil
	ii)Dushaspur-II		15895	Nil
	iii)Ghatal		3340	Nil
	iv)Ajuria		14417	Nil
	Total		39112	Nil

## E) Hiring of boats & operating, regulating gates and fall boards

- i. Quotation for hiring of boat will be invited and sent to the Division Office within 15TH. June-2016. Work order may be issued as and when situation arises(1 No. boat will be hired at Khanamohan).
- ii. Quotation for operating regulator gates & guarding and operation of fall boards will be invited and send to the Division Office within 15th June-2016. Work order may be issued as and when situation arises.

## F) Sealing of sluices, unauthorised pipes

Work order for sealing of sluices and unauthorised pipes will be given by the concerned authority within 15.06.2016, (6 Nos. sluice required to be sealed in TE2H2 embankmenmt).

## G) Flood fighting works

Flood fighting works will be undertaken as and when necessary under prior intimation to The District Magistrate and obtaining permission from higher official of I&W Dte.

In the event of any breach, report will be at once transmitted to Sabhadhipati & Karmadakshya, Paschim Medinipur Zilla Parishad, Block Development Officer of concerned Block & Sub Divisional Officer of concerned Sub Division & Higher officer of I&W Dte.Repair of breach can only be taken with prior permission of Government with written requisition fromThe District Magistrate and Sabhadhipati to take up such work.

## H) Flood embankments:-

## LATEST POSITION OF EMBANKMENTS

The restoration works on the embankments of river Cossye which were severely damaged on flood-2013 has been mostly completed. Some further works are to be taken up & completed before onset of monsoon to bring the whole matter at affordable stage if necessary funds are available.

At Ghatal (I) Sub-Division breached portion of MC & DC embankment has been repaired.Further FPM work will be taken up soon.

I) Name of Embankments under West Midnapore Division:-

## a) Lachmapore Irrigation Sub-Division:-

Sl.No.	Name of River	Name of Embankment	Chain age From To	Length	FromTo
1	Cossye (L/B)	Kalichandi flood Embankment (Ist phase)	Embankment 7.10Km.		Srirampur to Amodpurpal
2	Cossye (L/B)	Kalichandi flood Embankment (2nd phase)	0.00m. To 17.00km.	17.00km.	Patra Bridge to Kalinagar Bridge
3	Kalaichandi Khal (R/B)	Kalaichandi Marginal Embankment.(L/B & R/B)	0.00Km. to 5.64Km.	11.28Km.	Patra Bridge to Elahiganj
4	New/Old Cossye (R/B) & New Cossye(R/B)	TE1H1	0.00Km. to 40.00Km.	40.00Km.	Okra to Lowada
5	Old Cossye (R/B)	TE2H2	0.00Km. to 14.00Km.	14.00Km.	Malihati to Tinua
6	New Cossye (L/B)	TE3H2	14.00Km. to 26.00Km.	12.00Km.	Tinua to Nandabari

## b) Ghatal Irrigation Subdivision:-

1	Old Cossye / Kanki / Silabati / Rupnarayan / Palashpai Khal	Chetua Circuit	0.00 Km. to 72.00 Km.	72.00Km.	Katan Baundh - Ranichak- Goura- Kasimjole- Katan
2	Durbachati (L/S)/Rupnarayan (R/S)/Palashpai Khal(R/S)	Mohankhali Circuit	0.00 Km. to 51.00 Km.	51.00Km.	Sibora- Via Khukurda- Goura- Sibora
3	Old Cossye/Durbachati/Bhasra Khal	Dushaspur Circuit	0.00 Km. to 30.00 Km.	30.00Km.	Postanka- Kalmijole- Jotisab- Postanka

## c) Asui- Dharampur(R/B of river Subarnarekha) - 2.70 km.

Sizua. Gopiballavpur - 2.70 km. Kapasia - Mohanala - 0.90 km.

## J) Name of the Sluices:-

## a) Lachmapore Irrigation Sub-Division :

## Under Khanamohan Section:-

i)Talbandi Sluice, Ch12.00Km. Of TE2H2,L/B of Cossye.
ii)Mokarimpur Sluice Ch. 16.00Km of TE3H2.
iii)Gopalpur Sluice Ch 21.60Km of TE3H2
iv)Guapat Sluice Ch.23.00 kM. of TE3H2
v)Baikunthapur Sluice Ch.2.00 kM of TE2H2 L/B of old Cossye.

## **Under Anicut Section:-**

- i) Bisripat Sluice.
- ii) Kulda Sluice.(up & down)
- iii) Cherua Sluice(up).
- iv) Cherua Sluice(down) 2 vent.
- v) Birsingpur Sluice.
- vi) Jamkunda Sluice.
- vii) Pathra Sluice.
- viii) Hanshpur Sluice.
- ix) Paikarapur Sluice.

## b) Ghatal Irrigation Sub-Division:-

- i) One No. Sluice at Goura.
- ii) Total 52 Nos. Sluice at Ghatal Sub-Division.

#### K) Borrow Bundh:

## Ghatal Irrigation Sub-Division :

There are three nos borrow bundh Kalmijole borrow bundh & Temohani borrow bundh should be removed before onset of monsoon is extremely urgent.

## L) Drainage Channel:-

a) Lachmapore Irrigation Sub-Division:-

#### **Under Khanamohan Section:-**

- a) Rambhadrapur Ch. 12.90 of TE1H1.
- b) Tabageria ch.28.90 of TE1H1
- c) Bhudhas Ch.30.00 of TE1H1
- d) Ghunghuni Ch.30.00 of TE1H1

#### M) Name of officers with Designation & M. Phone.

SI. No.	Name of Officer	Designation	Mobile No.	Location of office
1	Gopal Chandra Sadhu	Excutive Engineer	9433932495 03222-275373(O)	Sekhpura, Midnapore
2	Subhasish Bera	S.D.O. Lachmapur	9434131058 03222- 275306(O)	Lachmapur Sub-Division
3	Pradip Kundu	S.D.O. Jhargram	9932988259	Jhargram(I) Sub-Division
4	Chandra Sekhar Raptan	S.D.O. Ghatal	9474450321 03225-255096(O)	Ghatal (I) Sub-Division
5	Subhodip Dalal	Assistant Engineer	9794207116	Lachmapur Sub-Division
5	Ashis Kr. Hazra	Sectional Officer	9434989256	EstimatingSection
6	Pranab Kr.Das	Sectional Officer	9475115152	Mawa Section
7	Naren Majumder	Sectional Officer	9800186626	Simlageria Section,
8	Shamba Guha	Sectional Officer	9800171313	Balichak Section
9	Mridul Kanti Mahapatra	Sub-Assistant Engineer	9609358485	Estimating Section
10	Samir Kr. Nag	Sectional Officer	9475119371	Khanamah- an Section
11	Debasish Roy	Sub-Assistant Engineer	9476328821	West Midnapur Division
12	Monojit Mahato	Sectional Officer	9836689636	Hd. Qtr.Section Jhargram(I)Sub-Division
13	Subir Ranjan Das	Sectional Officer	8972942624	Gopiballav- pur & Lodhasuli Section
14	Amit Kumar Nayak	Sub-Assistant Engineer	9635899023	Investigation Sub-Division
15	Nandalal Kar	Sectional Officer	9434705248	Lachmapur Section
16	Rasbehari Pal	Sub-Assistant Engineer	9434899586	Estimating Section
17	Ranjit Ghosh	Sub-Assistant Engineer	9733831201	Lalgarh
18	Swaraj Hait	Sectional Officer	9474361644	Debra Section
19	Sudeb Dolui	Sectional Officer	9874135555	Hd. Qtr.Section Ghatal(I)Sub-Division
20	Swapan Mandal	Sectional Officer	9434185064	Dussaspur-I
21	Dilip Pramanik	Sectional Officer	9153214042	Dussaspur-II
22	Aloke Maity	Ajuria Sectional Officer	9733219575	Ajuria

#### N) Vulnerable Zones

The embankments under this Division have been severely damged on flood 2013 on the river Cossyed for left and right embankments. Left embankment of Cossye near Balipata, (Ch. 14.45 to 16.988) Km. raising and strengthing work required. Estimate has been done and submitted. One sluice at Balipata is required to control the flow water from land field area. Resection of Kalichandi Khal from Alahiganj to Cossye river is required to discharge heavy flood water. A detailed report for the above will be sent sortly for you information and alarming the peoples from administration levels. several numbers of rain cuts, vartical slips and damage of inspection path has been observed over the

embankments of TE1H1 from 15.20 Km. to 40.00 Km. & TE2H2 from 0.00 Km. to 14.00 Km. and TH3H2 from 14.00 Km. to 26.00 Km. All repairing works are taken up and will be completed before monsoon.

Under Ghatal Sub-Division, some portion of the embankment of C.C., D.C & M.C have been damaged during flood during 2013 as per abailable fund repair work have beem taken up on emergeng basis. Vulnerable points in Ghatal (I) Sub-Division are Harispur, Ajuria, Kalmijore, Khukrdaha- Majipara.

## 6.8 PREVENTIVE AND PREPARATORY MEASURES OF OF KALIAGHAI-KAPALESWARI-BAGHAI PROJECT DIVISION UNDER WESTERN CIRCLE – II, I&W DTE. TEMATHANI, SABONG, PASCHIM MEDINIPUR

The following arrangements have been programmed as **Disaster Management Plan 2016-17** under Kaliaghai-Kapaleswari-Baghai Project Division, I & W Dte., Midanapore, Paschim Medinipur. :-

## A. PREVENTION:

## a) PRE FLOOD INSPECTION REPORT:-

Pre-Flood Inspection Report prepared by the concerned Sub Divisional Officers under this Division prior to pre-monsoon rainfall started this year and according to that report Pre-Monsoon Works will be taken up and monitored so as to reduce vulnerability first and complete the works in time. Based on this report as well as previous year's experience, vulnerability mapping has been done as follows

	Total	Weak /		Reason of its	Area/populati	
Name of	Embkt	Vulnerable	Location	vulnerability	on likely to be	Remarks
Embankment	Length	Zones	(Mouza/Block)	(Slip/Ghoge/	affected	Remarks
	(Km)	(Length/Ch.)		Depression etc.)	(GP/Block)	
Kaliaghai Left	33.50	Nil	-	-	-	strengthening & widening going on from Chaulkuri to
Kaliaghai Right	4.00	Nil	-	-	-	Paharpur
Kaleswari Left	20.00	Nil				
			-	-	-	
Kapaleswari Right	14.00	Nil	-	-	-	
			Ex-Jamindari Em	bankments :		
Deuli Right	5.00	between Ch. 4.0 & 5.0 Km	Chak Safi, Ramchak	Minor Slip, Narrow & week embkt	Dashagram GP/ Sabang	22° 6'15.66"N, 87°32'19.43"E to 22° 6'17.79"N, 87°32'5.60"E
Deuli Left	1.00	Nil	-	-	-	
			-			
Choulkuri Circuit	6.50	6.0Km	-	Narrow & week embkt	Chaulkuri GP/ Sabang	22° 6'34.29"N, 87°35'34.09"E to 22° 8'8.98"N, 87°34'31.84"E
Kharika Circuit	9.00	5.50 Km	-	Narrow & week embkt	Chaulkuri GP/ Sabang	22° 7'47.26"N, 87°34'35.30"E to 22° 6'24.21"N, 87°35'33.62"E
Kharika Right	2.50	1.50Km	-	Narrow & week embkt	Chaulkuri GP/ Sabang	22° 6'19.42"N, 87°35'18.06"E to 22° 6'55.39"N, 87°34'46.06"E
		I				
Amrakhali Right	12.00	Nil	-	-	-	
Amrakhali Left	7.50	Nil	-	-	-	
Kalchiti Right	3.00	3.00Km	-	Narrow & week embkt	Narayanbar GP/ Sabang	22°10'6.86"N,
Kalchiti Left	3.00	3.00Km	-	Narrow & week embkt	Bural GP/ Sabang	87°38'14.38"E to 22° 8'36.18"N, 87°38'23.41"E
Mirjapur Khal Right	2.50	Nil	-	-	-	

Mirjapur Khal Left	2.50	Nil	-	-	-	
			1			
Kalimondap Right	6.70	Nil	-	-	-	
Kalimondap Left	7.00	Nil	-	-	-	
		-	-			
Ganapath Right	8.00	Nil	-	-	-	
Ganapath Left	8.00	Nil	-	-	-	
Banskona Right	5.50	Nil	-	-	-	
Banskona Left	5.50	Nil	-	-	-	
Gokulpur Circuit	5.00	between 0.5 & 4.0 Km	Gokulpur	Minor to moderate Slip	Gokulpur / Patashpur-I	22° 3'34.05"N, 87°30'28.91"E to 22° 4'50.12"N, 87°31'59.45"E
	171 70					

171.70

Besides above embankments, 4 Nos wooden Bridge at (1) Eral over Dokhali Khal (22°7'45.42"N, 87°35'10.59"E) (2) Dhamsai over Kharika Khal (22°6'19.17"N, 87°35'18.93"E) (3) Vigni Nischantapur over Sati Khal (22°11'35.26"N, 87°33'5.50"E) (4) Khirishtala Wooden Bridge over Ganapath Khal (22°11'19.14"N, 87°41'43.18"E) and Gates of Ganapath Khal outfall sluice (22°10'20.79"N, 87°42'41.75"E) are primarily considered as vulnerable and will be taken up for repair as pre-monsoon work.

## b) REMOVAL OF CROSS BUNDHS & FISHING PATTAS :-

Cross Bundhs & Fishing Pattas on river bed are a vital part to create obstruction on drainage congestion of the rivers and channels mainly over river Kapaleswari & Kaliaghai at Sabang, Narayanbarh, Gobindapur & Gokulpur areas which should be removed within 15th June -2016 with the help of Administration and the Department by a joint programme by canvassing the local people and removing those obstruction. Kind Co-operations will be solicited from the local public representatives, B.D.O. of concerned block and administration to overcome the obstruction for the public interest and to avoid the flood situation on flood prone areas.

## c) WORKS ON VULNERABLE ZONES :-

The Embankments under this Division was severely damaged by heavy rainfall during 2015 on the river Kaliaghai, Kapaleswari & other Khals. All of the repair/protection works taken up during 2016-17 have already been completed.

Since couple of years repair to damages of Ex-Zamindary embankments are not undertaken by the concerned Panchayet authorities. Works of some portions were taken up by the Department in the previous year as per availability of fund considering its vulnerability in Kalchiti, Jarua, Kharika, Chaulkuri Circuit & Deuli Embankment.

Important Sluice gates have already been repaired in the previous year, for about 80 Nos sluices out of total 101. Couple of sluice gates are yet to be repaired before monsoon. 4 Nos wooden bridge are to be repaired/reconstructed out of total 62. Other wooden bridges are either reconstructed or repaired within last 2-3 years and in workable condition. To reduce the frequency of repair of wooden bridge, composite bridge technology has been introduced since September, 2015.

## B. **PREPAREDNESS** :

#### a) RIVER GAUGE & RAIN GAUGH STATIONS:-

Salient data of River Gauges/Rain Gauge maintained under this Division is as follows

SI. No.	Stations	River	P.D.L.(M) G.T.S	D.L.(M) G.T.S	E.D.L.(M) G.T.S
1	Bhakrabad (on Belda Road : 22.129039°N, 87.378866°E)	Kaliaghai	7.95	8.40	8.85
2	Dehati (on Patashpur Road : 22.090389°N, 87.494952°E)	Kaliaghai	5.95	6.55	7.00
3	Narayanbarh (Near Mohinibazar Bridge:22.131670°N, 87.601270°E)	Kapaleswari	4.72	5.33	5.94
4	Kalimondop (22.160883°N, 87.703484°E)	Kaliaghai	4.40	5.00	5.33

River Gauge Stations are to be maintained by the K.K.B.Project Sub-Division No.- I (Bhakrabad & Dehati ) and K.K.B.Project Sub-Division No.III (Kalimondop & Narayanbarh). Rain Gauge Stations is to be maintained by the K.K.B.Project Sub-Division No.- III under this Division at Sabang.

River & rain Gauge Data will be prepared as per approved format of G.F.C.C. proforma and sent to the Higher Authority daily/weekly.

Weekly flood report is to be submitted by the concerned Sub Divisional Officer (K.K.B.Project Sub-Division No.III) as usual following last year's procedure.

## b) CONTROL ROOM:-

Control Room will be opened on & from 15.06.2016 like every year in the following offices as usual

- K.K.B. Project Sub Division No.-I, at Temathani, Sabang (22°13'16.90"N, 87°33'55.22"E), ph. 03222-248114
- K.K.B. Project Sub Division No.-II, at Sabang (22°10'36.85"N, 87°35'42.56"E), ph. 03222-249066 (presently closed due to obstruction of some villagers of Amarbarh since 5.03.2016)
- K.K.B. Project Sub Division No.III at Sabang (22°10'48.05"N, 87°35'38.79"E) ph. 03222-249329

K.K.B. Project Division at Temathani, Sabang (22°13'31.11"N, 87°33'35.73"E) ph. 03222-248005 All the Sub-Divisional Officers will prepare the Roster Duty Chart for control room duty.

## c) STOCK POSITION OF EMPTY POLY BAGS & NYLON CRATES :

## A. The Stock Position of Poly bags at different stations are as follows:

- a) K.K.B. Project Sub Division No.- I at Dehati Camp Office (22° 6'8.44"N, 87°29'33.30"E) = 26,800 nos.
- b) K.K.B. Project Sub Division No.-III at Sabang Office Complex (22°10'36.85"N, 87°35'42.56"E) = 18,000 nos.

## B. The Stock Position of Nylon Crates at different stations as follows:

- a) K.K.B. Project Sub Division No.- I at Dehati Camp Office = 945 nos.
- b) K.K.B. Project Sub Division No.-III Sabang Office Complex = 490 nos.

## d) HIRING OF BOATS & OPERATING REGULATOR GATES AND FALL BOARDS :-

Decision for Hiring of boat will be taken as and when situation demands. Generally sluice gates are operated by the local farmers / Panchayet functionaries as per their requirement throughout the year. So, decision for engagement for operating regulator gates and guarding & operation of Fall Boards will be taken as and when situation arises.

#### e) COLLECTION OF INFORMATION OF EVENT AND RESPONCE :-

People of the locality and Panchayet Functionaries are generally main source of information during crisis period for the vast jurisdiction consisting of 171Km embankment, 101 Nos Sluice & 62 Nos Wooden Bridge. Communication Nos of control room for the respective area are available to the concern people of the locality. Besides, frequent visit of vulnerable zones are also been made by concerned Sub-Divisional staffs. As soon as information received it was attended for evaluation of its severity and taken up remedial reassures accordingly. Basically two types of events are to attend, firstly leakage through sluice gate and other is slip/slide/ghoge in embankment. But main problem in time of crisis is found to be false or truly speaking exaggerated report of happening.

### C. <u>RELIEF</u>

#### a) <u>FLOOD FIGHTING WORKS :-</u>

Flood fighting works will be undertaken as and when necessary under prior intimation to District Magistrate after obtaining permission from the Higher Authority of the I & W Dte.

In the event of any breach, report will be at once transmitted to Sabhaddhipati & Karmadakshya, Paschim Medinipur Zilla Parishad & Purba Medinipur Zilla Parishad, Block Development Officer of concerned Block & Sub Divisional Officer of concerned Sub Division & Higher Authority of I & W Dte. Repair works will only be taken up with prior permission of the Higher Authority of the I. & W. Dte. and with written requisition from District Magistrate and Sabhadhipati of concerned Area to take up such work.

Materials for Flood Fighting works i.e. Poly bags, Nylone Crate will be supplied from Stock kept in two vital position of entire jurisdiction i.e. at Sabang Godown & at Dehati Camp Office and if situation arises, further procurement will also initiated.

#### D. <u>RECOVERY</u>

The restoration works on the embankments, Inspection Path, Sluice, Bridge of river Kaliaghai, Kapaleswari and other Khals which will be damaged will be taken up case basis either during monsoon or after monsoon.

#### 6.9 ACTION PLAN OF FOOD & SUPPLIES DEPARTMENT

Rolling reserve the stock of Rice will be build up at the Godowns of MR Distributors in the flood prone areas of the District.

#### 1. Rolling reserve a stock of Rice:-

To build up rolling reserved stock of Rice (Procured Rice-Common boiled) at the Godowns of M.R. Distributors in the flood prone areas of the District.

The said Rice will be handed over to the S.D.O.s / B.D.O.s as and when necessary subject to its replenishment forthwith by special G.R. Rice of the same variety.

#### 2. Reserve a stock of K. Oil: -

To build rolling reserve stock of K. Oil @ 5 K.L. / K. Oil Agent in the vulnerable pockets of this District.

The said reserved stock will be made available out of normal monthly quota by adjusting scale of distribution if necessary in consultation with the S.D.O.s. Necessary instruction to this effect will be issued to the Sub-Divisional Controllers.

Kharagpur Sub-Division					
SI. No.	Name of the Agent	Address			
1.	M/s. C.R. Das	Vill. + P.O Lutunia, P.S. Sabang.			
2.	National Oil Agency	Vill.+ P.O. – Balichak, P.S. – Debra.			
3.	Maa Saradamoyee Kerosene Agency	Vill Barisha, P.O Bhonabarh.			
4.	Central Petrolium Agency	At + P.O Belda.			
5.	Keshiary Oil Agency	Vill. + P.O Keshiary.			
6.	Bharat Oil Agency	Vill Chaulia, P.O Dantan.			
7.	Sweshi Highway Centre	Vill Rupnarayanpur, P.OKharagpur.			
8.	Jitendra Oil Company	P.O Inda, Kharagpur.			
9.	Master Engineering Works	At – Golebazar, Kharagpur.			
10.	Popular Trading Company	Vill Daulatchak, P.OMathbishnupur, P.SDebra.			
11.	Jain Traders	At – Golebazar, Kharagpur.			
Midnapur Sadar Sub-Division					
12.	M.S. G.C. Kundu	At – Tantegeria, P.OMidnapur, P.SKotwali.			
13.	Jitendra Oil Company	At- Rangamati, P.O Midnapur.			
14.	Master Engineering Works	At – Tantegeria, P.OMidnapur, P.SKotwali.			
15.	United Service Station	At- Chandrakona Road, P.O Satbankua, P.S Garbeta.			
16.	Debjani Kerosin Oil Company	At + P.O Keshpur, P.S Keshpur.			
17.	M.N. Kar	Vill.+ P.O Amlagora, P.SGarbeta.			
18.	Master Engineering Works	At – Baradabcha, P.O. Satbankura, P.SGarbeta.			
	Ghatal S	ub-Division			
19.	Ghatal Trading Co.	At + P.O. – Ghatal, P.SGhatal.			
20.	Central Trading Co.	At + P.O. – Ghatal, P.SGhatal			
21.	Master Engineering Works	At. + P.O Khirpai, P.SChandrakona.			
22.	Annapurna Oil Co.	At. + P.O Khirpai, P.SChandrakona.			
23.	Sangita Oil Co.	At + P.O Chandrakona, P.SChandrakona.			
24.	Satyanarayan Stores	P.ODoodhkomrahat, P.SDaspur.			
25.	Daspur Co-operative A.M.S. Ltd.	Vill Chenchura-Govindanagar, P.OSekendari.			
26.	B.T. Hazra	Vill. + P.O. – Ghatal, P.S Ghatal.			
	Jhargram	Sub-Division			
27.	Guin Brothers	At- Lodhasuli, P.OJhargram.			
28.	Patwari Brothers	At + P.O Jhargram.			
29.	Ramwabatar Brothers	At + P.O Jhargram.			
30.	Guin Brothers	At + P.O Jhargram.			
31.	Master Engineering Works	At + P.O Jhargram.			
32.	Guin Brothers	At + P.O Kharagpur.			

## Kharagpur Sub-Division

## 3. Stock of foodgrains (Rice) in Govt. Godowns (Own and Hired):-

Government Food Depots at Balichak, Belda, C.K. Road, Midnapur & Jhargram will have enough stock for providing in case of necessity.

Present stock position of procured Rice (common-boiled) in the said Godowns including 7 (Seven) Hired Private Godowns at Balichak, Jhargram, Nimpura, Midnapur, Belda & C.K. Road is about 37000 M.T. as shown below.

SI. No.	Name of the Godown	Stock Position (in M.T.)
1	Midnapur GFD	1763
2	M.B. Agrovet Hired Godown-1, Midnapur	2893
3	M.B. Agrovet Hired Godown-2, Midnapur	900
4	Balichak GFD	394

5	Haripada Rice Mill Hired Godown	1240
6	Belda GFD-1	524
7	Belda GFD-2	437
8	Belda CWC	4999
9	C.K. Road GFD	Nil
10	C.K. Road CWC (PEG)	18662
11	Jhargram GFD	564
12	M.B. Grains Hired Godown	2443
13	Nimpura CWC	3096
	Total:	37915

## 6.10 ACTION PLAN OF SUPERINTENDENT OF POLICE, PASCHIM MEDINIPUR

- A) A District Police Disaster Management Group may be formed comprising :
  - i) Addl. Supdt. of Police (HQ), Paschim Medinipur as Nodal Officer
  - ii) All Zonal Dy.SsP, Paschim Medinipur
  - iii) All CIs of Paschim Medinipur
  - iv) All ICs/OCs of Paschim Medinipur
  - v) OC Control Room, Paschim Medinipur
  - vi) RI, Paschim Medinipur
  - vii) MTO, Paschim Medinipur
- B) ICs and OCs in co-ordination with BDMO, BDO will collect prior intelligence on probable disaster and cater the same to all zonal superiors and OC Control Room.
- C) After commission of disaster ICs/OCs of PSs shall take part in rescue operation in consultation with respective BDOs with available force and officers.
- D) ICs/OCs after consulting with zonal superiors and examining the gravity of disaster shall open a Control Room in the disaster affected places.
- E) Such Control Room shall have all facilities as per standard rule.
- F) Control Room shall have a GD Book for recording grievance and annals of loss of property of disaster affected people.
- G) Escort for food and other relief materials shall be provided by the respective ICs/OCs whenever sought for.
- H) Security to relief camp shall be provided by ICs/OCs whenever sought for.
- I) RI, Paschim Medinipur shall provide additional force and officer.
- J) MTO, Paschim Medinipur shall provide vehicle for movement of force and officer and escort of vehicle carrying relief materials.
- K) OC Control Room shall cater all information to all concerned.
- L) CIs shall personally supervise all activities of PSs regarding rescue operation, ensure that no untoward incident takes place at the time of distributing relief materials and ensure security of relief camp.
- M) Six (06) Teams to be formed for implementation the Disaster Management Plan of Police in combating against Flood / Cyclone :

## Team One

To be placed at the PO for conducting of tasks relating to rescuing, shifting of injured persons to the hospitals and safe places.

## <u>Team Two</u>

Will be placed at the place of shelter for the affected people and will be entrusted with the duty of looking after the servicing of food, drinking water and medicines to the rescued persons.

## Team Three

To be placed at hospitals/health units etc. where injured to be shifted and ensure proper medical treatment of the injured persons.

# <u>Team Four</u>

Will be engaged in sharing information through constant communication with the public from Special Control Room and venue.

## Team Five

Will assist Team One and will ensure smooth and safe evacuation of the trapped flood/ cyclone affected people of the venue of the mass gathering.

## <u>Team Six</u>

To be placed on District Headquarter to maintain liaison with various agencies. It will also keep liaison with the NGOs willing to provide voluntary service in such emergency situation and issue direction to them to act according to the plan and policy of the District Disaster Management Team of Police.

## S.O.P ON DROWNING OF VEHICLE

- 1. OC of respective police jurisdiction shall inform District Disaster Management Officer (to send diver), District Control Room and Nodal Officer of the District (Addl. SP (HQ) and rush to the PO instantly.
- 2. OC Control Room shall inform all adjoining PSs to remain alert.
- 3. OC of respective police unit will cordon the place of occurrence and prevent onlookers, relatives of injured persons, media personnel from entering into place of occurrence and causing hindrance to rescue operation.
- 4. OC shall conduct operation in search of injured persons and dead bodies.
- 5. OC Control Room shall alert all nearest hospitals including Midnapore Medical College & Hospital to remain ready with life saving equipments.
- 6. Crane, Gas Cutter and other equipments to lift the drowning vehicle to be called.
- 7. Four teams to be formed for
  - a) Team 1 to be placed at the PO for conducting all tasks relating to rescuing, shifting of injured persons to the hospital, searching etc.
  - b) Team 2 to be placed at the hospital (where injured were shifted) to look after the injured persons.
  - c) Team 3 to be placed at District Control Room to cater various information.
  - d) Team 4 to be placed at District Headquarters to maintain liaison with various agencies.
- 8. Injured persons to be shifted to nearest hospital with facilities of caring drowning injuries quickly.
- 9. Nodal Officer of the district (Addl. SP (HQ), Paschim Medinipur shall inform to Disaster Management Croup, 13th Bn. Barjora, Bankura for necessary action.
- 10. OC of respective Police Station shall canvass with the assistance of Public Alert System to prevent spreading rumour.
- 11. Forensic Team to be called to collect evidence from the place of occurrence.
- 12. On reaching of Disaster Management Group entire operation shall have to be handed ove to them and necessary assistance, support to be provided whenever asked for.

# S.O.P ON FIRE FIGHTING

- 1. OC of respective police jurisdiction shall inform Fire Fighting Agency, District Control Room and Nodal Officer of the District (Addl. SP (HQ) and rush to the PO instantly. He will alert all other members of the Disaster Management Team and will supervise the rescue operation. He will be responsible in sending an expert rescue team along with fire brigade to the place of occurrence and at the same time will activate all the units in sub-divisional and PS level District Management Team.
- 2. OC Control Room shall inform all adjoining PSs to remain alert.

- 3. OC of respective police unit will cordon the place of occurrence and prevent onlookers, relatives of injured persons, media personnel from entering into place of occurrence and causing hindrance to rescue operation.
- 4. OC shall conduct operation in search of injured persons and dead bodies.
- 5. OC Control Room shall alert all nearest hospitals including Midnapore Medical College & Hospital to remain ready with life saving equipments.
- 6. Four teams to be formed for
  - i) Team 1 to be placed at the PO for conducting all tasks relating to rescuing, shifting of injured persons to the hospital, searching etc.
  - ii) Team 2 to be placed at the hospital (where injured were shifted) to look after the injured persons.
  - iii) Team 3 to be placed at District Control Room to cater various information.
  - iv) Team 4 to be placed at District Headquarters to maintain liaison with various agencies.
- 7. Injured persons to be shifted to nearest hospital with facilities of caring burnt injuries quickly.
- 8. Nodal Officer of the district (Addl. SP (HQ), Paschim Medinipur shall inform to Disaster Management Croup, 13th Bn. Barjora, Bankura for necessary action.
- 9. OC of respective Police Station shall canvass with the assistance of Public Alert System to prevent spreading rumour.
- 10. Dog Squad to be called for rescue of injured persons and dead bodies.
- 11. Forensic Team to be called to collect evidence from the place of occurrence.
- 12. On reaching of Disaster Management Group entire operation shall have to be handed over to them and necessary assistance, support to be provided whenever asked for.

# S.O.P ON COMBATING DISASTER IN THE VENUE OF MASS GATHERING

- 1. OC/IC of respective PS under which jurisdiction the disaster took place shall immediately inform the Disaster Management Officer of Police as well as alert District Control Room and Nodal Officer of the district and seek for necessary reinforcement.
- 2. The Chief Supervisory Officer, who is in-charge of the venue will at once sensitize all the other subordinate officers in all ranks under him to pass on the necessary information to the ground level officers so that communication should reach to the top of the District Police Administration and at the same time all the field level officers and police personnel deployed in the venue. All of them should be well aware of the disaster and take necessary action according to the 'Master Plan' which will be evolved by the District Disaster Management Team of Police considering the emergency of the situation. The officers and police personnel in the venue of disaster should implement the 'Action Plan' so far as the work of the crowd choked up in a place of mass gathering is concerned.
- 3. The trespassed crowd should be channelized through ongoing ways only and at the same time emergency 'Entry & Exit' points should be made open for easy dispersion of crowd.
- 4. District Disaster Management Team of Police should communicate Health Department, Fire Department and other emergency services for their additional reinforcement in the disaster affected venue as early as possible.
- 5. The District Disaster Management Team of Police should contact with the Civil Defence Team and ask them to rush to the spot on emergency basis.
- 6. The Nodal Officer of Traffic, i.e. Dy. Supdt. of Police (Traffic), Paschim Medinipur will take initiative in making adequate traffic management in an around the vicinity of the disaster affected venue for smooth and early evacuation of the dispersed crowd from venue to safe place.
- 7. Dy. Supdt. of Police (Traffic), Paschim Medinipur in consultation with concerned RTA will also arrange for additional public conveyance adjacent to the venue.

- 8. District Disaster Management Team of Police will immediately contact with the top level District Civil Administration and ensure the safe shelter of the dispersed crowd in the place of evacuation which should be kept ready with food, drinking water and medical facilities.
- 9. Nodal Officer of the district i.e. Addl. Supdt. of Police (HQ), Paschim Medinipur will direct all the senior supervisory officers in the rank of Dy. Supdts. of Police and Inspectors to move to the place along with adequate officers and force under their administrative jurisdiction.
- 10. A Sub-Control Room should be opened on 24 hours basis with the facilities of public address system for making constant communication with the panicked members of the crowd in the venue. This group will also ascertain so that unnecessarily no rumour can be spread to arouse panic among the masses.
- 11. OC/IC of the concerned PS will take the responsibility to display the Bus/Train Time Table at important locations of the town/city nearby the venue.
- 12. Up-to-date train running, specially the trains running late, can be displayed at an appropriate locations to avoid crowd of the railway stations.
- 13. Senior officers deployed in the venue should ensure that 'Entry & Exit' points should not be blocked in any way as sometimes information seekers often use to assemble the 'Entry/Exit' points and eventually block the movement of the other visitors.
- 14. RI, Paschim Medinipur will mobilize adequate officers and force to the affected place from District Police Lines as well as from other units of the district.
- 15. MTO, Paschim Medinipur will provide adequate number of vehicles required for mobilization of the officers and force.
- 16. Forensic Team to be called to collect evidence from the place of occurrence.
- 17. Nodal Officer of the district, i.e. Addl. Supdt. of Police (HQ), Paschim Medinipur shall inform to Disaster Management Group, 13th Bn. Barjora, Bankura for necessary action.
- 18. Four teams to be formed for
  - e) Team 1 to be placed at the PO for conducting all tasks relating to rescuing, shifting of injured persons to the hospital, searching etc.
  - f) Team 2 to be placed at the hospital (where injured were shifted) to look after the injured persons.
  - g) Team 3 to be placed at District Control Room to cater various information.
  - h) Team 4 to be placed at District Headquarters to maintain liaison with various agencies.

All the OCs/ICs of PSs of Paschim Medinipur district were directed to submit their Disaster Management Plan, 2016-17 locally to prepare and submit. Accordingly, all the OCs/ICs have chalked out individual plan for their respective PS to combat any type of natural disaster or calamity, such as flood, cyclone at the time of emergency situation. PS wise Disaster Management Plan is being furnished below:

DISASTER MANAGEMENT TEAM	NAME OF THE BLOCK/ ANCHAL NO & NAME	NAME OF THE VILLAGES OF FLOOD PRONE AREAS	SAFE EVACUATION PLACES	RESOURCE OF RELIEF SUPPLIES, EMERGENCY MEDICAL SERVICES, COMMUNICATION & PREVENTION OF EPIDEMICS.
		1) Dantan PS		
1. SI Rajib Kr. Mahanti, Mob No-9933500918.	Alikosa , Anchal No. 1 Block- Dantan-I	Bora , Maljumuna , Mahispur , Antri , Kalidaha , Kantapal.	Maljamuna and Antri High School	To be made locally with assistance of
2. ASI Mrinal Kanti Pati, Mob No-9732236926.	Palsandapur, Anchal No. 2 Block- Dantan-I	Palsandapur , U/Amdiha , D/ Amdiha , Nilpura, Kotpada, palasia , Pundra , Pansola.	Pundra rescue centre and Palsandapur G.P office	Dist. Resources as the Block level arrangement is not
3. C-1712 Tarun Pal, Mob No- 9800337717. 4. C-79 Netai	Angua, Anchal No. 5 Block- Dantan-I	Sonakonia , Baipatna , Malpara , Palasia , Lalitapur , Maharui, Tukarui , Gholai , Banskoni , Garadpur.	Baipatna and Gholai High school	sufficient to cope up with the situation is arise.

# PS WISE DISASTER MANAGEMENT PLAN

DISASTER MANAGEMENT TEAM	NAME OF THE BLOCK/ ANCHAL NO & NAME	NAME OF THE VILLAGES OF FLOOD PRONE AREAS	SAFE EVACUATION PLACES	RESOURCE OF RELIEF SUPPLIES, EMERGENCY MEDICAL SERVICES, COMMUNICATION & PREVENTION OF EPIDEMICS.
Pramanik, Mob No-8348228137. 5. LC-70 Tapati Bindhari Senapati, Mob No-9735535391.	Bhabanipur, Anchal No. 9 Block- Dantan-I	Belmula , Manikadangar , Sastanagar , Makmalpur , Bara bagra , Naikulbaicha , Kunjabagra.	Sastanagar & Dantan High School	
		2 ) KESHPUR PS	Γ	
	G.P No- XV	All areas of GP NO-XV Bhagirathbar, Kanchantala,	-	i) Keshpur Block. Local police, some
	G.P No-XII	Haratala, Sarisakhola Jhalka, Suratpur, Kanakhali,	-	NGOs, Medical team of Keshpur Rural
	G.P No-XI	Kalagram, Kanpur, Palangpur		Hospital works
	G.P No-V	Mugbasan		together to
	G.P No-X	Ichhaipur, Bikalchak	4	overcome from such disaster.
1. Si Subir Majhi, Mob No- 9836583636. 2. ASI Biswarup Goswami, Mob No-9475428149. 3. C-2095 SK Jobed, Mob No- 9434323971. 4. C-742 Lokhnath Mandal, Mob No- 7602994454. 5. LC-2586 Archana Hansda, Mob No- 7865053791.	G.P No-VIII	Panchami, Kharika, Chaita, Kapastikri 3) GOALTORE PS	Nearest High Schools/Pry Schools of Suratpur & Magra Kanchantal area.	medical service depend upon Keshpur Rural Hospital. iii) Flood is mostly common natural disaster worldwide. In consequence of flood, the disease out breaks mostly from displacement of people into over crowd camps, cross- contamination of water sources with faecal material and toxic chemicals. Flooding is usually followed by the proliferation of mosquitoes, resulting mosquito born disease malaria. iv) The preventive measures to be taken to overcome from such disaster needs education on hygiene and hand washing, adequate quantity of safe water to be supplied to the affected people. Also sanitation facilities and appropriate shelter is important.
1. SI Sudip	Amlasuli	Kenja Lakhipal, Kantore, Panduri,		Enough Relief is
Paladhi, Mob No- 9830804166.	Jogerdanga	Kakdaha, Joypur, Patetul. Bhatmoudi, Asargram, Pratharberia,		stocked at Garhbeta-II Block
2. ASI Dinabandhu Bera, Mob No- 8145201161.	Sarabot	Madnapur. Alui, Deriyapur, Agarband, Chunpara, Sutahar, Manikdipa, Moyna.	(i) Kantore Mahadev High School. (ii) Agarbandh High School. (iii) Talbandi High School. (iv) Candabila High School.	Relief Godawn & Gram Panchayet's. Beside stock of Ration Dealer may
3. C-2027 Birendra Nath Mahato, Mob No- 9933726427.	Pisala	Raghunath bari, Kudra katapal, Chemiya.		be used in time of exigency. Medical Service :- (1) Kewakole BPHC

DISASTER MANAGEMENT TEAM	NAME OF THE BLOCK/ ANCHAL NO & NAME	NAME OF THE VILLAGES OF FLOOD PRONE AREAS	SAFE EVACUATION PLACES	RESOURCE OF RELIEF SUPPLIES, EMERGENCY MEDICAL SERVICES, COMMUNICATION & PREVENTION OF EPIDEMICS.
4. C-2347 Parimal Mahanti, Mob No-7407945888. 5. LC-Rama Acharjee, Mob				(2) Babuidanga P.H.C (3) Salboni P.H.C & Health sub centre's.
No-7872703307.				
		4) MOHANPUR PS	F	1
1. SI Surojit Chakraborty, Mob No- 9433294436. 2. ASI Raghunath Pati, Mob No- 9609283141. 3. C-1866 Dibendu Rajoyar, Mob No- 9933615839. 4. LC-3024 Riya Jana, Mob No- 9564406310. 5. NVF Mantu Sen, Mob No- 9635834543.		Dobaria, Kantaboni, Dhuipara.	Dobaria flood center, Gomunda High School flood center, Arunya High School flood center, Mohanpur flood center, Borai rescue center and flood rescuers by Civil Defiance team and others.	Special GR rice, Normal GR wheat, Tarpaulin, Clothing, supply from block office and emergence food supply from food supply office. Emergence medical service by medical team from Bagda B.P.H.C, Mohanpur.
1 .SI Uttam Dey,		5) KGP (T) PS	F	1
Mob No- 9434175463. 2. ASI Molay Roy, Mob No- 7797868884. 3. ASI Badal Ghosh, Mob No- 8981813500. 4. C-777 Khokon Bisui, Mob No- 9679968037. 5. LC-2968 Pinki Chakraborty, Mob No- 8371991468.		Nil ( No flood prone area identified under this PS jurisdiction.)	Not Applicable	In the P.S. area all types of preventive measures i.e, colleges, schools, community halls, Hospitals, Nursing Homes , etc. have been available for prevention of epidemics.
8371331408.		6) BELDA PS		
1. ASI Shambu Nath Bairagya, Mob No- 9732352864. 2. C-1226 Ranjan Sannigrahi, Mob No-8972081877. 3. LC-2934 Tulshi Singh, Mob No- 9647392146. 4. NVF Apu Mandal, Mob No- 9609007830. 5. NVF Dipak Singh, Mob No-		NO FLOOD PRONE AREA UNDER THIS PS JURISDICTION.	Not Applicable	IN CASE OF EMERGENCY SUPPLY THE FOOD AND ALSO INFORM MEDICAL OFFICER AT BELDA RURAL HOSPITAL FOR MEDICINES AND AMBULANCE
,		7) GHATAL PS		
1. SI Raja Naskar, Mob No- 9051488188. 2. ASI Sunil Chowdhury, Mob No-9733737267.	Sultanpur GP	Total areas of Ghatal P.S. jurisdiction is falls under flood effected area.	Sultanpur Pry. School(N-22.46146, E-87.42289), Laxmanpur Pry. School(N-22.45125, E-87.42430), Soai Pry. School(N-22.45455, E- 87.44022). Kismat Dirghagram High School(N-	Emergency Medical service centre : - Ghatal S.D. Hospital, Birsingha BPHC.
3. C-1673 Swapan	Irhpala GP		22.43172, E-87.42515), Khasbarh	

DISASTER MANAGEMENT TEAM	NAME OF THE BLOCK/ ANCHAL NO & NAME	NAME OF THE VILLAGES OF FLOOD PRONE AREAS	SAFE EVACUATION PLACES	RESOURCE OF RELIEF SUPPLIES, EMERGENCY MEDICAL SERVICES, COMMUNICATION & PREVENTION OF EPIDEMICS.
Kr. Mandal, Mob No-94744459020. 4. C-1736 Tapan Kr. Koner, Mob No-9474913900. 5. LC-861 Payel Dolui, Mob No-			High School(N-22.44483, E- 87.44028), Irhpala High School(N- 22.44318, E-87.42420), Joykundu GP Office(N-22.43552, E- 87.43127), Jodupur Flood Center ( Abondant)(N-22.43123, E- 87.42230).	
7872455846.	Mansuka- I GP		Methala Pry. School(N-22.42177, E- 87.44031), Kharakpur Pry. School(N- 22.42319, E-87.44263)	
	Mansuka -II GP		Doulatchak Flood Center(N- 22.42240, E-87.45329), Baragati Harijon Pry School(N-22.42135, E- 87.45307), Banharisingpur Promod Dasgupta High School(N-22.44355, E-87.44445).	
	Birsingha GP		Dandipur Manmatha Hazra High School(N-22.41221, E-87.41598), Jalsara Flood Center(N-22.40476, E- 87.39488), Birsingha Foot Ball Ground(N-22.40471, E-87.39588).	
	Mohanpur GP		Mulgram Pry. School(N-22.40027, E- 87.39504), Alui High School(N- 22.39480, E-87.38595), Dharampur Pry. School(N-22.39230, E- 87.39592), Iswarpur Pry. School(N- 22.39000, E-87.38355), Chaklachipur High Madrasha(N- 22.37449, E-87.38034).	
	Dewanchak - I GP		Maharajpur High School(N- 22.37417, E-87.39323), Ishlampur GP Office(N-22.37359, E-87.38440), Konarpur Sitalanda High School(N- 22.37089, E-87.37223).	
	Dewanchak - II GP		Chowka Netaji Bidya Mandir(N- 22.35400, E-87.38073), Gholsai GP Office(N-22.36352, E-87.37309), Raghunathpur High School(N- 22.36305, E-87.36492), Jamira High School(N-22.35332, E-87.37135),	
	Ajabnagar- I GP		Elochak Flood Shelter(N-22.37392, E-87.41125), Ajabnagar- I GP Office(N-22.38236, E-87.41447), Bangral Pry. School(N-22.38324, E- 87.40416), Joynagar High School(N- 22.38346, E-87.41115),	
	Ajabnagar- II GP		Rathipur Barda Banipith High School(N-22.40216, E-87.42053), Balaramgarh High Madrasha(N- 22.39490, E-87.41394), Ghatal Block HQ(N-22.40208, E-87.41353).	
	Manoharpur- I GP		Pratappur Golap Sundari High School(N-22.40152, E-87.45553), Shyamsundarpur Rajkumar High School(N-22.39020, E-87.47515), Ratneswarbati Netaji High School(N- 22.39060, E-87.46221).	
	Manoharpur - II GP		Harisingpur Pry. School(N-22.39507, E-87.45144), Sripur Pry. School(N- 22.38573, E-87.44362), Manoharpur Pry. School(N-22.38300, E- 87.46020), Marks Mrityu Satabarshiki Vidyalaya(N-22.38552, E-87.45420), Gopmahal Pry. High School(N-22.38280, E-87.46368).	

DISASTER MANAGEMENT TEAM	NAME OF THE BLOCK/ ANCHAL NO & NAME	NAME OF THE VILLAGES OF FLOOD PRONE AREAS	SAFE EVACUATION PLACES	RESOURCE OF RELIEF SUPPLIES, EMERGENCY MEDICAL SERVICES, COMMUNICATION & PREVENTION OF EPIDEMICS.
		8) ANANDAPUR PS		
	GP No-06	Bilatkuli , Bagpota, Pirnasole, Bhasadaha, Jagannathpur Birhimbarh, Dura,Radhaballavpur,Beuchabandhi, Suratpur, by Kubai and Tamal River.	Sahaspur Ghosal High School- Bilatkuli , Bagpota, Pirnasole, Bhasadaha, Jagannathpur, Kanasole Marketing Complex- Birhimbarh, Dura,Radhaballavpur,Beuchabandhi, Suratpur.	Relief will be supplied to the flood affected area by road and in case of devastating flood BDO Keshpur has boat through which
1. SI Sudip Mahato, Mob No- 7797612661. 2. ASI Debasish Pandey, Mob No- 9734257947. 3. ASI Mrinal Kanti Banerjee, Mob No-8016458066. 4. C-1620 Bimalendu Mandal, Mob No- 8642069344. 5. C-671 Subrata Mahato, Mob No-	GP No-09	Porakata, Rjardanga, Singpur, Bibekpur, Ghamaria, Bhagiratbarh, , by Kubai and Tamal River	Anandapur Boys School: - Porakata, Rjardanga, Singpur, Bibekpur, Ghamaria, Bhagiratbarh.	the relief materials will be supplied the flood affected area. In every GP there is a sub health Center and at Keshpur One BPHC is present and BMOH Keshpur will provide the medical support to the flood affected persons. BMOH Keshpur will organized health camp at flood affected areas and supply Medicine to prevent epidemics in the area. BDO Keshpur will arranged fresh dirking water for the flood affected persons for also to prevent epidemics.
		9) DASPUR PS		prevene epideimesi
1. SI Debasish Das,Mob No- 9051212569. 2. ASI Sahadeb Mandal,Mob No- 9475146614. 3. C-169 Asish Ghosh,Mob No- 80011240080. 4. LC-2957 Surekha Das,Mob No-8906425976.	GP No-1 Nij Narajole	Supapursuri , Boluri , Simana , Hazakundu , Baramara , Dakshin/Uttar Jharia , Amdangra, Raikundu , Kantadarja , Chandipur , Danikola , Singaghai , Bachhrakundu & Gobrakundu , Lankagarh, Metasara Narjole , Balipota .	Supapursuri High Scool, Boluri Pry. School, Simana High School, Hazakundu Pry. School, Baramara Pry. School, Dakshin/Uttar Jharia Foold Center at Amdangra, Raikundu Pry School, Kantadarja High School, Chandipur Pry. School, Danikola Pry. School, Singaghai Pry. School, Bachhrakundu & Gobrakundu Community Hall Lankagarh, Metasara Narjole High School, Balipota Pry school.	Relief may be supplied from the end of Daspur Block- I & II office as well as SDO office Ghatal and medical aids will be given from Daspur Rural Hospital/Sonakhali Rural Hospital/Narajole PHC to the affected
5. LC-2135 Minati Pal(das),Mob No- 08640958643.	GP No-2 Rajnagar	Rajnagar, Samat, Hossainpur , Ramgarh, Rajnagar, Belberia, Rajnagar Paschim, Ramdebpur	Rajnagar High school(Samat), Hossainpur Jr High School, Ramgarh Pry School, Rajnagar High school(Belberia, Rajnagar Paschim, Ramdebpur)	areas.
	Sarberia 3/2 GP	Krishnanagar, Manikpur, Krishnanagar, Patla	Krishnanagar High school (Manikpur, Krishnanagar, Patla)	
	Nandanpur 4/1	Nandanpur, Rambati, Sayed Karim, Balakrouth, Ramchandrapur, Chakprashad	Nandanpur High School (Rambati, Sayed Karim, Balakrouth), Ramchandrapur Flood Centre (Chakprashad)	
	Nandanpur 4/2 GP	Dharma, Parbatipur	Nadibandh (Dharma, Parbatipur)	
	Kamalpur GP np-2	Bhagabatipur, Kamalpur	Other disaster ares (Bhagabatipur, Kamalpur)	
	Sahachak Gp no-4	Ghanashyambati, Bishnupur	Ghanashyambati Pry School (Bishnupur)	
	Benai GP No-6	Benai, Arit, Naihati, Bhuniyara, Koijuri	Arit high School (Benai, Arit, Naihati, Bhuniyara, Koijuri)	
	Kheput GP No-7	Mahisghata Muanpara, Uttarbandh Keorapara, Manikdipa	Nanidandh (Mahisghata Muanpara, Uttarbandh Keorapara, Manikdipa)	

DISASTER MANAGEMENT TEAM	NAME OF THE BLOCK/ ANCHAL NO & NAME	NAME OF THE VILLAGES OF FLOOD PRONE AREAS	SAFE EVACUATION PLACES	RESOURCE OF RELIEF SUPPLIES, EMERGENCY MEDICAL SERVICES, COMMUNICATION & PREVENTION OF EPIDEMICS.
	Gochhati GP No- 9	Rana , Tajpur	Rana Pry School, Tajpur SSK	
	Palaspai GP No-10	Ajuria , Palaspai	Ajuria Pry. School, Palaspai Board pry School	
	Goura GP No-11	Sitapur, Samoupara, Porepara, Shyamchak Janapara, Samantapara, Nabin manua Kundupara	other disater area (Sitapur Samoupara, Porepara, Shyamchak Janapara, Samantapara, Nabin manua Kundupara)	
	Khukurdah GP No 12	Jagannathpur , Lakhikundu, Kashinathpur, Sripur	Jagannathpur Pry School, Lakhikundu High School, Kashinathpur High School)	
	Joteghanashyam GP no-13	Satpota, Gourichak, Narayanchak, Masalchak.	Nadibandh (Satpota, Gourichak, Narayanchak, Masalchak)	
	Dudhkomra GP no- 14	Kultikori , Sribora , Dudkomra , Kashiara, Gayenpara .	Kultikori High School, Sribora High School, Dudkomra High School, Kashiara Pry School.	
	1	10) DEBRA PS		
	GP No-1	29 (Twenty Nine) mouzas GP No-1 i.e Bhabanipur are flood prone. If the river barrage damaged total 29 mouzas can be flooded. 35 villages under GP No-2 i.e.		
	GP No-2	Bharatpur could be flooded by broken or damaged of river barrage by heavy rain. 72 villages under GP No-4 i.e.	The villagers of above noted flood prone areas are removed at nearest	
1. SI Sourav Ghosh, Mob No- 9836413636.	GP No-4	Khanamohan could be flooded by broken or damaged of river barrage by heavy rain.		
<ol> <li>ASI K.P Kisku, Mob No- 9474510919.</li> <li>C-2342 Puriads Chakraborty,</li> </ol>	GP No- V/2	Villages namely Benia, Jotunkur, Chandia, Chakkumar, Gangaramchak, Paschim Beguni, Hasimpur, Dwarikapur, Panigeria under GP No- V/2 are flooded by heavy rainfalll.		In flood time rescue work done by the use of small boats.
Mob No- 9732325022. 4. JC-346 Dipankar Panda, Mob No- 9002113200.	GP No-V/1	v. Villages namely Dalapatipur, Nachipur, Chakkanu, Dakshin Dhamtore, Alampur, Kushia under GP No-V/1 are flooded by heavy rainfall.	school buildings and some succor places.	Succoring done by local Panchayet and by some N.G.Os like Bharat Sevasram.
5. LC-949 Sangita Rani Ghosh, Mob No-9933029161.	GP No- VII	Villages namely Chaktatar, Banamalipur, Purusottampur, Sriballavpur, Barhmadhabpur, Madhubanpur, Naraharipur, Chakkripan, Tangaishri, Joydebpur under GP No- VII are flooded by heavy rainfall. Total cultivated lands which come under these villages damaged totally.		
	GP No- XI/1	The villages namely Doulatchak, Dikshageria and Khasbazar comes under GP No- XI/1 flooded totally by heavy rainfall.		
1. SI Ramesh		11) LALGARH PS Belatikri, Dhamro, Kanaipal,	Boita Sri Gopal Jr. High SchooL,	BLOCK - BINPUR-I
Saha, Mob No- 8170801636. 2. ASI Ajoy Lama, Mob No-	BELATIKRI GP	Amkala, Silapara, Chandrapur, Chitranga, Jhaparda, Dhanghori, Madanmohanpur, Kurchibonipal(D), Bhagabatichak(D).	Borkala Jr. High School, Barkala, Gohmidanga High School, Dharampur, Bamalsini Pry. School, Bamal, Chamitara Pry. School,	Source of drinking water :- Tube Well-
9434198763. 3. C-115 Dulal Ch. Mandal, Mob No- 9733231315. 4. C-1037 Tarun Kr. Das, Mob No- 9434111021.	NEPURA GP	Dhapahari, Nepura, Mirzapur, Chikurdanga, Lachipur, Papatpur, Shyamsundarpur, Laghata, Tentulara, Barkala, Uparbila, Khosa, Netarpal(D), Gursai(D), Berapal(D), Katuarpal(D), Sujuadhanpota(D), Saidhanpota(D), Daridanpota(D),	Chamitara, Lalgarh R.K.Vidyalaya, Lalgarh, Lalgarh saradamani Balika Vidyalaya, Lalgarh, Kantapahari V. Vidyapith, Sijua Pry. School, Sijua, Lachipur High School, Lachipur, Balarampur Pry. School, Balarampur, Guri pry. School,	(Working-585, Damage-108), River- 1(Tarapheni) <b>Emergency Medical</b> Service :- PDS Outlet-52, Post Office-23, Pry.

5. IC-2976 Juli GORU, MOD No.     Chartage. Johnang, Lakhmand, Pindrabon, Narendrapur, Dingla.     Pananani High School, Ranaran, Kadamhand, Pindrabon, Narendrapur, Dingla.     Health Centre-31, Clinit-45       BANGARH GP     Baglakhuli, Paynahia, Netali, BaNGARH GP     Baglakhuli, Paynahia, Netali, Baltikanga, Choto Panaka, Bartaka, Baubband, Goaldanga, Bartaka, Baubband, Goaldanga, Choto Ichargo Hanga, Choto Ichargo Hanga, GP No-02 (Nowgan)     Bhea.       1. SI Bajkumar (Chattopathay, Chattopathay, Bartaka, Bartaka, Paragun, Nethina, Bartaka, Bartaka, Bartaka, Bartaka, Choto Ichargo Hanga, Bartaka, Bartaka, Shuthar, Katarakangan, Tappin, Bartaka, Bartakangan, Tappin, Bartaka, B	DISASTER MANAGEMENT TEAM	NAME OF THE BLOCK/ ANCHAL NO & NAME	NAME OF THE VILLAGES OF FLOOD PRONE AREAS	SAFE EVACUATION PLACES	RESOURCE OF RELIEF SUPPLIES, EMERGENCY MEDICAL SERVICES, COMMUNICATION & PREVENTION OF EPIDEMICS.	
RAMGARH GP         Baghahului, Payrabila, Netai, Balghahului, Payrabila, Netai, Balghahului, Payrabila, Netai, Balghahului, Payrabila, Netai, Balghahului, Payrabila, Netai, Balghahului, Balira, Barta GP         Secondary school- 12         Secondary school- 12           Balghahului, Payrabila, Netai, Baltra GP         Bargapathului, Payrabila, Netai, Barta Barta, Baulabandi, Goaldang, Barta I, Jalicagal, Kimat Barkala, Balta, Jalicagal, Kimat Barkala, Balta, Jalicagal, Kimat Barkala, Barta Manato, Mob No- 96G71954389, 2. C 428 Subrata Das, Mob No- 96G7395439, 3. C 423 Subrata Mahato, Mob No- 9614292657, 4. C 1550         GP No-02 (Nowgan)         Bhua. Deheti, Kolanda, Kontipur, Matra Janko No- 9614292657, 4. C 1550         Bhua. Deheti, Kolanda, Kontipur, Mohar High School, C Polol, Tilantapara Barthemua, Molot. Polor 1 (Mohar)         Bhua. Deheti, Kolanda, Kontipur, Kontakangar, Tegheri, Mahato, Moh No- 9614292657, 4. C 1550         Bhua. Mohar High School, C Polol, Tilantapara Barthemua, Molot. Polor 4. Cuberghth, High School, Masargener, School, Tilantapara Barthemua, Molot. Polor 4. Cuberghth, Masargener, Dabkar, Kantakhali, Sulipur.         Bherua pry. School, Tilantapara Mohar High School, Coloreght High School, Masargener, School, Tilantapara Mohar High School, Coloreght High School, Masargener, School, Tilantapara Mohar High School, Coloreght High School, Masargener, Bodaresu Centre, Nowgan, Kharika High School, Masargener, Bodaresu School.         NIL           1. Si Uttam Charaborty, Mohar Kingh Koor, Karika Manata, Mohar Charaborty, Mohar Kingh Koor, Karika Mahato, Mohor 7972090636.         No such areas could be detected as fischor ker, Polar Bishnopur, Lokepith, Langalkanta, School.         Although there are no flood prone areas ander Sahooni (PS, Veti G Sahoni (Ps) Veti Masargener, Polar Mohar Bishnopur, N	Gorai, Mob No-	DHARAMPUR GP	Chamitara, Dainmari, Lakshmanpur, Kadamkhandi, Pindraboni,		Health Centre-33, Clinic-45 <b>Education</b> :- Pry. School-137,	
Image: Second						
BAITA GPBarattiliang, Choopaning, Barattiliang, Choopaning, Barattiliang, Choopaning, Barattiliang, Choopaning, Barattiliang, Choopaning, Barattiliang, Choopaning, Barata, B			Balighuma, Kloyatikri, Daintikri,		School-4, Higher Secondary School-	
1. Si Bujumar       GP No-02       Bhua.         (Asttopadhay, Mob No- 9967195489.       GP-No-06       Bhua.         2. C42 Souman       GP-No-06       Sundarpur, Andulia, Chaukuri, Kharika, Paraspur, Nedhua, Deulpota.       Bhemua pry. School, Tilantapara High School, OP Office Bhemua, Moharo, Mob Na- 996479505.       Bhemua pry. School, Tilantapara High School, Chevith High School, Manasgram Sivananda Vidyapith, ONGC Point, Bishnupur Hodar School, Manasgram School, Manasgram Sivananda Vidyapith, ONGC Point, Bishnupur Hodar School, Manasgram School, Manasgram School, Bishnupur Hodar School, Manasgram School, Manasgram School, Manasgram School, Manasgram High School, Chool School And Manasgram Hodar School, Manasgram High School, Manasgram Hodar School, Manasgram Hodar School, Manasgram Hodar School, Manasg		BAITA GP	Boropalasi, Chotopalasi, Bararathidanga, Choto Rathidanga, Barkala, Baulabandi, Goaldanga, Bara Ichhapur, Rashmandal, Balisira, Baita, Lalitapal, Kismat Barkala,		In waterways no. of boats-12, Bus-79, Traller-29,	
Chattopadhay, Mob No- 9607195489.       (Nowgan)       Bhua.         GP-Q4 (Dasagram)       Dehati, Kolanda, Koptipur, Raturatari.       Dehati, Kolanda, Koptipur, Raturatari.       Bemua pry. School, Tilantapara High School, Col, Uokepith High School, Kool,		I	12) SABANG PS			
9647105489.       GP-04 (basagram)       Casagram)       Casagr	Chattopadhay,	(Nowgan)				
3. C-433 Subrata Mahato, Mob No- 980947434. 5. C-1609 Pritamber Mandal, Mob No- 7797994094. 1. SI Uttam Chakraborty, Mob No- 9732165262. 2. ASI Kshor Kr. Pan, Mob No- 9647470014, 4. LC-2731 Sipra Mob No- 96547800636. Mob No- 96547800636.	2. C-82 Souman Das, Mob No-	GP No-06	Rautrabari. Sundarpur, Andulia, Chaulkuri, Kharika, Paraspur, Nedhua,	17 7 1		
Srimanta Mahato, Mob No- 980094734.       GP No-11 (Mohar)       Bishnupur, Lokepith, Langalkanta, Daspur, Nezibheri, Masampur, Jaganathchak, Murarichak, Shibchak.       centre, Nowgan, Kharika High School.         Pritamber Mandal, Mob No- 7797994094       GP No-13 (Bishnupur)       Bishnupur, Lokepith, Langalkanta, Daspur, Nezibheri, Masampur, Jaganathchak, Murarichak, Shibchak.       School.         To prevent any kind of epidemics and to provide emergency medical services to 2.ASI Kishor Kr. Pan, Mob No- 7872007007.       To prevent any kind of epidemics and to provide emergency medical services to alter this flood prone under Salboni PS.       To prevent any kind of epidemics and to provide emergency medical services to alter this PS, alt the Sub health centre of different areas and particularly the administration of Salboni Rural Hospital have already been communicating with the send. After communicating with the send. After communicating with the cencessary items for relieving the affected people dut to any kind of disaster.	3. C-423 Subrata Mahato, Mob No-	GP No10 (Bhemua)	Radhakantapur, Teghori, Nabarangapur, Dakshinbarh,	Mohar High School, Lokepith High School, Mansagram Sivananda Vidyapith, ONGC Point, Bishnupur	NIL	
9800947434. 5. C-1609 Pritamber Mandal, Mob No- 7797994094.Bishnupur, Lokepith, Langalkanta, Daspur, Nezibheri, Masampur, Jagannathchak, Murarichak, Shibchak.Image: Comparison of the second se	Srimanta Mahato,	GP No-11 (Mohar)		centre, Nowgan, Kharika High		
1. SI Uttam       To prevent any kind of epidemics and to provide emergency medical services to the public under this PS, all the Sub health centre of different areas and particularly the administration of Salboni Rx.         1. SI Uttam       Although there are no flood prone areas under Salboni PS, yet one building has been constructed near BDO office Salboni for the puppes of affected people due to any kind of disaster.         9647470014.       Alt-C-2731 Sipra Mahato, Mob No-967909131.         5. NVF-18120522       SNVF-18120522         Muruli Bej, Mob No-9547800636.       For prevent any kind of disaster.	9800947434. 5. C-1609 Pritamber Mandal, Mob No-		Daspur, Nezibheri, Masampur, Jagannathchak, Murarichak,	School.		
1. SI Uttam       To prevent any kind of epidemics and to provide emergency medical services to the public under this         1. SI Uttam       Chakraborty, Mob No-         9732165262.       Although there are no flood prone areas under Salboni PS, yet one building has been constructed near flood prone under Salboni PS.       Although there are no flood prone building has been constructed near flood prone under Salboni PS.         9647470014.       Alt.C-2731 Sipra       No such areas could be detected as flood prone under Salboni PS.         967320522       Muruli Bej, Mob No-9647800636.       No such areas to under Salboni PS.	7797994094.		13) SALBONI PS			
	Chakraborty, Mob No- 9732165262. 2. ASI Kishor Kr. Pan, Mob No- 7872007007. 3. C-Dipak Pahari, Mob No- 9647470014. 4.LC-2731 Sipra Mahato, Mob No- 9679099131. 5. NVF-18120522 Muruli Bej, Mob		No such areas could be detected as	areas under Salboni PS, yet one bulding has been constructed near BDO office Salboni for the purpose of affected people due to any kind	of epidemics and to provide emergency medical services to the public under this PS, all the Sub health centre of different areas and particularly the administration of Salboni Rural Hospital have already been communicated from this end. After communicating with the BDO, Salboni and BMOH Salboni, they confirmed by saying that if any emergency would arise in future then they will provide all the necessary items for relieving the affected people of	

DISASTER MANAGEMENT TEAM	MANAGEMENT BLOCK/ ANCHAL NAME OF THE VILLAGES OF FLOOD SAFE EVACUATION PLA		SAFE EVACUATION PLACES	RESOURCE OF RELIEF SUPPLIES, EMERGENCY MEDICAL SERVICES, COMMUNICATION & PREVENTION OF EPIDEMICS.
<ol> <li>SI Biswajit Mondal, Mob No- 9836396212.</li> <li>ASI Tushar Kanti Ghosh, Mob No-9733756076.</li> <li>C-488 Sukumar Maity, Mob No- 9434369397.</li> <li>LC-145 Rita Das, Mob No- 7872453711.</li> <li>Village Police(Anchal No- 3) Soumitra Das, Mob No- 7407580705.</li> </ol>		Dadra, Amilasai, Atanga, Uttar Domburkula, Haripura, Panasgang, Dakshin Dombourkula, Kulboni, Indra, Pabnia, Jareswarpur, Baghasty, Rangidas, Baradiha, Bari, Durgapur, Di-Baghasty & Tetulmori villages.	There is no such evacuation place but people may be shifted to - Jotikrishnapur MSK, Dadra Pry. School, Amilasai Pry. School, Ganasarisa PHC, Kulboni High School, Pabnia Pry. School, Jareswaepur Pry. School & Baghasty High School during emergency.	NIL
		15) PINGLA PS		
1. SI Gokul Ruidas, Mob No- 9732068779. 2. ASI Ram Narayan	Gobardhanpur GP	Gobardhanpur, Sitibinda, Ragpur, Saharda, Gangadaspur, Banamalinarh, Dandasira.	Gobordhanpuir Jaminibala Girl;s High school, Saharda Kalipada Vidyatan, Gobordhanpur Daman ch. Balika Vidyalaya, Harma purusottam Vidyatan	Preparedness to counter flood or drought situation mainly falls under
Chakraborty, Mob No- 9734373219. 3. C-753 Supriya Das, Mob No- 9732618597. 4. C-2748 Amit Mukharjee, Mob	Pundrui GP	Most of the villages are situated on the bank of river Chandia,Bakshi river. River dams of soil & clay. These two rivers are seasonal river & due to lower depth, during rainy season those caly made dams became most Vulnerable & often causes flood like situation.	Pindrui High School, Upalda High School.	Civil administration. Yet from Police point of view, we always became alert to extend out helping hand to local people, to make good
No-9679971096. 5. LC-2554 Purnima Mandi, Mob No- 7407455780.	Jalchak-I GOP	Beluria, Gangra, Purushattampur, bhatia, Naratha, Uttarbarh, Maligeria, Barisha.	Bagnabarh High Scvhool, Barisha Boy's School, Barisha Girl's School, Laxmipari High School.	communication with local people & other related Govt. Organizations.
		16) CHANDRAKONA F	>S	
<ol> <li>SI Bhaskar</li> <li>Debnath, Mob</li> <li>No-9332869109.</li> <li>SI Pinaki</li> <li>Sarkar, Mob No-</li> </ol>	Basanchhara No. 3 GP	Kalakari, Gopalpur, Narua, Jadupur, Bhalukkundu, Gangcha, Sripur, Akatkola, Jamdan, Bara-Akna, Chhotoakna, Karasia, Simla, Belgeria, Raska, Baikunthapur.	Barunighat High School, Jharul , Palaschabri High School, Bramhajharul High School, Palaschabri High School.	<ul> <li>(a) Relief supplies:</li> <li>Chandrakona Block</li> <li>1 and Block -2,</li> <li>Chandrakona P.S.</li> <li>(b) Medical services</li> </ul>
9007280473. 3. C-1701 Sudhir	Bhagabantapur -2 GP	Kalla, Khurshi, Barina, Kesedal, Kamarpur.	Kalla MSK, Khurshi Primary School.	: Khirpai Rural Hospital and
Mondal, Mob No- 9933799365. 4. NVF Vantu	Bandipur No. 1 G.P.	Bagpota, Palangpur, Kadamtala, Kharusha, Tenpur, Atghora, Srirampur.	Bagpota High School, Tenpur High School, Jhakra High School.	Chandrakona Rural Hospital, (c) Communication &
Mahato, Mob No- 8016136326. 5. LC-2140 Pampa	Bandipur -2 GP	Bhotakhali, Agrapara, Palasha, Uranchak, Gopalpur, Boxitala, Gangarampur, Damodarpur.	Pinglash High School, Dhanyagachhi High School, Kota Pry. School.	Prevention of epidemic : Chandrakona Block
Prachanda, Mob No-9933056013.	Bhagabantapur G.P. No. 1	Chaitanyapur, Sirsha, Dharampota, Pachami, Nityanandapur.	Chaitamyapur Jr. High School.	<ul> <li>– 1 and Block -2,</li> <li>Chandrakona P.S.</li> </ul>
4.00.011	Death 1 A 1 A	17) KGP (L) PS		
1. SI Sukhendu Samanta, Mob No-9732168989.	Barkola Anchal Lachmapur Anchal	Jinsahar, Bargain, Barkola Villages. Balihati, Uttar simla, Samudrapur, Munibgarh, Lachmapur.	Matkatpur B.ED College. Janardanpur High School.	
2. ASI Nandan Bhattacharjee, Mob No- 9732442193. 3. C-231 Subhas	Kaliara Anchal	Muksedpur, Kaliara, Abar- Munibgarh.	Telipukur & Harina High School.	Ambulance & Boat.

DISASTER MANAGEMENT TEAM	NAME OF THE BLOCK/ ANCHAL NO & NAME	NAME OF THE VILLAGES OF FLOOD PRONE AREAS	SAFE EVACUATION PLACES	RESOURCE OF RELIEF SUPPLIES, EMERGENCY MEDICAL SERVICES, COMMUNICATION & PREVENTION OF EPIDEMICS.
Samanta, Mob No-9732424251. 4. C-2536 Ranapratap Sing, Mob No- 9434654955. 5. JLC-921 Anita Thakur, Mob No- 9563263575.				
		18) KOTWALI PS	[	Special relief comp
1. PSI Khandaker Sofiuddin Ahmed, Mob No- 7076202307.2. ASI Jayanti Maity, Mob No- 9434883278.3. C- 98 Tufan Barman, Mob No- 9564168896.4. 1205 Dipak Das, Mob No- 9733830851.5.LC- 2928 Menaka Tudu, Mob No- 7699164741.6. LC-2201 Mamata Pakhira, Mob No- 9733841517.	Pathra GP NO -VIII	Balipota, Jagul, Sigua, Paljagul, Mahatabnagar, Ranipatna, Tellya, Palasial, Khaldangi, Chak Doulat, Kalinagar, Kankua, Raghunathpur, Udaypur, Gopinathpur, Belpatri, Dharampur.	It is found that the flood affected people of those villages used to take shelter on irrigation dam and also in school of the villages.	Special relief camp is set up at Medinipur Collectorate, BDO Office to rescue the flood affected people and to supply the relief. Besides that several organizations come forward to give relief to the flood affected people out of which the activity of Bharat Seva Shram Sangha, Ramkrishna Mission is remarkable in this effect.CMOH, Paschim Medinipur organized special medical team to the disaster persons and used to take all preventive measure to prevent the epidemic. Besides that public organization viz. Lions Club, Rotary Club and other voluntary organizations also take initiative to give medical aids to the distress persons as well as to prevent epidemic.Local Police Station also provide their help to the disaster persons from the beginning and also take all possible measures to rescue them and also for food and medical aids. Police also give any shorts of help to an emergent person.
		19) NARAYANGARH P	PS	
1. SI Anup Hembram, Mob No-9874600270. 2. ASI Chanchal Singha, Mob No-	Narayangarh GP	Anchal No-VI	Narayangarh High School, Narayangarh Balika Vidyapith	Relief Supplies with medical service & storage with drinking water at Gopinathpur high

DISASTER MANAGEMENT TEAM	NAME OF THE BLOCK/ ANCHAL NO & NAME	NAME OF THE VILLAGES OF FLOOD PRONE AREAS	SAFE EVACUATION PLACES	RESOURCE OF RELIEF SUPPLIES, EMERGENCY MEDICAL SERVICES, COMMUNICATION & PREVENTION OF EPIDEMICS.
9434819834. 3. C-1682 Gobinda Satick, Mob No- 9932311378. 4. NVF Roson Ali, Mob No- 5.LC-2669 Alpana Singh, Mob No- 8348475642.				school, from where it supply by boat at the time of flood. To prevent of epidemics need for proper medical aid and sufficient fresh drinking water.
0340473042.		20) GARHBETA PS		<b>I</b>
	Kadrauttarbil G.P	Sarsa, Mohanpur, Purusottampur, Nekarasole and Mulundachak.		
	Sandhipur G.P	Kaliakapur , Dewan, Barai, Raghunathpur , Laumara, Elna , Garhberia, Kishorpur, Rajballavpur, Brickbhanupur, Itachan, Chanrapur, Narsanpur, Chanralia,Pirasuli, Mohasabali, Dhannyasara, Bandarboni, Katrabali, Brahmanchawk, Sirsa, Sidpur and Jhapur.		
1.SI Omprakash Acharjee, Mob No-8017572978.	Baramura G.P	Baramura, Simulia, Kirrtanbar, Panchberia, Haripur, Sonadipa, Kundalgeria, Deulkundra, Satdeuli, Khamdiha, Majaria, Korui, Sanmura, Chandai, Manikpal, Arjunbard and Pindrasuli.		Emergency Medical service centre : -
2. ASI Manash Hati, Mob No-	Shyamnagar G.P	Hatimaran, Deuli, Bhadurpur, Bhadurganj, Rayan, Kamardanga, Sonajhora and Lokhatapol.		Garhbeta Rural Hospital.
9593713110. 3. C-1099 Biswajit Majumder, Mob	Dhadika G.P	Naraharipur, Krishnapur, Gopalpur, Tellya, Bellya, Malara & Samuibundh	Sandhipur High School, Sunmura High School, Shyamnagar High School, Dhadika High School, Nohari High School, Mayta High School, Ramsundar High School, Malbandi High School.	Essential commodities to be stocked by Food &
No-9474092518. 4. LC-1495 Riya Pramanik, Mob No-8017111299.	Agra GP	Saldangra, Vicknagar, Balarampur, Agra, Simlabada, Sarboni, Bandua, Raghunathpur, Simulia & Kurchidanga.		Supply Department :- Stock to be maintained by the
5. NVF-069245 Dulal Banerjee, Mob No- 9933728534.	Benachapra G.P	Thakuranitala, Indurdanga, Bhattagram, Metala, Keolara, Khunberia, Kantapal, Krishnagar, Teliboni, Mayta, Bhimpur & Benachapra.		dealer of Medinipur Sadar & Keshpur Block.
	Amkopa G.P	Amkopa, Nepura & Manglapur.		
	Amlagora G.P	Amlagora, Gangra, Nugidhan, Kadaboni, Metaibari, Sanpur, Bhulkachal, Barapacharol, Kayta, Khamberia & Choto Pacharole.		
	Garanga G.P	Telipara, Moldanga, Golahat, Baranda, Teliberia, Hingisole, Patpur, Kankrasole, Tasargeria, Parkhanda, Darji & Nalbana.		
	Garhbeta G.P	Bagdoba, Gangani.	4	
	Kharkushma G.P	Mathuri, Lodha, Baladghata, Gopalpur, Birajpur, Manglapota, Kharkushma.		

SL. NoName of the OfficerRankLandline NumberMob Numl1Dr. Badana Varun Chandra Sekhar, IPSSupdt. of Police, Paschim Medinipur03222-275609 (O) 03222-275608 (R)9735632Shri Amitabha Maiti, IPSAddl SP (HQ), Paschim Medinipur03222-2635289474833Shri Abhisekh Gupta, IPSAddl. SP (Kharagpur), Paschim Medinipur03222-225413943401 7407004Shri Kartick Ch. MandalSDPO-Kharagpur, Paschim Medinipur03222-2559737407005Shri Atish BiswasDySP(Oprns), Paschim Medinipur03222-263526983045 8373046Vacant - Charge DySP(Admn)DySP(D&T), Paschim Medinipur03222-273893740700	CUG No.           1ber         CUG No.           33599         9083269500           32833         9083269502           10102         9083269501           00555         9083269503           58891         9083269504           44444         9083269505           16216         9083269507
1Dr. Badana Varun Chandra Sekhar, IPSPaschim Medinipur03222-275608 (R)9/35632Shri Amitabha Maiti, IPSAddl SP (HQ), Paschim Medinipur03222-2635289474833Shri Abhisekh Gupta, IPSAddl. SP (Kharagpur), Paschim Medinipur03222-225413943401 7407004Shri Kartick Ch. MandalSDPO-Kharagpur, Paschim Medinipur03222-255973740700 7407005Shri Atish BiswasDySP(Oprns), Paschim Medinipur03222-263526983045 8373046Vacant - Charge DySP(Admn)DySP(D&T), Paschim Medinipur03222-27389303222-273893	32833       9083269502         10102       9083269501         00555       9083269503         58891       9083269504         44444       9083269505         16216       9083269507
2Shri Amitabha Maiti, IPSPaschim Medinipur03222-2635289474833Shri Abhisekh Gupta, IPSAddl. SP (Kharagpur), Paschim Medinipur03222-225413943401 7407004Shri Kartick Ch. MandalSDPO-Kharagpur, Paschim Medinipur03222-2559737407005Shri Atish BiswasDySP(Oprns), Paschim Medinipur03222-263526983045 8373046Vacant - Charge DySP(Admn)DySP(D&T), Paschim Medinipur03222-273893	10102 00555         9083269501           00666         9083269503           58891 44444         9083269504           9083269505         9083269505           16216         9083269507
3Shri Abhisekn Gupta, IPSPaschim Medinipur03222-2254137407004Shri Kartick Ch. MandalSDPO-Kharagpur, Paschim Medinipur03222-2559737407005Shri Atish BiswasDySP(Oprns), Paschim Medinipur03222-263526983045 8373046Vacant - Charge DySP(Admn)DySP(D&T), Paschim Medinipur03222-273893	00555         9083269501           00666         9083269503           58891         9083269504           44444         9083269505           16216         9083269507
4     Shri Kartick Ch. Mandal     Paschim Medinipur     03222-255973     740700       5     Shri Atish Biswas     DySP(Oprns), Paschim Medinipur     03222-263526     983045       6     Vacant - Charge DySP(Admn)     DySP(D&T), Paschim Medinipur     03222-273893     983045	58891         9083269504           44444         9083269505           16216         9083269507
5     Shri Atish Biswas     Paschim Medinipur     03222-263526     837304       6     Vacant - Charge DySP(Admn)     DySP(D&T), Paschim Medinipur     03222-273893	44444         9083269504           9083269505         9083269505           16216         9083269507
6 Vacant - Charge DysP(Admn) Paschim Medinipur 03222-273893	16216 9083269507
DvSP(Admn)	
7     Shri Harekrishna Haldar     Dysh (Admin), Paschim Medinipur     03222-271318     779721	80336 9083269506
8Shri Parag GhoshDySP(Crime), Paschim Medinipur03222-271318754898	
9Shri Biraj Kr. KarmakarDySP(Traffic), Paschim Medinipur03222 - 276943947576	
10Shri Tarak Nath KaratiDySP(DIB), Paschim Medinipur03222-263525967475 964703	0023360500
11Shri Shankar Prashad BiswasDySP(DEB), Paschim Medinipur03222-267142900773	38283 9083269510
12Shri Debiprasad ChatterjeeDySP(AP), Paschim MedinipurExtn. 244814560	01758 9083269511
13Shri Kailashpati MahatoRI, Paschim Medinipur03222-266212811660	04461 9083269550
14Shri Santanu SenguptaHA Police Office03222-263529943412	28744 9083265790
15         Shri Subrata Kr. Barik         CI, Kharagpur         03222-225972         964748 943412	
16         Shri Bibhas Ch. Mondal         Cl, Sadar         03227-283253         890071           973419	9083269513
17         Shri Subhankar Dey         CI, Ghatal         03225-255075         779721           943411	19184 9083269514
18         Shri Asit Samanta         CI Debra         03222-244177         973580	01062 9083269515
19         Shri Subhas Ch. Mahanti         Cl Belda         03229-255273         964718	88539 9083269516
20         Shri Ram Prasad Roy         CI Keshpur         03222-275125 03222-275126         947469	
21   Vacant   Sr. Adj. HG   Ext. 248	9083265797
22Shri Pramisish ChattarajI/C Dantan PS03229-253236956484	
23         MD. Julfikkar Molla         I/C Keshiary PS         03229-252218         869764	43921 9083269519
24         Shri Md. Omar Farooke         I/C Kharagpur (T) PS         03222-255967 03222-255969         740709 987431	10919 9083269520
25         Shri Biswajit Saha         I/C Kotwali PS         03222-275716         973524	
26         Shri Md. Ajam Ali         I/C Salboni PS         03227-285228         947444           954735	9083269522
27         Shri Arun Khan         I/C Lalgarh PS         03221-263202         943437           03222-263250         973272	25787 9083269523
28         Shri Sumahon Roy Choudhury         I/C Goaltore PS         03227-288235         943446         943346         959326	60225 9083269524
29         SI Sukdeb Maity         O/C Garhbeta PS         03227-265028         943493 779720	00171 9083269525
30         SI Sudip Ghosal         O/C Chandrakona PS         03225-266250         800191	10190 9083269526

# MOBILE NUMBER AND LAND LINE TELEPHONE OF POLICE OFFICERS AND POLICE STATIONS IN PASCHIM MEDINIPUR DISTRICT

31	SI Chitta Paul	O/C Ghatal PS	03225-255021	9836234925	9083269527
32	SI Pranab Kr. Senapati	O/C Daspur PS	03225-254239	9932280852	9083269528
52			03223-234239	8170037530	9083209328
33	SI Hasanuzzaman Mollah	O/C Keshpur PS	03227-250233	8334962288	9083269529
34	SI Amit Mukherjee	O/C Anandapur PS	03227-252100		9083269530
35	SI Hirak Biswas	O/C Kharagpur (L) PS	03222-227841	9433237556 9051053207	9083269531
36	SI Arun Lohar	O/C Narayangarh PS	03229-258238	9836700890 8001329670	9083269532
37	SI Raj Sekher Pain	O/C Belda PS	03229-255240	9874759807	9083269533
38	SI Amit Adhikary	O/C Pingla PS	03222-238546	9679370696 9735266099	9083269534
39	SI Nanigopal Dutta	O/C Sabang PS	03222-249201	9834036555	9083269535
40	SI Biswaranjan Banerjee	O/C Debra PS	03222-244246	9434454554 8001018389	9083269536
41	Shri Swarup Basak	I/C Mohanpur PS	03220-232233	9732689278	9083269537
42	SI Subhasish Dutta	I-C Jorageria P.P.	03229-259263	9647906404 9475074337	9083269540
43	SI Pradip Rath	I-C Sadatpur P.P.	03222-233240	9674754968	9083269541
44	SI Surya Sekhar Ghosh	IC IIT Hijali TOP	03222-27734	9830894442	9083269542
45	SI Tarun Dey	I-C Kalaikunda B/H	03222-232266	9434205993 9735537723	9083269543
46	SI Tarun Hazra	I-C Nimpura TOP		9083265847	9083269547
47	SI Partha Sarathi Dey	I-C Pirakata P.P.	03222-284587	9851424384	9083269544
48	SI Prithis Roy	I-C Ramgarh P.P.	03227-256352	9635679686 7872191714	9083269545
49	SI Ramasish Singh	IC Chandrakona Road	03227-282253	9775500050	9083269546
50	LSI Kabita Das	OC SOG Cell	03222-274101	9476169472	9083265825
51	SI Tushar Kanti Paria	OC DCRB	03222 - 268307	9434364844	9083265826
52	SI Soumin Chakraborty	OC Computer Cell	03222 - 271092	7407078647	9083265827
53	SI Baburam Kar	OC DCR	03222-267983	7407097766 9434507677	9083269554
54	ASI Anup Bhattacharya	RO Welfare, Pas. MDP	03222-273893	9732148364	9083265829
55	SI Aniruddha Sahoo	RO, Paschim Medinipur	03222-273893	9647163489	9083269551
56	LSI Arpita Saha	OC Women PS Kotwali	03222-267917	8017170026	9083269538
57	LSI Prativa Halder	OC Women PS KGP	03222-255967	8373092072	9083269539
58	Sk. Moazzem Hossain	DIO - I	03222-268590	9434119060	9083269552
59	Vacant	DIO - II	03222-268590		9083265834
60	SI Animesh Panda	MTO	Extn. 241	9475818654	9083269553
61	SI Sandip Biswas	OC-Traffic, Midnapur		9830674654	9083269548
62	SI Swarup Mukherjee	OC-Traffic, Kharagpur	<b>-</b>	5051887421	9083269549
63	Prasanta Barua	PA to SP	Extn. 209	9474724274	9083265836
64	Shri Bablu Neogi	Accountant	Extn. 214	9732737141	9083265837
65	ASI Gadadhar Ghosal	Reader to SP	Extn. 212	9775588463	9083265838
66	Mounabrata Dutta	PA to Addl. SP )HQ)	Extn. 204	9932598085	9083265839
67	SI Anil Ghosh	RO (HC)	03222-273893	9434440847	9083265840
68	Tapas Das	RO (Leave)	03222-273893	9474620083	9083265841
69	SI Shyamalendu Bhattacharya	RO (Proceeding)	03222-273893	9433616681	9083265842
70	Sougata Bera	OEBC	03222-263529	9635444479	9083265843
L	EPADA (FOI EX	n.) :: 03222-275125, 27512	.0, 201293, 201290.		

#### 6.11 ACTION PLAN OF FPI & HORTICULTURE DEPARTMENT

Paschim Medinipur District is rich in Horticultural crops. All types of Horticultural crop are grown in this district. Product of Horticulture is prime source of our food chain and this district produces most of the crops like-Vegetables mainly grown in Garghbeta-I, II & III, Daspur-I & II, Gopiballavpur-I, Kharagpur-I, Salboni, Keshpur & Keshiary Block, Flowers- mainly grown in Debra, Daspur-I & II, Khargpur-I & II, Sabang, Pingla, Narayangarh, Gopiballavpur-I, Fruits- mainly grown in Garhbeta-I, Garhbeta-II, Garhbeta-III, Jhargram, Kharagpur-II etc. Spices- most of the block of this district, Cashewnut-in Garghbeta-I, II & III, Jhargram, Salboni, Nayagram, Gopiballavpur-I, Jamboni, Binpur-I, Sankrail etc.

Paschim Medinipur District ranks 1st position in Cashewnut Production in this state. Betel vine is another economical crop in this district.

This district comprises of Head Quarter Office at Midnapore, 2 Nos. Sub-Divisional offices at Jhargram and Kharagpur & 12 nos. field Consultant posted at blocks.

Vegetables and Flowers are remunerative crop and cultivation of these crops helps up-liftment of economic status in a short period. So, Horticultural planning is made in such a way by which the adversed situation affected by flood and drought can be combated.

#### To overcome the adverse effect of Flood:

- 1. Seed showing of leafy vegetable for immediate harvesting like- Amaranthus, Palak, Radish, coriander, Methi etc.
- 2. Other short duration direct showing crops like Cowpea, Ridge Gourd, Pumpkin, Cucumber, Bottle Gourd etc. are suitable after flood.
- 3. In heavy flood affected saline area Beet Root, Ridge Gourd and Beans crops are suitable for cultivation.
- 4. After flood clay deposited soil are suitable for vegetable cultivation and deposited sand will be removed by means of manually or mechanically.

#### To overcome the adverse effect of Drought:

- 1. Digging of water Harvesting Structure like Ponds, Tube well and other irrigation sources.
- 2. Inspiring for installation of drip irrigation for all horticultural crops.
- 3. Plantation of Dry land Horticultural Crop like-Cashew, Ber etc.

4. Providing mulching to the base of the crop by means of organic or inorganic.

#### Action to be taken by the farmers in Flood:

- 1. Crops are grown in furrow and ridge bed method.
- 2. Well drainage system throughout the plot.
- 3. Seedling production in raise bed protected by polythene for rain water.
- 4. After flood immediate application of fungicide to the crop.
- 5. Seeds are sowing in line in nursery and maintain proper spacing to avoid rottening of the crop.
- 6. In saline belt only use saline resistant crop like-Beet Root, Ridge gourd, Beans, Cowpea etc.

#### Action to be taken by the farmers in Drought:

- 1. Planning for less water requirement crop.
- 2. Planting of crop with enough organic matter with poly mulching.
- 3. Sprinkler or Drip irrigation method is most suitable for drought prone area.
- 4. In drought prone area shade nets are beneficial for vegetable and flower production.

# Measure to be taken by F.P.I.& Horticulture Department in Flood:

# 1. Distribution of Vegetable Seed Kit:

# KIT-I:

SL No.	Name of the Vegetable Seeds	Quantity
1	Amaranthus	100g
2	Beans	500 g
3	Brinjal	10 g
4	Beet	250g
5	Knolkhol	50 g
6	Carbendazim	250 g
7	Neem based Insecticide	250 ml

#### KIT-II:

SL No.	Name of the Vegetable Seeds	Quantity
1	Coriander	100g
2	Carrot	500 g
3	Brinjal	10 g
4	Radish	250g
5	Okra	100 g
6	Carbendazim	250 g
7	Neem based Insecticide	250 g

# 2. Distribution of Flower Kit:

# KIT-I1I:

SL No.	Name of the Ingredient	Quantity
1	Neem Cake	10 kg
2	Difenokonazole+ Azoxystrobin	100 ml
3	Biological Insecticide	1 kit

# 3. Distribution of Betel vine Kit:

KIT-IV:

SL No.	Name of the Ingredient	Quantity
1	Neem Cake	10 kg
2	Carbendazim + Mancozeb	250 g
3	Neem based Insecticide	250 ml

# Total nos. kit:

SL No.	Name of crop	Quantity
1	Vegetable	50,000 nos. kit
2	Flower	10,000 nos. kit
3	Betel vine	3,000 nos. kit

#### 6.12 ACTION PLAN OF HEALTH DEPARTMENT

SI No	Name of Affected Block	Number of affected GP	Number of affected	health establishments likely to be affected				
NO	Affected Block	anected GP	population	RH	BPHC	PHC	SC	
1	Keshpur	11	2,58,019	0	0	1	12	
2	Mid sadar	5	1,19,082	0	0	1	5	
3	KGP I	2	68,121	0	0	0	0	
4	KGP II	2	49,125	0	0	0	0	
5	Keshiary	5	20,296	0	0	0	4	
6	Narayangarh	8	1,72,132	0	0	0	15	
7	Dantan I	4	75,225	0	0	1	12	
8	Dantan II	2	46,571	0	0	0	0	
9	Mohonpur	1	21,950	0	0	0	1	
10	Debra	9	3,73,442	0	0	1	6	
11	Sabang	13	2,76,018	0	0	1	21	
12	Daspur I	6	1,82,231	0	0	0	8	
13	Daspur II	6	1,09,465	0	0	1	34	
14	Ghatal	12	2,17,209	0	0	1	28	
15	СКІ	4	75,668	0	0	0	8	
16	CK II	5	7,247	0	0	0	8	
17	Ghatal Muni	13 ward	38,000	0	0	0	0	
	Total	113	21,09,801	0	0	5	111	

#### a) Name of affected blocks with health establishments based on last 5 years data

#### b) Affected PHCs and SCs

- $\acute{E}$  Midnapore Sadar PHC Pathra, SC Pachra, Bajpara, Gobindapur, Harishpur, Hatihalka.
- É Keshpur PHC Dhalhara, SC Gopinathpur, Debageria, Biswanathpur, Chotoposa, Naldihi, Satenga, Jhentla, Dhalhara, Kanchantala, Ghoshpur, Digha, Basanchawk.
- $\acute{E}$  Keshiary SC Bagasty, Nochipur, Bhasra, Baglata.
- É Narayangarh SC- Raipur, Gonua, Kesbasan, Metai, Kashipur, Markunda, Turanga, Purusotympur, Bansarisha, Bakrabad, Khalina, Akanda, Kasba, Handiaghat, Bahurupa.
- É Dantan I PHC Rajnagar, SC Antri, Rajnagar, Malijamuna, Charda, Katapadi, Palsondapur, Tararui, Jamua, Panitunia, Sonakonia, Bhabanipur, Barabagra.
- É Mohonpur SC Keoutkhalisa
- $\acute{\rm E}$  Debra PHC Trilochanpur, SC Bhawanipur, Shyamnagar, Bharatpur, Sinua, Satyapur, Haridrapath.

- É Sabang PHC Kharika, SC Debang, Uchitpur, Jhalkapur, Danrah, Kanisole, Madkatpur, Khepan, Kelyapur, Harihat, Ruinan, Nimkimahar, Debrajpur, Jagannathchawk, Lakepith, Anbigeria, Kilantapara.
- É Daspur I SC Dubarjpur, Narajole, Kantadarja, Kalyanpur, Supa pursuri, Maharajpur, Dharmasagar, Makrampur, Brahamanbasam, Radhanagar, Sekendary, Basantapur, Biharichawk, Gopidaspur, Hossenpur.
- É Daspur II PHC Chaipat, SC Kamalpur, Ramkrishnapur, Jotghanashyampur (East & West).
- É Ghatal PHC Khasbarh, SC Monsuka, Dirghagram, Rathipur, Silarajnagar, Chaksadi, Maharajpur, Kuthikonapur, Panna, Joynagar, Sripur, Jalsara, Birsingha, Radhanagar, Dandipur, Natuk.

SI No	Name of Affected	Name of affected GP	Number of affected	Health establishments likely to be affected			
NO	Block population		RH	ВРНС	РНС	SC	
		Golar	26069				
		Mugbasan	27271				
		Sahaspur	27265				
		Amrakuchi	23589				
		Anandapur	23173				
1.	Keshpur	Keshpur	23045				
		Kalagram	20556				
		Sarisakola	23831				
		Dhalhara	19728			1	
		Jhetla	21281				
		Enayatpur	22211				
	Total	11 Nos	258019				
		Panchkuri GP-6/2	21571				
		Pathra GP-8	25656			1	
2.	Midnapore Sadar	Banpura GP-7	23192				
		Siromoni GP-5	28079				
		Monidaha GP-3	20584				
	Total	5 Nos	119082				
		Satma	11119				
		Amarda	10596				
3	Gopiballavpur I	Sasra	16937				
		Gopiballavpur	16973				
		Alampur	13621				

c) Name of affected blocks with health establishments based on last 5 years data

	Total	5 Nos	69243	
		Chorchita GP-1	11553	
		Kharbandi	12627	
4.	Gopiballavpur II	Beliabera	19122	
		Petbindi GP-7	20500	
		Kuliara GP-4	13740	
	Total	5 Nos	77542	
		Dhanghori-1	9708	
		Rogra-2	13615	
		Andharia-3	9606	
_		Rohini-4	18289	
5.	Sankrail	Chhatri-5	10734	
		Pathra-6	11800	
		Kudmoria-7	9209	
		Laudaha-9	10756	
	Total	8 Nos	93717	
	Nayagram	Patina	9500	
		Barakhakri	12042	
6.		Malam	10639	
		Nayagram	11846	
		Jamirapal	9269	
	Total	5 Nos	53296	
1		Kalaikunda GP-IV	34188	
7.	Kharagpur I	Borkola GP-VII	33933	
	Total	2 Nos	68121	
0	Khowe are well	3 No Lachmanpur	31605	
8.	Kharagpur II	5 /1 Kaliara	17520	
	Total	2 Nos	49125	
0	Keckiew	Baghasty	19552	
9.	Keshiary	Nachipur	18693	
	Total	2 Nos	38245	
10	Narayancarh	Khurshi GP-14	37145	
10.	Narayangarh	Kushbasan	19090	

		Hemchandra	20852	
		Turanga	20197	
		Narayangarh	20389	
		Kashipur GP-7	23434	
		Bakhrabad GP-13	17103	
		11 No GP	13922	
	Total	8 Nos	172132	
		GP1 (Alikosha)	15089	
11.	Dantan I	GP2 (Tararui)	21450	
11.	Dantan i	GP5 (Angua)	17724	
		GP9 (Dantan 11/9)	20963	
	Total	4 Nos	75225	
12	Denter II	Shyamsundarpur	20844	
12.	Dantan II	Sabra maktab	25727	
	Total	2 Nos	46571	
13.	Bagda Mohonpur	Siyalsai GP-2	21950	
		1 no Bhabanipur	42444	
	Debra	2 no Bharatpur	42047	
		3 no Satyapur	47760	
		7 no Malighati	38488	
14.		8 no Golgram	46947	
		9 no Lowada	48960	
		6 no Jalibanda	51537	
		10/1 Duan	26157	
		10/2 Duan	29103	
	Total	9 Nos	373442	
		1no. Debhog	2308	
		2no. Malpar	17656	
		3no Danrra	22235	
15	Sabong	4no Dasgram	17990	
		5no Sartta	18923	
		6no Chaulkuri	17116	
		7no Narayanbarh	19912	
		- ,	-	

8no Sabong         24747         1           9no Balpai         20157         1           10no Bhemua         20435         1           11no Mohar         27152         1           12no Bural         20654         1           13no Bishnupur         25333         1           13no Bishnupur         25333         1           16.         Narajole         31779         1           Rajnagar         28890         1         1           16.         Narajole         31640         1           Sarberia I         28551         1         1           Sarberia II         32159         1         1           170tal         6 Nos         182231         1	
$\begin{tabular}{ c c c c c c c } \hline & & & & & & & & & & & & & & & & & & $	
$ \begin{array}{c c c c c c c c c c c c c c c c c c c $	
$ \begin{array}{c c c c c c c c c c c c c c c c c c c $	
$ \begin{array}{c c c c c c c c c c c c c c c c c c c $	
Total       13 nos       276018       I       I         Narajole       31779       I       I       I         Narajole       31779       I       I       I         Rajnagar       28890       I       I       I         Nandanpur I       31640       I       I       I         Nandanpur II       29212       I       I       I         Sarberia I       28551       I       I       I         Sarberia II       32159       I       I       I	
$ \begin{array}{c c c c c c c c c c c c c c c c c c c $	
Image: Here         Rajnagar         28890         Image: Here         Im	
16.         Daspur-I         Nandanpur I         31640         Image: Constraint of the state of the s	
16.     Daspur-I     Nandanpur II     29212     Image: Constant of the second seco	
Nandanpur II         29212         Image: Constraint of the state of	
Sarberia II         32159         Image: Constraint of the second of the	
Total         6 Nos         182231	
2no Kamalpur 19484	
3no Ranichwak 11264	
6no Benai 18154	
17. Daspur-II 10no Palaspai 14501	
13no Jotghanashyam 23452	
14no Dudhkumra 22610	
Total         6 Nos         109465	
Sultanpur(1no)         23229	
Dirghagram (3no) 16491	
Mansuka2 (4no) 11329	
Birsingha (5no) 25331	
Mohonpur(6no) 30830	
Dewanchak1 (7no) 17717	
18. Ghatal Dewanchak2 (8no) 16394	
Ajabnagar1(9 No) 17728	
Ajabnagar2 (10no) 15585	
Manoharpur1(11no) 1559	
Manoharpur2(11no) 13855	
Irpala 13161	

Total		12 Nos	217209		
		Mohanpur-I (5No)	13236		
10	Chandrakona-I	Mohanpur-II (6No)	13884		
19.	Chandrakona-i	3no Mangrul	22128		
		4no Mainikundu	26420		
	Total	4 Nos	75668		
20	20 Chandrakona-II 5 Nos		10590		8
21	Ghatal Muni	13 Ward	38000		4

# Substitute place planned for health establishments likely to be affected

SI No	Name of the Health establishment likely to be affected	Type of Health facility (DH/SD/SG/ RH/BPHC/ PHC	Alternative place where service delivery is planned to be shifted
1.	Dhalhara (Keshpur)	РНС	Dhalhara High School
2.	Pathra (Midnapur Sadar)	РНС	Panchayat office Pathra
3.	Barakalankai PHC Narayangarh	РНС	Panchayat office Barakalankai
4.	Sabra (Dantan II)	РНС	Sabra High School
5.	Sonkhali (Daspur II)	врнс	Soyla Primary School
6.	Khukurdaha (Daspur II)	РНС	Khukurdaha village
7.	Chaipat (Daspur II)	РНС	Uttarbarh Primary School
8	Nishintapur (Daspur II)	РНС	Nischintapur Village

# **Communication (District Level)**

Activity	Name of Nodal Office	Mobile No	Alternate responsible officer (in absence of Nodal Officer)	Mobile No
Overall	СМОН	03222-275695 9434134956	Dy. CMOH - I	
Reporting	Dy. CMOH II	03222-275854 9434205359	Dy. CMOH - I	
Logistics (Drugs)	Dy. CMOH I	03222-273204 9775072018	Dy. CMOH - II	
Logistics (Transport)	Dy. CMOH I & RHTO	9775072018 9434318627	Dy. CMOH - I	
Intersectoral coordination	СМОН		Dy. CMOH - II	
Media Management	СМОН		Nominated by CMOH	

	Names of houar officers				
	SD / SG Hospital	Name of Supdt	Mobile number		
3.	Ghatal SDH	Dr. Kunal Mukhopadhyay	9434028750		
4.	Kharagpur SDH	Dr. Krishnendu Mukherjee	8145528299		
	Sub division	Name of ACMOH	Mobile number		
5.	Ghatal Sub division	Dr. Kunal Mukhopadhyay	9434028750		
6.	Sadar Sub division	Dr. Tarapada Dhal	8967225181		
7.	Kharagpur Sub division	Dr. Debasish Pal	9434414761		

# Names of nodal officers

# 6.13 ACTION PLAN OF PUBLIC HEALTH ENGINEERING (CIVIL & MECHANICAL DIVISION)

THE FOLLOWING MEASURES ARE USED TO BE TAKEN BY P.H.E.D. (CIVIL & MECHANICAL) IN THE DISTRICT OF PASCHIM MEDINIPUR IN THE LIGHT OF DISASTER MANAGEMENT FOR THE ENSUING FLOOD / DRAUGHT LIKE SITUATION IF REQUIRED.

- 1) THERE IS A MOBILE TREATMENT UNIT (M.T.U.) (HAVING CAPACITY TO PRODUCE 350 ML. AND 500 ML. WATER POUCHES @ 4000 NOS. PER HOUR) UNDER CONTROL OF THE EXECUTIVE ENGINEER, MIDNAPORE MECHANICAL DIVISION, PHE DTE. WHERE FROM WATER POUCHES CAN BE SUPPLIED AS PER REQUIREMENT THROUGHOUT THIS DISTRICT DURING THE TIME OF DRAUGHT / FLOOD PRONE AFFECTED AREAS.
- 2) SINKING OF NEW INDIA MARK-II TUBE WELLS AT DIFFERENT DRAUGHT LIKE SITUATION / FLOOD AFFECTED AREAS ARE TO TAKEN UP.
- 3) REPAIRING OF TUBE WELLS IN DRAUGHT LIKE SITUATION / FLOOD AFFECTED AREAS ARE TO BE TAKEN UP IN EXIGENCY CASE AS BECAUSE USUALLY IT IS TAKEN UP FROM BLOCK CONCERNED.
- 4) DISINFECTION OF TUBE WELLS IN DRAUGHT LIKE SITUATION / FLOOD AFFECTED AREAS DURING AND AFTER RETARDATION OF FLOOD / CONTAMINATED WATER IN CONSULTATION WITH THE CONCERNED B.D.O. AND THE S.D.O. IS TO BE MADE.
- 5) RESTORATION WORK OF DAMAGED / WASHED OUT PIPELINES OF EXISTING PIPE WATER SUPPLY SCHEMES (IN CASE OF FLOOD) AND INCREASING OF THE TIME OF PUMPING HOURS IN CASE OF DRAUGHT IS TO BE TAKEN UP.
- 6) SUPPLY OF WATER BY TRUCK / VEHICLE MOUNTED WATER TANK AT DIFFERENT VULNERABLE / WATER SCARCITY AREAS AS DESIRED BY DISTRICT ADMINISTRATION IS TO BE TAKEN UP.
- 7) OPENING OF CONTROL ROOM AT DIVISIONAL HEADQUARTER AS PER DIRECTION OF DEPARTMENTAL HIGHER AUTHORITY IS TO BE TAKEN UP.

IN THIS REGARD, THUS ACTIVE PARTICIPATION IS FOLLOWED BY THESE LIAISON OFFICERS IN THIS DISTRICT AS WELL AS SUB-DIVISIONAL HEADQUARTER. THE NAME OF OFFICIALS ALONG WITH MOBILE NO. ARE AS UNDER-

NAME & ADDRESS OF OFFICE	NAME OF LIAISON OFFICIALS
A) DISTRICT HEADQUARTER / MIDNAPORE SADAR	I) SRI SIB SUNDAR CHAKRABORTY, ASSISTANT
SUB-DIVISION NARAMPUR PHE COMPLEX (GROUND FLOOR),	ENGINEER, MIDNAPORE SADAR SUB-DIVISION, PHE DTE.
SARATPALLY, MIDNAPORE, PASCHIM	MOBILE NO. 9007707299

MEDINIPUR, PIN. – 721101.	II) MD. ABID, S.A.E.
	MIDNAPORE SADAR SUB-DIVISION, PHE DTE.
	MOBILE NO. 9434119345
	I) SRI CHANDAN SHARMA, ASSISTANT ENGINEER,
	GHATAL SUB-DIVISION, PHE DTE.
B) GHATAL SUB-DIVISION	MOBILE NO. 8967328632
KONNAGARH, GHATAL, PASCHIM MEDINIPUR.	II) SRI SUJIT KUMAR MAITY, S.A.E,
	GHATAL SUB-DIVISION, PHE DTE.
	MOBILE NO. 9732597683
	I) SRI SHYAMAL KUMAR BARIK, ASSISTANT ENGINEER,
	KHARAGPUR SUB-DIVISION, PHE DTE.
C) KHARAGPUR SUB-DIVISION	MOBILE NO. 9800809163
INDA, KHARAGPUR, PASCHIM MEDINIPUR.	II) SRI BISWADIP BHATTACHARYA, S.A.E,
	KHARAGPUR SUB-DIVISION, PHE DTE.
	MOBILE NO. 9434128453
	I) SRI SUBIR KUMAR GHOSH, ASSISTANT ENGINEER,
	JHARGRAM SUB-DIVISION, PHE DTE.
D) JHARGRAM SUB-DIVISION RAGHUNATHPUR, JHARGRAM,	MOBILE NO. 9732550649
PASCHIM MEDINIPUR	II) SRI ANJAN KUMAR SINGHA DEB, S.A.E,
	JHARGRAM SUB-DIVISION, PHE DTE.
	MOBILE NO. 9475254525

#### 6.14 ACTION PLAN OF ANIMAL RESOURCE DEVELOPMENT DEPARTMENT

#### A) IDENTIFICATION OF AREA:

On the basis of past experience and geographical location as many as 21 No. Blocks, in four Sectors have been identified as flood prone areas and 8 Blocks as draught prone area in Paschim Medinipore.

#### FLOOD PRONE AREA

MIDNAPORE (SUB-DIVISION)	:	
1. Midnapore Sector		1) Midnapur(Sadar), 2) Keshpur, 3) Garhbeta-I, 4) Salboni, 5)
		Garheta-II, 6) Garhbeta-III
KHARAGPUR (SUB-DIVISION)	:	
2. Debra Sector	:	1) Debra, 2) Pingla, 3) Sabong, 4) Kharagpur-II
3. Narayangarh Sector	:	1) Narayangarh, 2) Dantan-I, 3) Keshiary, 4) Kharagpur-I, 5)
		Mohanpur, 6) Dantan-II
GHATAL (SUB-DIVISION)	:	
4. Ghatal Sector	:	1) Ghatal, 2) Chandrakona-I, 3) Chandrakona-II
		4) Daspur-I, 5) Daspur-II
DRAUGHT PRONE AREA	:	
JHARGRAM (SUB-DIVISION)	:	
Jhargram Sector	:	1) Jhargram, 2) Jamboni, 3) Binpur-II, 4) Gopiballavpur-I, 5)
		Gopiballavpur-II, 6) Nayagram, 7) Sankrail, 8) Binpur-I

#### **B. CONTROL ROOM :**

Like previous year, disaster control room will be set up in different levels, the District Head Quarter, Sector and Block Head Quarters. The control room will be opened when required/as per instruction of district authority.

The following officers will remain In-Charge of the control room at different levels.

#### DISTRICT CONTROL ROOM

IN – CHARGE	1) Deputy Director, A.R.D. & P.O.,Paschim Medinipur Phone No. 275729, 275951(03222)/ 9331275535
	1) Dr. Bidhan Ch. Bala, Dist. Vety, Officer, Paschim Medinipur

	Ph. No. 8101914574.	
DISTRICT CONTROL TEAM	2) Dr. Goutam Mandal, DEO, PBGSBS, Midnapore	
Office of the Deputy Director	Ph.No. 9331275553	
A.R.D. & P.O., Paschim Medinipur	1) Dr. Tarani Kanta Bera,ASL(HQ),Mob-9732418110	
	2) Sri Bansi Ram, Peon	
	3) Sri Mukul Tudu, Peon	
	4) Sri Gopal Bhowmik, Peon	
	5)Sri Sudip Barui, Peon	
SECTOR CONTROL		
MIDNAPORE SADAR SECTOR	1) Dr. Susanta Kr. Manna, AD(CMS) Mob: 9434209258	
IN - CHARGE		
Sector Team	1)Dr. Mahadeb samanta,VO,BAHC, Midnapur.	
At S.A.H.C. Midnapur	Mob-9800808970	
Paschim Medinipur	2)Dr. Palash Hansda, VO, ABAHC, Garbeta-I,Mob-9775017849	
	3) Sri Kamal Bera, Vety Pharmacist, Mob-9932547711.	
	4) Sri Kishore Kr. Ghosh, Lab Attendent, Mob-9474620625	
NARAYANGARH SECTOR, IN – CHARGE	1) Mr. Muktipada Pramanik, Mob-9474757559.	
Sector Team	1) Dr. Biswanath Basak, VO, SAHC, Belda, Mob-9434451142	
At BLDO, Narayangarh Office	2) Dr. Animesh Mondal, VO, ABAHC, Narayangarh Khalina,	
Paschim Medinipur.	Mob: 9932216995	
	3) Sri Punyabrata Bal, Vety. Pharmacist. Mob-8436828434.	
	4) Santanu Sahoo,peon.	
DEBRA SECTOR (IN – CHARGE)	1)Dr. Santidev Bisui, VO, SAHC, KGP,Mob- 9434241898	
Sector Team	1)Mr. Tapamoy Maity,ASL(HQ), Mob: 9434691328	
At BLDO Debra Office	2)Dr. Sourav Mondal, VO, ABAHC, Panchgeria ,Mob: 8001114898	
Paschim Medinipur	3) Sri Alokeranjan Dutta, vety. Pharmacist, Mob-9002277915.	
	Sri Durbadal Jana, Peon.	
GHATAL SECTOR	1)Dr. Santu Das, Assistant Director, ARd (VR&I), Mob-8768062812.	
IN-CHARGE		
Sector Team	1)Dr. Ashim Kumar Manna, VO, SAHC, Ghatal, Pas. Midnap.	
At SAHC, Ghatal	Mob: 8926235343	
	2)Dr. Dulal Ghosh, VO, SAHC, Gopiganj,9434976038	
	3)Sri Suvendu Mandal,Vety. Pharmacist, Pin-9475766169.	
	1)Dr. Suman De, AD,ARD(Toxicology), Mob-9333451526	
IN - CHARGE		
Jhargram Sector Team	1)Dr. Swaswati Dutta, VO, BAHC, Jhargram, Mob: 9474509628	
At SAHC, Jhargram	2) Dr. Sajal Dutta, VO, ABAHC, Jamboni9433426787	
	3) Sri Kolyan Koley, Vety. Pharmacist.	
Plack Control	4) Sri Udayan das, Lab Attendent.	
Block Control	IN-CHARGE Respective RLDO	
(Office of the respective BLDO)	Respective BLDO	
BLOCK CONTROL TEAM	Respective Vety.Officer of BAHC and ABAHC, LDA & Prani Bandhu at	
	Gram Panchayet Level will assist the Block Livestock Dev. Officer.	

The District level control team will keep an adequate stock of vaccines and medicines and effect supply of those materials to the flood/draught prone Block immediately after declaration. Advance vaccination will be done in the endemic zone only of flood prone area. The team will arrange for quick diagnosis and effecting control measures against epidemic in affected areas. The team will be responsible for collection compilation and submission of daily/weekly report of the flood affected area to the District Head Qtrs.

The officer-in-Charge of respective sector will supervise the Vety. relief work and maintain liaison with the sub-Divisional Officer and District Control Room.

The Block Control Team under the supervision of BLDO will render Vety. Aid and Relief measures to the affected areas with the consultation with the Panchayet Authorities and submit daily/weekly report to the sector-in-Charge for onwards transmission to the District Control room through the sector-in-charge. They will assess the act actual loss of Livestock and requirement of Feed and fodder, medicines and vaccines and personnel if required and incorporate the sum the daily/weekly report for arranging supply from District Head Quarters.

Above mentioned Officers and staff attached to the Units directly, related to the Vet. Reliefs like SAHC/CMS/Laboratory are requested not to leave their Head quarters without prior permission of the undersigned at the onset of any natural calamities.

Necessary paddy straw will be procured from Block Seed Farms of Agril. Directorate. Green Fodder will be available from composite State Animal Husbandry Farm, Salboni. Required concentrate feed will be procured from EPIC Feed Plant, Salboni after getting fund from this Directorate and necessary approval from District Magistrate, Paschim Medinipore. Sufficient vaccines and medicines are in the stock of the District.

SI No.	Designation	Contact No.
1	BLDO, Midnapur(Sadar)	8101914573 / 9434036124
2	BLDO, Salboni	8101914572 / 9474190125
3	BLDO, Keshpur	8101914571 / 9434424466
4	BLDO, Garhbeta-I	8101914570 / 9474758512
5	BLDO, Garhbeta-II	8101914569 / 9434227342
6	BLDO, Garhbeta-III	8101914568 / 9434810535
7	BLDO, Kharagpur-I	8101914567 / 9434335426
8	BLDO, Kharagpur-II	8101914566 / 9732741618
9	BLDO, Debra	8101914565 / 9002311392
10	BLDO, Pingla	8101914564 / 9933905430
11	BLDO, Sabong	8101914563 / 9732535096
12	BLDO, Narayangarh	8101914562 / 9434415321
13	BLDO, Dantan-I	8101914561 / 9732587685
14	BLDO, Dantan-II	8101914560 / 9434206937
15	BLDO, Keshiary	8101914559 / 9933094111
16	BLDO, Mohanpur	8101914558 / 9434219953
17	BLDO, Ghatal	8101914557 / 9474823980
18	BLDO, Daspur-I	8101914556 / 9933589723
19	BLDO, Daspur-II	8101914555 / 9434392127
20	BLDO, Chandrakona-I	8101914554 / 9932691588
21	BLDO, Chandrakona-II	8101914553 / 9732721982
22	BLDO, Jhargram	8101914552 / 9434394982
23	BLDO, Gopiballavpur-I	8101914551 / 9434689207
24	BLDO, Gopiballavpur-II	8101914550 / 9002741974
25	BLDO, Nayagram	8101914549 / 9474647828
26	BLDO, Sankrail	8101914548 / 9434319038
27	BLDO, Jamboni	8101914547 / 9474303325
28	BLDO, Binpur-I	8101914546 / 9434144909
29	BLDO, Binpur-II	8101914545 / 9434342818

#### MOBILE NUMBER OF BLOCK LIVESTOCK DEV. OFFICER OF THIS DISTRICT

# INFORMATION REGARDING PREPAREDNESS FOR FLOOD, CYCLONE ETC 2016 – 2017 OF ARD DEPARTMENT OF PASCHIM MEDINIPUR.

Cattle	Buffalo	Sheep	Goat	Pig	Backyard & Organized Poultry	Duck
2387937	67150	116575	1392049	72532	6038106	763243

#### 1. Animal Population with categories (As per Livestock Census 2007)

## 2. Dealer of Feeds/Fodder

Feeds: EPIC West Bengal Dairy, & Poultry Dev. Corp., Salboni Feed Plant, Salboni, Paschim Medinipur. Dr. Kuldeep Dey In-Charge, Salboni Feed Plant. Mob: 9432260552

Fodder: Composite State Animal Husbandry Farm, Salboni, Paschim Medinipur.

1.	List of Cow Sheds :	Not available		
2.	Site camps with volunteers:	There is no volunteers for site camp.		
3.	Programme for mass vaccination:	Sufficient vaccine available with the BLDO of the respective blocks. Programmes for vaccination will be taken within short notice.		
4.	Train the taskforce in respect of :	Block Livestock Dev. Officer, Vety Officer, use of Medicine. Pharmacist, LDAs & Prani bandhus and Prani Mitras are there who are trained on use of medicine. So there is no necessity for further training of the taskforce in respect of use of medicine. District level, Sector level and Block level team were already formed in respect of animal health coverage.		
5.	Disposal of carcass :	Engagement of team of Civil defense / Organization / Panchayat bodies/Doom may be done with the financial support from the general Administration & technical guidance of ARD deptt.		
6.	Possible problems related to different hazards	<ul> <li>i) The Block Livestock Dev. Officer, (the Head of the department of the block of the DDO) has no bank account.</li> <li>ii) The maximum post of Livestock Dev. Assistant (the GP level employee), UDC, LDC, Vety. Field Supervisor &amp; Vety.</li> </ul>		

# Biological Disaster Action Plan Regarding Management of Livestock during Disaster in the District Paschim Medinipur

Pharmacist under Block Livestock Dev.

Officer are lying vacant

Being nearer to the coastline, the District Paschim Medinipur West Bengal is vulnerable to the impact of tropical cyclone both pre and post monsoon. The District is also very flood and draught prone.

Biological disaster have been considered a risk for year because of the potential healdth, the economic, ecological and social impact of many animal disease specially zoonosis coupled with the risk of their spreading widely across Geographical Region from effected area. The Biological hazard is defined as a process of phenomena of organic origin of conveyed by the Biological Vectors including exposure to pathogenic micro organism, toxin and bio-active substances that may cause loss of life, injury illness, or other health impact, property damage loss of livelihood and services, social and economical disruption or environmental damage.

The ARD authority is to prepare its disaster reduction plan at all technical and administrative level of veterinary services and forge partnership with other related sectors. Ensuring that they support and give priority to resolving the problem effecting the animal health protection at II level starting from primary production infrastructure and the livestock industry.

Considering the above facts the work plan in respect of Animal Resources Development Department may be divided in action phases every year.

- A. Preparedness in anticipation
- B. Immediate action
- C. Delayed action

# A. Preparedness in action:

- a) Advance planning to keep all departmental staff alert / sensitize before the onset of the season and their subsequent deployment in the eventuality should be made through deployment planning and necessary strengthening.
- b) Arrangement for procurement and storage of essential inputs like medicines, vacancies, disinfectants, etc. To be made to save the affected livestock.
- c) Animal in endemic zone, to be vaccinated against different bacterial and viral diseases as the case may warrant, e.g. Anthrax, HSBQ, RD, FC, FP, etc.
- d) Identification of area of risk, vulnerable areas, assessment of risk and vulnerability and rescue centre of livestock.
- e) Arrangement to be made for opening control room at district / subdivision / block level and veterinary team to be kept ready to proceed promptly along with medicine.
- f) Disease like HPAI with an inherent zoonotic potential has been kept under constant surveillance.
- g) Deputy Director of Agriculture of the district and cattle feed milling plant (Salboni Feed Plant) to be requested to keep reserve stock of paddy straw and concentrate feed, feed block respectively for the anticipated calamity if any.
- h) Finalization of rate for procurement of paddy straw locally by inviting quotation at block / district level.
- i) District administration authority and Panchayat functionaries at various level to be contacted in regular manner to have updating information for calamities and guidance to aware the farmers.

#### B. Immediate action:

- a) To open control room at District / Sub-Division / Block / GP level and kept the mobile on.
- b) Arrangement of immediate relief in terms of emergency aid through Veterinary Assistance Teams (VATs), temporary makeshift shelters and emergency provision for water and feed.
- c) Assess the requirement of feed and fodder, medicine, vaccine and communicate the same to the District / Directorate Head Quarter.
- d) To open animal health camps immediately at the affected area near the temporary shelters of livestock with medicine and vaccines and access the loss and communicate in respect of animal resources.

- e) Arrangements of need based relief materials for the affected livestock with the help of local administration and panchayat functionaries.
- f) Technical guidance for initiation of disposal of carcass to the removal team of civil defence / organization / panchayat bodies / Doom with a financial support from the general administration.

#### C. Delayed action:

- a) Animals in endemic zones revaccination against different bacterial and viral deceases to be carried out as the case may be.
- b) Care should be taken to combat the post calamities various diseases of livestock which will affect their health and production.
- c) Economic rehabilitation of affected livestock farmers with small units of poultry, piggery, goatery, dairy may be provided after the calamity.
- d) Model livestock scheme to be implemented in consultation with general administration / panchayat functionaries.

In view of the importance of systematically implementation of biological disaster management, the full range of activities is required for the prevention, preparedness, control of zoonosis, response and recovery of disaster with the proper and cordial cooperation of three tier panchayat system, department of public health and general administration

## 6.15 ACTION PLAN OF AGRICULTURE

Paschim Medinipur District is located in the southern part of West Bengal between 22°57'10" and 21°36'35" North latitude and between 88°12'40" and 86°33'50" East longitude. The geographical area of the District is 929528 ha. It is bounded by Bankura District in Northern side; Hooghly in the North-Eastern side; Purba Medinipur District in the Eastern & South-Eastern side; Balasore & Mayurbhanj District of Orissa in the Southern side & Singbhum District of Jharkhand in the Western side.

The District comprises of 4 sub-divisions – Medinipur Sadar(6 Blocks), Kharagpur(10 Blocks), Jhargram(8 Blocks) & Ghatal(5 Blocks).

More than 80% of the total population lives in rural areas of the District & Economy depends on Integrated Agriculture & small scale industries.

The District possesses diversified ecosystem having different vegetation, soil types, climatology & geomorphology.

The important rivers like the Kangsabati, the Silabati, the Subarnarekha, the Dulang, the Tamal, the Keleghai & their tributaries flow through the District & enrich the cropping system by depositing fertile loam or sandy loam soil during rainy season.

The major crops grown in the District are Aus, Aman & Boro paddy, Wheat, Potato, Mustard, Til, Groundnut, Vegetables, Pulses, Watermelon, Maize, Sugarcane, Jute, Betel leaves, Matstick etc.

Net cropped area of the District is about 595210 ha. Gross cropped area 101514 ha Having 170.55% cropping intensity. The District faces both flood & Drought & sometimes one is followed by another in a same year. Ghatal & a part of Kharagpur sub-division have flood prone areas of about 142647 ha. As well as Jhargram, Kharagpur & Medinipur Sadar sub-division have Drought prone area of about 335248 ha. The average rainfall of the District for last 25 years is 1538.0 mm. but it is the experience of the people that the District faces scattered & uneven distribution of rainfall almost in every year & the monsoon showers come always in late.

The Disaster Management plans in Agricultural sector means the contingent crop planning in Kharif crops during Kharif season to meet the unforeseen contingencies like flood, drought etc. during the growing season of crops.

Agriculture largely depends on nature & contingent crop planning is an integral part of agricultural production planning. The objective of the contingency crop planning is to provide ways & means to tackle the situation due to flood or drought or any other natural calamity.

To combat the situation whatever it may arise due to flood or drought the flowing action plan is to be adopted:

# To overcome the adverse effect of Flood

Actions to be taken by farmers.

- 1. Staggered sowing of paddy seed in seed bed at 10 days interval.
- 2. A place of higher elevation to be choosen for raised seed bed.
- 3. To reduce the detrimental effect of sand deposition in cultivated land, sufficient organic matter is to be applied.
- 4. If sand deposition is high, it is to be removed manually or mechanically.
- 5. Where there is no time for rice cultivation
  - a) Kalai(Variety-Sarada, Goutam, Sulata etc.) may be grown in the post-Kharif season.
  - b) Toria, yellow sarson, lentil, gram, mustard & sunflower etc. may be grown early in the Rabi season.

#### To overcome the adverse effect of Drought

- A. Actions to be taken by the departmental officers
  - a) Joint monitoring by District level officers of the department of Agriculture, Irrigation & Waterways and WRI&D to be done to look into the real situation and to find out the ways for supplying Irrigation water from all Irrigation sources and ensuring it at grass root level in the blocks.
  - b) Water harvesting structures like pond, dugwell etc. to be excavated for storing rain water by various departments.
- B. Actions to be taken by the farmers:
  - a) For harvesting rain or runoff water, earthen bunds are to be constructed around the individual plot.
  - b) Application of organic manure to increase the water holding capacity of the soil.
  - c) Community nursery seed bed of rice is to be done near a water source at least a month before normal seed bed preparation.
  - d) Staggered sowing of rice seed in seed bed at 10 days interval.
  - e) Closer spacing with higher number of seedlings per hill are to be practiced.
  - f) Direct seeding of rice through zero/minimal tillage machine.
  - g) Cultivation of arhar, blackgram, groundnut & maize or mixed cropping of maize & arahar in high lands.
  - h) Mechanical weeding in rice field & use the uprooted biomass of weeds as soil mulch or use other mulching materials like straw in rice field.
  - i) Not to apply Nitrogenous fertilizer in the soil to restrict weed growth. Foliar spray of Urea or DAP @ 1-2% may be applied at critical growth stages of the crop.

Measures to be taken by the Agriculture department through Govt. schemes:

- A. Paddy: To keep the production of Aman paddy stable following steps will be taken-
  - 1) Distribution of short duration paddy minikit(var-Kalyani-2, Sneha, Hira, Kshanika, Aditya, Purba, PNR-546, Kalinga-1, Annda etc.) among farmers.

No. of unit		Seed/Unit		Are	ea to be covered(ha.)	
120000		10 Kg.		30000		
2) Fertilizer as booster dose-						
,	No. of unit		Fertilizer per unit		ea to be covered(ha.)	
300000			, MOP 5 Kg.		30000	
3) Growth regula	ator-	0	, 0			
No. of unit		Growth regulator per unit		Are	Area to be covered(ha.)	
120000		n-Tricontano	@50ml/phial		30000	
4) Seed treating	chemica	-	· · ·			
No. of unit		Seed treating che	mical per unit	Area to be covered(ha.)		
120000	Thira	am/Tricyclazole75	%WP@50gm./PKT		30000	
5) Pest repellant	-					
No. of unit		Pest repellan	t per unit	A	rea to be covered(ha.)	
120000	Az	adiractin10000pp	•		30000	
6) Insecticide(for			<u> </u>			
No. of unit		Insecticide	per unit	A	rea to be covered(ha.)	
35000		Acephate@2			20000	
B. Staggered seed be	d at Go		• •	1		
Place		Seed/unit	Area of seed bed(	ha)	Area to be covered(ha.)	
Govt. Farm		50Kg.	12x5x50Kg.=6 h		60	
Farmers' plot		25Kg.	20000x25Kg.=1000		10000	
C. Storing of paddy	straw in					
D. Rabi crops: To ach						
distributed among						
i. <u>Rape &amp; Musterd</u>						
No. of unit	(	Seed/unit Fertilizers/Others		/unit	Area to be covered(ha.)	
25000		/Panchali: 3Kg. NPK102626@15Kg.			10000	
25000		B-9: 3Kg. NPK102626@15Kg.			10000	
ii. <u>Kulthi</u>				0-		
No. of unit	(	Seed/unit	Fertilizers/Others	/unit	Area to be covered(ha.)	
125000		10Kg.	R.Culture @ 400		5000	
iii. Khesari		1016		8	5000	
No. of unit	(	Seed/unit	Fertilizers/Others	lunit	Area to be covered(ha.)	
7500		al/Ratan: 12Kg.	R.Culture @ 400		1000	
iv. Wheat			R.Culture @ 400	g	1000	
No. of unit		Seed/unit	Fertilizers/Others	:/unit	Area to be	
No. of unit	•	beeu/ unit	Fer unzers/Ouriers	syunit	covered(ha.)	
37500	20/0/2/2	/sonalika/UP262:	NPK102626@2	5 Ka	5000	
37500	- 0 1 0 3 4 5	15Kg.	NFK102020@2.	JKg.	5000	
L Dotato		IJNg.				
v. <u>Potato</u> No. of unit		Sood/u	ni+	•	rea to be covered/ba)	
		Seed/unit		A	rea to be covered(ha.)	
75000		K-pokhraj: 300Kg.			10000	
75000		K-Jyoti: 300Kg.			10000	
vi. <u>Groundnut</u>		Cood (unit	Fortilizons /Other	1		
No. of unit		Seed/unit	Fertilizers/Others		Area to be covered(ha.)	
37500	AK-12	-24/JL24: 15Kg.	R.Culture @ 400	gm.	5000	
vii. <u>Boro Paddy</u>				-		
No. of unit		Seed/u		A	rea to be covered(ha.)	
150000	150000		10Kg.		30000	

It is hopefully expected that the Department of Agriculture, Govt. of West Bengal will be in a position to tackle the situation due to disaster in the District of Paschim Medinipur like previous years.

SI. No.	Name	Contact No.
1.	Prabhat Kumar Bose	9434242919
2.	Kanailal Moish	9635252829
3.	M M Barkandaz	9547616155
4.	Dr. Suvendu Mondal	9434513684
5.	Dulal Das Adhikary	9434369180
6.	Dr. Bhanu P Mondal	9434303511
7.	Subrata Saha	9832122894
8.	Sumit Sen	9614245964
9.	Sukumar Bera	993807782
10.	Biswanath Maity	9933897530
11.	Debprasad Sarkar	7407844968
12.	Anup Dasgupta	9434416255
13.	Abir Sarkar	9932765401
14.	Ashis Kumar Dey	9679404845
15.	Sumanta Adhikary	9851986215
16.	Sudhir Ghosh	9474068928
17.	Pradyumna Prasad Mondal	9932506937
18.	Soumitra Dey	7501712794
19.	Baneswar Patra	9732838626
20.	Swapan Chalak	9474714302
21.	Prasun Banerjee	9564496819
22.	Sowvick Dutta	8017667128
23.	Sourav Giri	8641829020
24.	Joydeep Bhattacharjee	9748718780
25.	Master Asad	9804892189
26.	Amit Panda	8926883292
27.	Santu Roy	9062447296
28.	Joy Dey	8967293415
29.	Anup Majumder	7864063223
30.	Aritra Som	9800776616

# Contact details of District Headquarter

#### Contact Details of ADA & other staff of block

# Medinipur Sub-Division

SI. No.	Name of Block	Name	Contact No.		
1.	Medinipur Sadar	Victor Banerjee	8527523265		
2.	Salboni	Amit Biswas	9933058268		
3.	Keshpur	Shimul Bhattacharya	9434267050		
4.	Garhbeta-I	Tushar Kanti Patra	9433214589		
5.	Garhbeta-II	Badal Kumar Shit	9475114702		
6.	Garhbeta-III	Anup Samanta	9475613192		
7.	Medinipur ADA (Ad)	S K Bandyopadhyay	9434160941		
	Kharagpur Sub-Division				
1.	Kharagpur-I	Pallab Santra	7699493718		
2.	Kharagpur-II	Surojit Bagdi	9475850182		

3.	Sabong	Ashoke Kumar Mal	9474715392
4.	Pingla	Biswajit Kuila	9609385725
5.	Debra	Purnendu Mazumdar	9434216813
6.	Narayangarh	Dr. Kalyan Ganguly	9635078774
7.	Dantan-I	Amit Karmakar	9007966288
8.	Dantan-II	Kusum Kamal Majumdar	9933522781
9.	Mohanpur	Chiranjiv Mondal	7855823368
10.	Keshiary	Santanu Paul	9432110829
11.	Kharagpur ADA (Ad)	Dhananjay Moni	9474446210
		Jhargram Sub-Division	
1.	Jhargram	Sukumar Murmu	9474818216
2.	Nayagram	Sourav Paria	8759807887
3.	Sankrail	Mohanlal Hansda	9932972677
4.	Jamboni	Ashis Mahapatra	9434667977
5.	Binpur-I	Sourav Patra	7679822082
6.	Binpur-II	Joy Chakraborty	9735295266
7.	Gopiballavpur-I	Byomkesh Let	8436835423
8.	Gopiballavpur-II	Asit Kumar Mandi	9775621905
9.	Jhargram ADA (Ad)	Krishna Shit	9933954154
		Ghatal Sub-Division	
1.	Ghatal	Pradyot Kumar Guchhait	8972572645
2.	Chandrakona-I	Sanjay Kumar Mondal	9732228574
3.	Chandrakona-II	Smt. Satarupa Achajee	9007966309
4.	Daspur-I	Jagadish Chandra Mandal	9932781303
5.	Daspur-II	Sumt Roy	9474008132
6.	Ghatal ADA (Ad)	Kallol Pal	9434802743
	DDA (Admn)	Prabhat Kumar Bose	9434242919

#### 6.16 ACTION PLAN OF AGRI-MECHANICAL DIVISION:

Midnapore (Agri- Mech) division, Paschim Medinipur is looking after the running and maintenance of 284 nos. Govt. owned and operated River Lift Irrigation Schemes and 169 nos. of Handed over River Lift Irrigation (RLI) Schemes. Out of this 284 nos. R.L.I Schemes, 84nos. are electrically operated and the remaining 200 nos. R.L.I Schemes are diesel operated. The Total cultivable command area of all these R.L.I Schemes is to the tune of 26,000 Ha (approximately) and the potential created due to installation of these schemes is approximately 60,000 Ha yearly.

As the discharge capacity of the diesel pump sets is reduced from the rated capacity due to their (20-25 years) ages resulting in less coverage of irrigation by the old and inefficient diesel pumping sets, the WRID Department started to convert all the diesel operated RLI Schemes to the electrically operated one. The proposed conversion/renovation of 1 no such diesel operated R.L.I Schemes will create an opportunity to bring back nearly 100-120% of the cultivable command area under assured irrigation. the conversion will facilitate easier operation and maintenance of the pumping sets, and will have beneficial effect on the environment besides avoidance of the hazards involved in the carriage & storage of highly inflammable H.S.D and lube oil required for the operation of diesel engine pumping sets.

SI. No.	Type of structure	Nos.	Name of Block	CCA in Ha	Remarks
1	Major RLI	21	Midnapore Sadar	1260	
2	Major RLI	7	Salboni	420	
3	Major RLI	8	Garbeta-I	480	
4	Major RLI	5	Garbeta-II	300	
5	Major RLI	3	Garbeta-III	180	
6	Major RLI	17	Keshpur	1020	
7	Major RLI	16	Debra	960	
8	Major RLI	7	Khargpur-I	420	
9	Major RLI	7	Kharagpur-II	420	
10	Major RLI	7	Keshiary	420	
11	Major RLI	10	Narayangarh	600	
12	Major RLI	9	Sabong	540	
13	Major RLI	7	Dantan-I	420	
14	Major RLI	24	Jhargram	1440	
15	Major RLI	26	Jamboni	1560	
16	Major RLI	13	Binpur-I	780	
17	Major RLI	13	Binpur-II	780	
18	Major RLI	16	Gopiballavpur-I	960	
19	Major RLI	32	Gopiballavpur-II	1920	
20	Major RLI	20	Sankrail	1200	
21	Major RLI	16	Nayagram	960	

# Existing Structures:- RLI Structures(Govt Owned) are as follows:-

# RLI Structures (Handed Over) are as follows:-

SI.No.	Type of		Nos.		Name of Block	CCA in Ha	Remarks
51.140.	structure	Major	Midi	Mini	Name of Block		Kemarks
1	RLI	9	6	4	Midnapur Sadar	860	
2	RLI	9	1	1	Keshpur	600	
3	RLI	4	2	0	Garbeta-1	320	
4	RLI	4	0	0	Garbeta-II	240	
5	RLI	2	0	0	Garhbeta- III	120	
6	RLI	12	1	0	Debra	760	
7	RLI	8	3	0	Salboni	600	
8	RLI	3	0	1	Kharagpur-I	200	
9	RLI	4	1	0	Kharagpur-II	280	
10	RLI	3	0	1	Narayangarh	200	
11	RLI	0	2	12	Sabong	280	
12	RLI	3	0	0	Keshiary	180	
13	RLI	1	3	3	Dantan-I	240	
14	RLI	4	3	0	Jhargram	360	
15	RLI	2	5	3	Jamboni	380	
16	RLI	2	2	0	Binpur-I	200	
17	RLI	1	6	2	Binpur-II	340	
18	RLI	6	4	4	Nayagram	600	
19	RLI	4	0	0	Sankrail	240	
20	RLI	1	4	3	Gopiballavpur-I	280	
21	RLI	7	3	0	Gopiballavpur-II	540	

# Ongoing Schemes:-

SI.No.	Type of	Nos.		Name of Block	CCA in Ha	Remarks	
	structure	Major	Midi	Mini			
1	RLI	91	36	9	Different blocks of Paschim Midnapore except Ghatal S/Divn	7080	

## Plan for Management:-

1) As all the RLI Schemes(Govt. Owned ) are operated by the Operator cum Mechanic (OCM )/Assistant Operator(A.O.) who are posted in the above noted blocks under the BDOs of the District can be utilized for any disaster like situation.

2) The 4 nos. Assistant Engineer(AM)/(AE) of 4 nos. Sub Division and the Executive Engineer(AM) Midnapore(AM) Division can be contacted for the disaster management. Their Phone Nos. are as follows:-

Designation	Phone nos.
Assistant Engineer(AM) Jhargram-I(AM) Sub Division	03221 255163
Assistant Engineer(AM) Jhargram-II(AM) Sub Division	03221 255163
Assistant Engineer(AM) Midnapore (AM) Sub Division	03222 275579
Assistant Engineer(AE) KharagpurI(AE) Sub Division	03221 275579
Executive Engineer(AM) Midnapore (AM) Division	03222 275765 /
	(M) 9830220128

# 6.17 ACTION PLAN OF AGRI-IRRIGATION

Minor Irrigation plays a vital role in the agricultural development of the state. Both surface as well as ground water are being harnessed for implementation of M.I.Schemes in various parts of state. However, surface water is more significant in those parts where ground water availability is less favourable.

A considerable number of Tube Well and surface flow irrigtation schems are in operation under Midnapore (A-I) division of water Resources Development Directorate. There are three sub-divisions under the division covering 16 (Sixteen) no. of blocks of Paschim Medinipur District. The Sub-divisional offices are located in Midnapore and Belda.

## Location of sub-Division offices:

1. Office of the Assistant Engineer (A-I) Midnapore (A-I) sub-division, Narampur (Near District Jugges' Court), Post- Midnapore and Distt. Paschim Medinipur ph. No. 275465.

2. Office of the Assistant Engineer (A-I) Belda (A-I) Sub-division, Belda, Post- Belda, Dist. – Paschim Medinipur. Ph. No.03229-255264.

Designation	Contact details
Excutive Engineer, Agri-Irrigation, Paschim Medinipur	8584807922, 9434455373
	03222-275465
Asstt. Engineer, Belda (A-I) Sub-division	03229-255264
Asstt. Engineer Midnapore (A-I) sub-division (officiating)	03222-275465

### Measures to be taken for prevention of damages in Minor Irrigation Installations:-

- 1. Since most of the schemes are electrically operated, during pre-monsoon cyclone etc. necessary alertness to be ensured for causing temporary disconnection of power supply to the schemes to prevent loss of life by electrical short circuit etc.
- 2. Pre-Monsoon cyclonic damages of command area should also be prevented which may ultimately cause damages to different spout chamber, Distribution chamber, existing Pipe line etc.

#### **Details of Schemes:**

SI. No.	Block		Schemes installed					
51. INO.	DIOCK	DTW	HDTW	Total	MDTW			
1	2	За	3b	3 (a+b)	3c			
1.	Midnapur Sadar	4		4	6			
2.	Debra	3	3	6	1			
3.	Salboni	-	-	-	6			
4.	Garbeta-I	6	-	6	11			
5.	Garhbeta-II	3	1	4	7			
6.	Garhbeta-III	1	-	1	9			
7.	Keshpur	11	6	17	12			
8.	Dantan-I	4	15	19	5			
9.	Dantan-II	4	7	11	5			
10.	Narayangarh	16	12	28	6			
11.	Mohanpur	3	7	10	4			
12.	Sabong	4	10	14	-			
13.	Pingla	4	10	14	1			
14.	Keshiary	3	1	4	4			
15.	Kharagpur-I	4	-	4	2			
16.	Kharagpur-II	4	2	6	-			
	Total	74	74	148	79			

# RIVER GAUGE STATIONS SHOWING PDL, DL & EDL ETC.

#### [All figures are in Metric system with reference to GTS Datum (except SI.22)]

SI.N	Name of the River	Name of the Gauge	P.D.L	D.L.	E.D.L.	Highest	level recorded
0	and Canal	Station		2.1		(Gauge R	ead) in Mtr.
1	Rupnarayan	Bandar (Ghatal)	6.24	6.85	7.46	9.47	28.9.78
2	Rupnarayan	Ranichak (Daspur)	4.72	5.33	5.94	9.14	28.9.78
3	Rupnarayan	Gopiganj (Daspur)	4.42	5.03	5.64	8.41	29.9.78
4	Silabati	Banka (Ckona-II)	14.47	15.08	15.69	16.34	11.8.93
5	Silabati	Gadighat(Ghatal)	8.88	8.99	9.60	11.12	2.9.78
6	Cossye	Mohanpur(Kgp-I)	25.45	25.75	26.36	29.62	2.9.78
7	COSSYE	Kapastikri(Ksp)	15.39	16.00	16.61	17.88	2.9.78
8	Old Cossye	Kalmijore(Daspur)	8.68	9.29	9.90	11.12	1999
9	Subarnarekha	Dharampur Gopi	46.26	46.87	47.40	47.48	1973
10	Keleghai	Bakhrabad	7.95	8.40	8.85	12.00	8.8.99
11	Keleghai	Dehati	5.95	6.95	7.00	9.00	15.9.05
12	Kapaleswari	Narayanbarh	4.72	5.33	5.94	6.83	23.10.05
13	Keleghai	Amgachia	5.18	5.79	6.40		

14	Keleghai	Asnaghat	3.96	4.42	4.72		
15	Keleghai	Kalimandap	4.40	5.00	5.33	4.99	24.10.05
16	Chandia	Barisha	4.11	4.57	5.03		
17	Subarnarekha	Sonakonia	15.54	16.15	16.76		
18	Kangsabati Dam.	134.112 F.R.L.	132.88	132.92	134.11		

Ground water schemes of this department are relevant for post flood restoration work during 'Rabi season' in the event of flood.

# 6.18 ACTION PLAN OF ENGINEERING DEPARTMENTS LIKE PWD, PWD (NH) ETC.

#### A) PUBLIC WORKS DIRECTORATE, MIDNAPUR DIVISION

Executive Engineer:	Sri Pradip Banerjee
	Ph. No. 94332-17792
	03222 – 275392/273403 (office)
	03222 – 275392 (Fax)

Total No of Sub-division Offices in Charge of Assistant Engineers: -3 (three) Nos. **Personnel:** 

1.	Executive Engineer	-	1 (one) No.
2.	Assistant Engineers	-	3 (three) Nos.
3.	Junior Engineers	-	13 (thirteen) Nos.
4.	Other field staff	-	As per respective offices.

#### Departmental Roads/Bridges under Coverage for Disaster management:

1.	Total No of Roads	-	
2.	Total length of Roads	-	
3.	Administrative Sub-divisions Covered	-	
4.	Admin Blocks covered (names)-		

165.755 KM Midnapur Sadar, Ghatal, Kharagpur (part) Midnapur Sadar, Kharagpur-I & II, Ghatal, Garhbeta-I, II & III, Chandrakona-I & II, Keshpur.

Details of Workforce, Database on Roads/Bridges & Flood Damage Restoration Plan

17 Nos.

Name of Sub-Division:	Midnapur Sub-Division
Address:	Saheed Mangal Pandey Sarani, Midnapore
Officer-in-Charge:	Assistant Engineer
Name:	PRADIP BHATACHARYA
Office Phone No.	03222 – 275585, e-mail: <u>aemdnsdpwd@wb.gov.in</u>
Mobile No.:	94777-26668
Name of Sub-Division:	Midnapur Construction Sub-Division
Address:	Saheed Mangal Pandey Sarani, Midnapore
Officer-in-Charge:	Assistant Engineer
Name:	ATANU MAITY
Office Phone No.	03222 –264874, e-mail: <u>pwd.mcsubdivision@gmail.com</u>
Mobile No.:	94748-90919
Name of Sub-Division:	Digri Sub-Division
Address:	P.OSatbankura, Paschim Medinipur
Officer-in-Charge:	Assistant Engineer
Name:	AMIT CHOWDHURY
Office Phone No.	03227-282341, e-mail: <u>pwd.digrisubdivision@gmail.com</u>
Mobile No.:	94342-05968

Temporary Restoration Plan					
	(Consolidated)				
	Maintenance to Chandrakona - Ghatal Road (S.H 4)				
	in the district of Paschim Medinipur - Hire and				
	labour for operating Ferry Boats at different				
	Causeways due to submersion by flood at 4 th and 5 th				
Ferry Services	Causeway (Ghatal).				
	Maintenance to Chandrakona - Ghatal Road (S.H 4)				
	in the district of Paschim Medinipur - Hire and				
	labour for operating Ferry Boats at different				
	Causeway due to submersion by flood at 1 st				
	Causeway (Mansatala) and 2 nd Causeway (Kethia).				
Pre-mixed potholes materials	To be procured when situation arises.				
(Shelmac PR)					
GSB	To be procured when situation arises.				
Any contingent plan may be					
developed during any major					
disaster for which Short					
NIT/Spot Bid as per Govt.					
Norms may be called for.					

### JURISDICTION / LIST OF ROADS

SI. No.	Name of road	Category	Length (km)
Under N	Aidnapur Sub-Division		
1	Raniganj - Medinipur Road	MDR	4.00
2	Midnapur-Keshpur Road	SH-7	20.55
3	Keshpur-Chandrakona Road	SH-7	21.25
4	Missing Link to N.L. Khan Road (Battala Chawk to Midnapur-Keshpur Road)	MDR	1.75
5	N.L.Khan Road (Old Water Tank to NH-60 Junction)	MDR	5.63
6	Sampriti Sarani	MDR	3.00
7	Link Road from Keranitola More to LIC More	MDR	0.90
8	Town Road (Municipal Road)	MDR	1.20
	58.28 Km		
Under N	Aidnapur Construction Sub-Division		
9	O.T Road to Kola (Hatihalka)	MDR	7.00
10	N.L. Khan Link Road from Bus Stand to ROB, Rangamati via Police Line, Post Office, Tantigeria, Gope College.	MDR	6.20
11	Mohanpur-Lachmanpur Road	MDR	4.20
12	Barbetia - Jamna Road	MDR	22.40
			39.80 Km
Under	Digri Sub-Division		
13	Amlagora Link Road	ODR	2.30
14	Chandrakona - Ghatal Road	SH-4	43.275
15	Garhbeta - Hoomgarh Road	MDR	13.00
16	Radhanagar – Birsingha - Kharar Road	MDR	7.10
17	MRBS Link Road	ODR	2.00
			67.675 Km

## B) MIDNAPORE HIGHWAY DIVISION NO-1, P.W (ROADS) DIRECTORATE

- 1. Pre-monsoon road repair is going on in different roads.
- 2. Pre-coated stone materials for repairing potholes have been procured in different stack yards Keshpur, Guptamoni&Keshiary and Ghatal and Balichak.
- 3. For restoration work during monsoon /flood, Jhamma metals/laterite/gunny bags are being procured in different stack yards.
- 4. Assistant Engineers and Junior Engineers are in constant touch with the field situation.

## Organisation of Structure Executive Engineer, Midnapore Highway Division No-1 Mobile no- 9051399338

SI No	Name of officer	Mobile no	Name of road
Α.	Assistant Engineer	9434509102	
	Midnapore Highway Sub-Division No-1		
1	Junior Engineer,	9434509847	Guptamoni Sankrail Kultikri Road,
	Midnapore Sadar Highway Section		Jhapetapur Kashiajore, Shyamalpur Demouli
			Road, N.H6 to Madpur Rly Station.
2	Junior Engineer,	947558571	Keshpur Narajole Road, Khudiram Road
	Keshpur High Way Section.		
3	Junior Engineer,	9635153143	Belda Keshiary Road,Keshiary Nayagram
	Keshiary High Way Section.		Road, Keshiary Kulboni Road
В	Assistant Engineer,	9434509102	
	Keleghai Bridge Highway Sub-Division.		
1	Junior Engineer, Balichak Section.	9732776385	Debra Sobong Road, Debra maratala Road
2	Junior Engineer,	Do	Debra Sobong from 18kmp, Sobong Mohar
	Banguchak Section.		Road, Pataspur Bangur Road,
3	Junior Engineer,	8967353040	Bishnupur Radhamohanpur Rly Station,
	Lowada Section.		Bishnupur Lowada Chakripan
			Road,Gologram Molihati Road
4	Junior Engineer, Naya Section.	9836597149	Mundamari Pingla Paramanandapur Moyna
			Road
С	Assistant Engineer,	9475153434	
	Ghatal Highway Sub-Division		
1	Junior Engineer,	9475888523	Panskura Ghatal from 26km, Kharar Irpala
	Ghatal Highway Section		Road, Barda Kharar Road, Kharar Hazipur
			Road
2	Junior Engineer	8670832682	Narajole Daspur Road, Panskura Ghatal
	Daspur Highway Section		from9km to 26km, Kalmijore Gopiganj Road.
3	Junior Engineer,	9830563976	Khirpai Ramjibanpur Road, Ramjibanpur
	Khirpai Highway Section.		Byepass Road, Kalayanchak Srinagar Road
4	Junior Engineer,	8609575272	
	Panskura Highway Section		

## C) MIDNAPORE HIGHWAY DIVISION NO-II, P.W (ROADS) DIRECTORATE

- 1. Pre-monsoon road repair is going on in different roads.
- 2. Pre-coated stone materials for repairing potholes will be procured in different stack yards at Jhargram, Bhadutala, C. K. Road, Garbeta.
- 3. For restoration work during monsoon / flood, Jhama metal / laterite / gunny bags are being procured in different stack yards.
- 4. Assistant Engineer and Junior Engineer are in constant touch with the field situation.

#### Executive Engineer Midnapore Highway Division No.-II P.W (Roads) Directorate Ph. No. 03222-275672, Mobile No. 9830229446

Name	Designatio n	Office Phone No.	Mob. No.	Road	Length (KM)
A) Midnapore Hig	shway Sub-Divi	sion NoII,			
Sri Ramkrishna Ghosh	Asstt. Engr.	03222- 266767	9434170287		
Manash Kr. Das (Sadar Section - I)	Junior Engr.		9433237239	Midnapore-Anandanagar- Chandra- Dheruaghat Road	24.30
Jyotirmoy Mondal	Junior Engr.		9434845319	Hatigeria-Kultikri-Rohini-Rogra Road	26.35
(Rohini Section)				Sankrail-Kultikri Road	5.00
Papia Mahato				Lodhasuli-Rogra	20.70
(Manikpara Section)	Cont S.A.E		9007032860	Manikpara-Dudhkundi-Sardia- Bombay Road.	9.00
				Manikpara-Khalsuli Road	10.00
B) Market Link Highway Sub-Division					
Sri Ramkrishna Ghosh	Asstt. Engr.	03222- 268837	9434170287		
Susui Besra (Garbeta Sec.)	Junior Engr.		9434626002	Garbeta-C.K.Town(Via Raskundu) Palaschabri – Srinagar Rd.	22.40 28.05
				Lalgarh-Ramgarh	15.00
Sandip Bhunia (Pirakata Sec)	Junior Engr.		7586858571	Kalaberia-Pirakata-Dhansole- Lalgarh	35.00
				Ramgarh-Pingboni	6.70
Pabitra Dutta (Sadar Section)	Junior Engr.		9153022686	Keshpur-Anandapur	6.50
Biswajit Atta (C.K.Town Sec.)	Junior Engr.		9434438601	Chandrakona-Goaltore- Seranga-Simlighat	29.00
C) Jhargram High	way Sub-Divisi	on			
Sri Dipankar Halder	Asstt. Engr.	03221- 255069	9433164617		
Partha Mandal (Gopi Sec. II)	Junior Engr.		9434418613	Gopiballavpur-Nayagram Kharikamathani-Dhumsai	42.00 20.00
Suvojit Sai (Gopi Sec. I)	Junior Engr.		9474493682	Gopiballavpur-Fekoghat Gopiballavpur-Hatibari	12.00 20.00

Ranbir Hansda				Dahijuri-Binpur-Silda-Hatiari	31.50
(Jhargram Sadar Sec)	Junior Engr.		9932383668	Sevayatan-Baita-Dheruaghat	12.00
Danhir Hansda	Do			Dharsa-Belpahari	16.30
Ranbir Hansda			Do	Narayanpur-Silda	2.15
(Belpahari Sec)				Belpahari-Banspahari	23.80

#### **6.19 ACTION PLAN OF CIVIL DEFENCE DEPARTMENT**

**1.** No. of Civil Defence Volunteers / Trained CD personnel of different Blocks / Municpalities under Paschim Medinipur District :

SI. No.	Name of the Blocks / Municiapality	Name of CD Volunters / Traned CD Personnel
1.	Debra	99
2.	Pingla	71
3	Sabong	78
4.	Dantan-I	21
5.	Dnatan-II	42
6.	Mohanpur	41
7.	Daspur-I	20
8.	Nayagram	25
9.	Kharagpur-I	242
10.	Kahragpur-II	13
11.	Narayangarh	22
12.	Keshiary	37
13.	Jhargram Municipality	25
14.	Ghatal Municipality	24
15.	Midnapore Sadar Block	14
	Total	774

2. Boats which may be hired in different Blocks / Sub-Divison under Paschim Medinipur District :

SI. No.	Name of Sub-Division / Block	FRB	ОВМ
1.	S.D.O. Ghatal	01	01
2.	Daspur-I Block	01	01
3.	Sabong Block	02	02
4.	Pingla Block	02	02
5.	Narayangarh Block	02	02
6.	Sankrail Block	01	01
7.	Gopiballavpur-I Block	01	01
8.	Midnapur Sadar Block	01	01
	Total	11 Nos.	11 Nos.
9.	Civil Defence	4 no. inflatable Rul	bber Boat

			,	lexure-IA
	LIST OF NG	Os OF MIDNAPORE SADAR		
SL.N O.	NAME OF THE ORGANISATION	ADDRESS	CONTACT NO	CONTACT PERSON
1	ALL INDIA CONFEDERATION OF SC/ST ORGANISATION	C-25/3, SARAT PALLY, MIDNAPORE		
2	ALL INDIA WOMEN'S CONFERENCE	BOXI BAZAR, MIDNAPORE	9832153203	
3	ANDHARNAYAN MINORITY DEVELOPMENT SOCIETY	ANDHARNAYAN, MIDNAPORE		
4	BISWASUK SEVAASHRAM SANGHA, CHHATRABAS	DAKSHIN BENGAI, HARISHPUR, MIDNAPORE	03222 263156	
5	BLIND MADRASHA SCHOOL (PRY)	MAHATABPUR, MIDNAPUR	03222 263898	
6	CHAK MANSUR BARISREE SANGHA	PAKURIA, KESHPUR, MIDNAPORE	9434989520	
7	KALPATARU	NATUNBAZAR, KOTWALI	9932672977	
8	MAA SARBA MANGALA PRATIBONDHI PUNARBASHAN KENDRA	GARHBETA		
9	MIDNAPORE MIRJA BAZAR WELFARE SOCIETY	MIRJA BAZAR, MIDNAPORE		
10	MIDNAPORE ZILLA AKHANDA SANGATHAN	KANGSAHATI RIVER SIDE, MIDNAPORE		
11	MIDNAPUR MADHUSUDAN NAGAR CRAFT CENTRE	M.M. NAGAR, MEDINIPUR	03222 264928 9474444539	SAMITA CHANDA
12	MIDNAPUR REHABILITATION CENTRE FOR CHILDREN, HANDICAPPED SCHOOL	PALBARI, MEDINIPUR	03222 261864 03222 271490 9434055029 9609465531	DR. S. PAL
13	MIDNAPUR TOWN HANDICAPPED WELFARE SOCIETY	ALIGANJ, MIDNAPUR	03222 275211 9733742774 9732590941	
14	MIDNAPUR WEST SISTER NIVEDITA WELFARE SOCIETY	ALIGANJ KELLAPUKUR PAR, MIDNAPORE		
15	NEPURA RURAL DEV. SOCIETY	METALDANGA		
16	RURAL DEVELOPMENT ASSOCIATION	MIRJA BAZAR, GOALAPARA	03222 275309 9635957363	
17	SAHID KHUDIRAM MEMORAL SOCIETY	ANANDAPUR	9002720032	
18	SAKUNDIHA GOWRIDEVI VILLAGE DEVELOPMENT AND SOCIAL WELFARE SOCIETY	SAKUNDIHA, ANANDAPUR, KESHPUR	9434995440	
19	SUKHA KHOLA YOUTH CLUB	SUKHAKHOLA MIDNAPORE		
20	TIPIGERIA RAMKRISHNA VIVEKANANDA SOCIAL WELFARE SOCIETY	RANGAMATI, VIDYASAGAR UNIVERSITY, MIDNAPORE		
21	WEST BENGAL SC ST MINORITY WELFARE ASSOCIATION	RABINDRA NAGAR, MIDNAPORE	03222 268910 03222 271150	
22	ZILLA SAINIK BOARD	RABINDRA NAGAR, MIDNAPORE		
23	GANDHI SARAK SEVA KENDRA	STATION ROAD, MIDNAPORE		

	LIST OF NGOS OF KHARAGPUR							
SL. NO	NAME OF THE ORGANISATION	ADDRESS	CONTACT NO	CONTACT PERSON	REMARK			
1	AID FOR INTEGRATION REHABILITATION CENTRE	VIDYASAGARPUR, JAFALA, KHARAGPUR	9434991442					
2	AMBASSADOR SERVICE SOCIETY	Mission road, P.OKeshiary (Jamsole), Pin721133	03229 252839 9933425669	Dr. L.N. Jana	9474448095			
3	ARARARA NAZRUL SOCIAL WELFARE SANGHA	ARARARA, KHARAGPUR						
4	ASHAR ALO HANDICAPPED SOCIETY	KHARAGPUR	9732655183					
5	BARCHARA PROGRESSIVE CULTURAL FORUM	BARCHARA	9800557618					
6	BARMOHAN BHAGABATH NARI KALYAN SAMITY	BARMOHAN, KHARAGPUR						
7	BARNAMALA EDUL. CLUB SOCIETY	KHARAGPUR						
8	BENGAL SERVICE SOCIETY	KHARAGPUR						
9	BHANDARI SANGHA	BHANDARI, KHARAGPUR						
10	BIKASH BHARATI WELFARE SOCIETY		9674512759					
11	BIRKOTA RURAL DEVELOPMENT ORGANISATION	BIRKOTA, KHARAGPUR						
12	BLIND MADRASHA SCHOOL (PRI)		03222 263898		8653458268			
10	CHAKKUMAR ASSOCIATION FOR SOCIAL		03222 243600					
13	SERVICE	CHAKKUMAR, DEBRA	9434958200					
14	CHAPLINE CLUB	NARASINGHAPUR, DEBRA	9434161436					
15	CHILD & SOCIAL WELFARE SOCIETY	MARKANDACHAK, SABONG	03222 285096		9434004762			
16	DANTAN MANAB KALYAN KENDRA	DANTAN	9476336474					
17	DANTAN SPORTS & CLUB ASSOCIATION	DANTAN						
18	DEBRA SASANKA SEKHAR BODH NIKETAN	DEBRA	03222 243379		9732588072			
19	DR. AMBEDKAR GRAM BIKAS KENDRA	KHARAGPUR						
20	GOPALI YOUTH WELFARE SOCIETY	GOPALI, KHARAGPUR	9749539480					
21	HIJLI CITIZEN WELFARE ASSOCIATION	HIJLI, KHARAGPUR						
22	HIJLI KALYAN KENDRA	HIJLI, KHARAGPUR						
22	HITALIJORE KISHORIBALA DATABYA	HITALJORE, BALPAI,	0700054000					
23	CHIKITSALAYA	SABANG	8768254209					
24	ICHHAPUR BHRAMBANPARA SILPA NIKETAN	ICHHAPUR, KHARAGPUR						
25	JAKPUR WELFARE SOCIETY	JAKPUR, KHARAGPUR						
26	JOYPRAKAS INSTITUTE OF SOCIAL CHANGE		03222 277247 9474454356		9732753646			
27	MOTHARCHAK NABADAY KISHALAY SANGHA	MOTHERCHAK	8001026252					
28	NEW YOUNG BENGAL ASSOCIATION	KHARAGPUR						
29	NIMPURA PRATIBANDHI PUNARBASAN KENDRA	NIMPURA, KHARAGPUR	03222 233547 9475329117	SUJIT BABU	973253123			
30	PINGLA SURENDRA PRATIBANDHI	PINGLA						
31	PRABUDDHA BHARATI SISHU TIRTHA, HEAD OFFICE	KHIRINDA, PINGLA	03222 238093 9434507720	CHITTAYA RANJAN RAJ				
32	PRATAPCHAK SADANANDA YOGA ASHRAM	PRATAPCHAK, KHARAGPUR						
33	RAJNAGAR WELFARE SOCIETY	RAJNAGAR, KHARAGPUR						
34	SAINIK SISHU KALYAN SADAN		03222 275874					
35	SATHI	KHAKURDA, NARAYANGARH	03229 259388		03229			
26			0022720104	ļ	55225			

SUDINDA

SHAYMCHAK PRATIBONDHI KALYAN SAMITY SHAYMCHAK, KHARAGPUR

SUSINDA RUCHIKA SAMITY

Annexure-IB

	LIST OF NGOs OF KHARAGPUR							
SL. NO	NAME OF THE ORGANISATION	ADDRESS	CONTACT NO	CONTACT PERSON	REMARK			
38	TRILOCHANPUR ASSOCIATION FOR DEV. IN SOCIAL WELFARE	TRILOCHANPUR	9433329109					
39	TRILOCHANPUR SRI RAMKRISHNA ASHRAM	TRILOCHANPUR, SIJGERIA, DEBRA	9933787065					
40	YOGACHARYA VIVEKANANDA SEBA SAMITY	YOGACHARYA, KHARAGPUR						

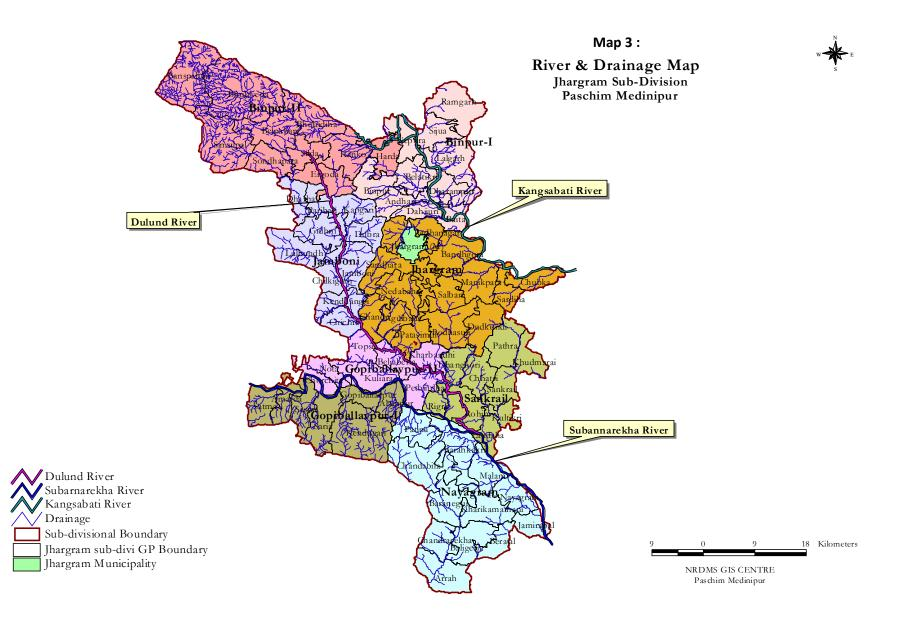
# LIST OF NGOs OF JHARGRAM, PASCHIM MEDINIPUR

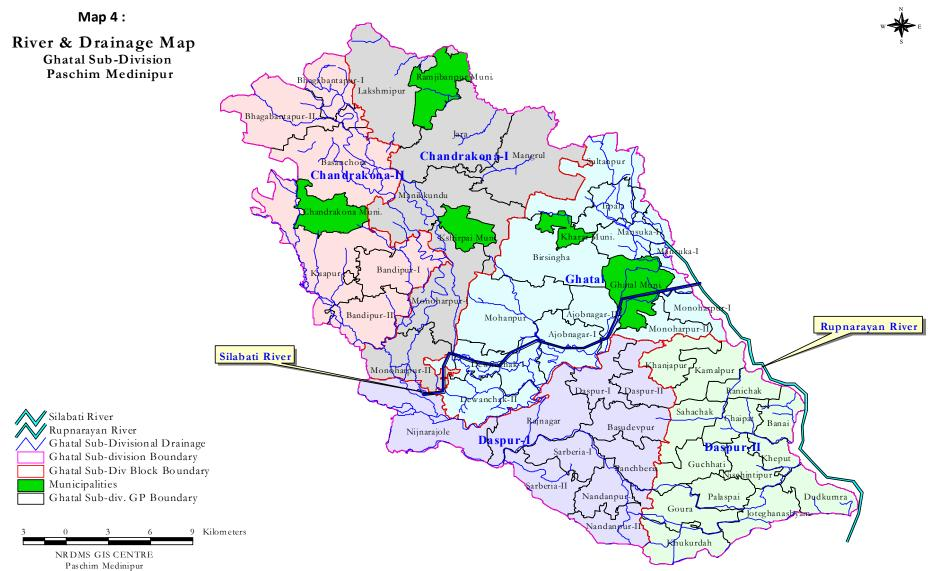
	LIST OF NGOS OF JHARGRAM, PASCHIM MEDINIPUR								
SL. NO.	NAME OF THE ORGANISATION	ADDRESS	ACTIVITIES	CONTACT NO	CONTACT PERSON				
1	AMRATALA SAMAJ KALYAN KENDRA	BELPAHARI, JHARGRAM	HOME FOR CHILDREN (BOYS & GIRLS)	9647004706	SUNIL MAHATA				
2	BACHURDORA SOCIAL DEVELOPMENT SOCIETY	BACHURDOBA, JHARGRAM	AWARENESS ON HEALTH RELATED ACTIVITIES	-	P.K. MAHATA				
3	BHARAT SEVASHRAM SANGHA RURAL DEVELOPMENT CENTRE	PUKURIA, JHARGRAM							
4	BIKAS BHARATI WELFARE SOCIETY	BIKASHGARH, PO- GARHSALBONI, JHARGRAM	1) DESTITUTE HOME FOR PHYSICALLY HANDICAPPED 2) PHYSIOTHERAPY CENTRE FOR HANDICAPPED 3) TEN BADED HOSPITAL FOR ALL	9674512759 03221 205728 256082(F) 033 22431787	BASUDEB BHATTACHARJ EE				
5	CHANDABILA TAPABAN NABA JAGARAN ARANYA DUHITA UNANYAN SAMITI	BANKATA, 721125, CHANDABILA, NAYAGRAM	ADULT EDUCATION	9932006746	SAKUNTALA MAHATO				
6	DAKSHINASOLE PALLY UNNYAN SAMITI	DAKSHINASOLE, PO- ATHANGI, GOPI-I, PIN- 721506	1) FREE COACHING CENTRE FOR TRIBAL 2) FREE MEDICAL CHECKUP (THRICE IN A YEAR) 3) SPORTS 4)CULTURAL PROGRAM 5) PLANTATION 6) SKILL DEVELOPMENT FOR TRIBAL 7) MGNREGA AWARNESS PROGRAMME	9679382614	SUBRATA KUMAR MANDAL				
7	GOHALDIHA JATI UPAJATI BLUEBIRD WOMENS WELFARE CENTRE	GOHALDIHA, PO- KHARIKA MATHANI, NAYAGRAM	1) EDUCATIONAL, CULTURAL & HEALTH FOR CHILDREN OF SC/ST	9932105273	P. SAHU				
8	JANASIKSHA PRASAR SAMITY	RAGHUNATHPUR, JHARGRAM	1) LITERACY 2) SANITATION 3) SHORT TERM VOCATIONAL TRAINING CENTRE	9474446617					
9	JHARGRAM HUNGER SEVA SOCIETY	NUNNUNGERIA, JHARGRAM							
10	KALPATARU	BELPAHARI, JGM	1) COTTAGE HOME	9932672977					
11	KHAYARBONI VIDYASAGAR PALLI UNNAYAN MAHILA SAMITY	KHAYERBONI, MONITIPA, MOHANPUR							
12	LOKAYATA SANSKRITI PARISHAT	BACHURDOBA, JHARGRAM		-					
13	MANAB KALYAN YOGASHRAM	BHAGABANDHVIA, SILDA		-					
14	MANIKPARA PEOPLES DEVELOPMENT SOCIETY	MANIKPARA, JHARGRAM	MICRO FINANCE	-	HIRALAL MAHATA				
15	MANIKPARA SWAMI VIVEKANANDA AGRILCULTURAL DEV. SOCEITY	SARDIHA, PO- CHINGURKOSA, JHARGRAM, PIN-721513	1) EDUCATIONAL SCHOOL FOR SC/ST/OBC & MINORITY CHILDREN (NUR-IV), 2) HEALTH PROGRAM (EYE SCREENING CAMP), 3) DISASTER MANAGEMENT TRAINING, 4) THELASEMIA DETECTION	9732549766	GOUTAM KR. BHAKAT				
16	NANDANPUR DIBAKAR GHOSH SMRITY SAMMELANI	AMDAI, JHARGRAM	ac: 1/2]	-					

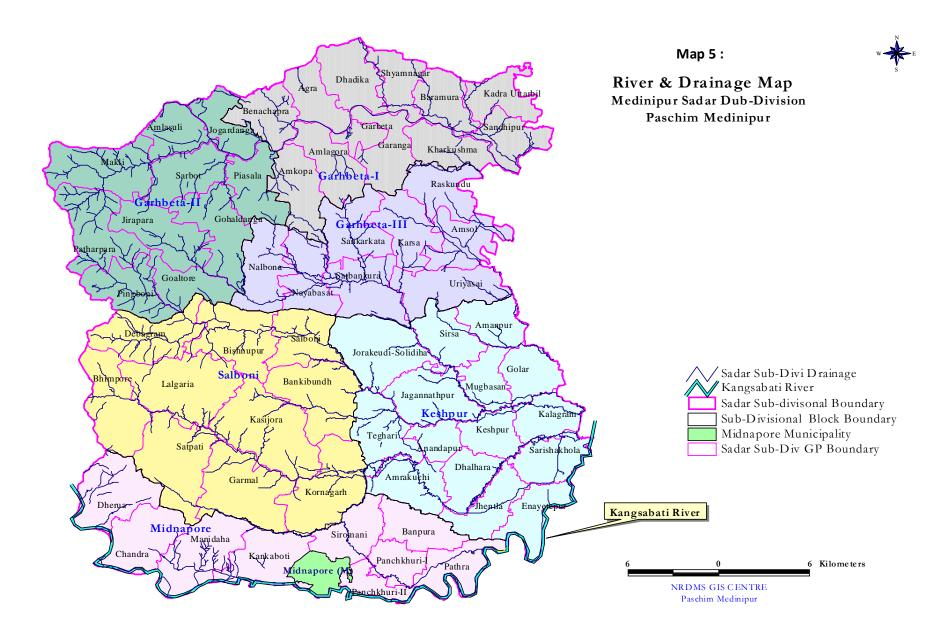
	LIST	OF NGOs OF JHARG	RAM, PASCHIM MEDINIP	UR	
17	NARI SIKSHA SAMITY	VIDYASAGAR BANI BHAVAN JHARGRAM			
18	NIVEDITA GRAMIN KARMA MANDIR	MANIKPARA, JHARGRAM	1) SAA HOME 2) COTTAGE HOME	03222 232223 9434230137	DEBASIS BANERJEE
19	PASCHIM MEDINIPUR LOKAHITA SAMAJ	JHARGRAM			
20	RAGHUNATHPUR SPOTLIGHT SOCIETY, WWW.RAGHUNATHPURSLS .ORG	RAGHUNATHPUR JHARGRAM	1) AWARNESS-ENVIRONMENT AND WOMEN & CHILD DEVELOPMENT. 2) MGNREGA PROG 3) EDUCATION-COMP TRAINING FOR SELFEMPLMENT	8900360141	DEBABRATA SATPATI
21	RURAL DEVELOPMENT ASSOCIATION	RAZA BAZAR, JHARGRAM	1) SELFHELP GROUP (PROMOTION, LINKAGE)	9635957363	NANDINI BASU
22	SEOTI	GOPAL ASHRAM		-	
23	SEYANTAN KALYAN KENDRA	SEYANTAN, JHARGRAM	1) HANDICAPPED SPECIAL SCHOOL FOR MR, HI 2) VOCATIONAL TRAINING UNIT, 3) RESIDENTIAL SCHOOL FOR 5-18 YRS BOYS & GIRLS (SC/SC/OBC)	9609050702 9434989982	RABINDRANAT H HUI
24	SUCHETANA (WOMEN'S ORGANISATION	138/8, GHORADHRA, JHARGRAM, PIN-721507	1) SELFHELP GROUP (NABARD) PROMOTION, LINKAGE, VOCATIONAL TRAINING 2) ANTI TRAFFICKING 3) CHILD MARRIAGE PREVENTION	9735449645	SWATI DUTTA
25	SHITALPUR NATUNSAI VIDYASAGAR JATI UPAJATI RURAL WELFARE ASSOCIATION	SHITALPUR, PO+PS- NAYAGRAM,	1) EDUCATION FOR SC/ST	9647126062	SUVENDU KUILA
26	TARUN SANGHA	PHAKIRCHAK, BARABARI			
27	TRIBENI JANAKALYAN ORGANISATION	GOPI-I	1) AMBULENCE SERVICE 2) EYE SCREENING CAMP 3) GANABIBAHA	9932635689	

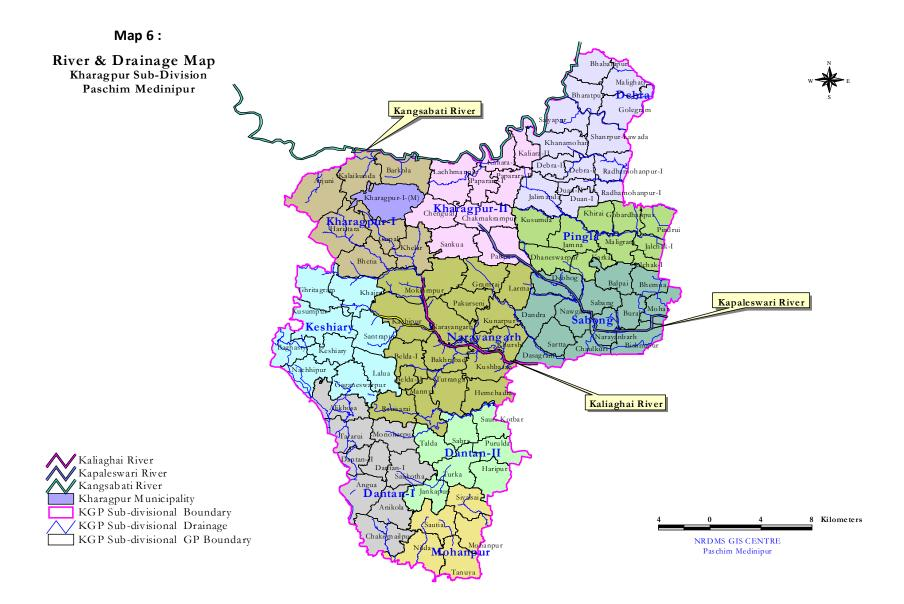
	LIST	OF NGOs OF GHATAL		
SL. NO.	NAME OF THE ORGANISATION	ADDRESS	CONTACT NO	CONTACT PERSON
1	ALAKENDU BODH NIKETAN RESIDENTIAL	KHIRPAI, GHATAL		
2	ALOKENDU BODH NIKETAN.	KHIRPAI, GHATAL	3225240441	
3	BALA PRAYAS WELFARE SOCIETY	CHANDRAKONA TOWN, GHATAL	9932737063	
4	BENAI BIJOY KRISHNA RURAL DEV. SOCIETY.	DASPUR, GHATAL	9836187176	
-		DALIMA BARIS, P.O- JAYANTIPUR, P.S-	9434153637	
5	CHANDRAKONA SARADA SEVA SADAN.	CHANDRAKONA. GHATAL	9332337691	
6	DASPUR BETHEL LIGHT MISSION	DASPUR, GHATAL		
7	DHAMKURA RURAL & URBAN DEVELOPMENT ORGANISATION.	VILL+P.O- CHANDRAKONA-II, GHATAL	03225267079 9474597766	
8	GHATAL MAHAKUMA SAMAJIK SURAKSHA	KUSHPATA, GHATAL	9932255595	
9	GHATAL MAHAKUMA TAPSHIL O ADIBASI KALYAN SANGHA.	KUSHPATA, GHATAL	8001887315	
10	HARISINGHAPUR SATYANARAYAN SANGHA	HARISINGHY, GHATAL		
11	INSTITUTE OF SOCIO ECONOMIC DEVELOPMENT FOR HANDICAPPED & STREET CHILDREN.	GHATAL		
12	ISWARCHANDRA MEMORIAL EDUCATION SOCIETY	VILL+PO- DASPUR, GHATAL	03225253544 9732536102	
13	KAJI NAJRUL RURAL WELFARE SOCIETY.	TATAPUR, NAKRRBAG, CHANDRAKONA-I, GHATAL		
14	LOKA SEVA PARISHAD	KHIRPAI, GHATAL	03225260301 9732770932	
15	MAHATMA RURAL DEV. SOCIETY	KONNAGAR, GHATAL, GHATAL		
16	NEED WELFARE SOCIETY.	KHIRPAI, GHATAL	9547499060	
17	NIMBARK MATH PRATIBANDHI SIKSHA KENDRA (HOME)	DASPUR, GHATAL	03225 253296 9434690809	SUBHAS SARAN DEV MAHANTA
18	NIMBARUN MATH SEVA SAMITY TRUST (NGO)	BAIKANTHAPORE, DASPUR-I, GHATAL	03225253296 9434690809	SUBHAS SARAN DEV MAHANTA
19	SARBIK GRAM BIKASH KENDRA (GANDHI MISSION)	DASPUR, GHATAL	03225254237 9434015356	
20	SOCIAL WELFARE & RURAL DEV. SOCIETY	KONNAGAR, GHATAL		
21	SOCIAL WELFARE & RURAL DEVELOPMENT SOCIETY	KONNAGAR, GHATAL		
22	SREE BORA VIVEKANANDA SANGHA.	DASPUR-I BLOCK, GHATAL	9732911535 9681304069	
23	SRI SRI SARADA ASHRAM	GOPINATHPUR, PO-RAMNAGAR GOPINATHPUR	9475327012	
24	SUBHADRA ANATH ASHRAM		8145038981	
25	UHMESHAYAN SOCIETY FOR THE MEHTALLY HANDICAPPED	NIMTALA, GHATAL	9434372647 9474742696	

Г









# Gram Panchayat Level Contact Persons Ghatal Sub-Division

Annexure-II-C

Name of	GP	Executive Assista	nt	Secretary		Asha (any 1	.)
Block	Gr	Name	Phone No.	Name	Phone No.	Name	Phone No.
	Sultanpur	Satyanarayan Chatterjee	9732958485	Santipada Ghosh	9800280623	Anima Roy	915309756
	Irhpala	Kinkar Banerjee	9679175491	Ashok Patra	9735662909	Anima Sanki	9800548388
	Mansuka-I	Asim Ghosh	9735320171	Prabodh Jana	9732648024	Basanti Dolai	9735535470
	Mansuka-II	Biswanath Adak	9679811955	Brajomohan Sannyasi	9932954204	Susama Hazra (Samanta)	9732836505
	Birsingha	Arup Roy	9800032677	Arun Kr. Bhakta	9564463453	Basanti Bhuina (Roy)	9735586273
Ital	Mohanpur	Asit Dutt	9609168852	Sd. Mansur Ali	9732620179	Jasoda Jal	9647231107
Ghatal	Dewanchak-I	Saizad Ali Khan	9933464921	Mahadeb Pradhan	9734849020	Bijali Digpati (Singha)	9733333663
Ū	Dewanchak-II	Ashis Saha	7602441234	Kamal Maity	9800365642	Jharna Roy (Patra)	9679088582
	Ajabnagar-I	Ashok Bag	9732780670	Anup Adhikary	9932338830	Jayanti Rana (Mondal)	9933427470
	Ajabnagar-II	Sunil Roy	9333876341	Nabakumar Samanta	9547361172	Amita Karak	8670483889
	Monoharpur-I	Paramananda Singh	9733532146	Ajay Kr. Pal	9732605006	Chandana Maji	9564026936
	Monoharpur-II	Sk. Aminul Islam	9933401129	Shyamsundar Pandit		Alpana Dolai,	8145159551
	Nijnarajole	Mathur Chakrabarty	8001859585	Sk Mukhtar Ahmed	9732934311	Rekharani Dolui	9679095875
	Rajnagar	Purusottam Mishra	8972877376	Ranjit Bayen	7797324201	Sushama Mishra (Batabyal)	7872760094
	Sarberia-I	Ajit Bardolui	9735568298	Sk Mirjafar Rahaman	9733911589	Pratima Goswami	9593189362
7	Sarberia-II	Ranjit dolui	9564053248	Swapan Das	9775285664	Mousumi Ghosh	9733732040
Daspur-l	Nandanpur-I	Sk Imran Ali	9800499212	Shantipada Dolui	9933534367	Sushama Patra	7872759846
Das	Nandanpur-II	Joydeb Dhara	7407975090	Sabitabrata Maity	8016656242	Asima Manna(Dinda)	9933591805
	Panchberia	Madhusudan Samanta	9775648172	Shaktipada Khanra	9476165717	Purnima Pakhira	9933407637
	Basudebpur	Nandadulal Guchhait	9933790604	Kalipada Saha	9933607649	Manika Chakrabarty	9734820554
	Daspur-I	Niranjan Patra-in-Charge	9932785197	Paresh Bera	9734661460	Rina Khanra(Shee)	9733932414
	Daspur-II	Niranjan Patra	9932785197	Mritunjoy Mandal	9002003888	Rina Maity (Samanta)	9732914705
	Khanjapur	Somnath Pandit (E.A In Char.)	9679461110	Somnath Pandit	9679461110	Rupali Chakraborty	9635177603
	Kamalpur	Prabhas De	9734842671	Asim Kumar Mal	7797391910	Namita Paul	8900265696
	Ranichak	Mahammad Ali Khan	8967313216	Sunil Acharya	9732621017	Not Engaged	-
	Sahachak	Sk Habibur Rahaman	9647275519	Shakti Pada Patra	9732709621	Rita Si	8967046682
	Chaipat	Tuhin Subhra Maity	9932257725	Madan Mohan Samanta	9732747058	Nipa Pradhan	9734669525
=	Benai	Amit Acharya (E.A In Charge )	8145491611	Amit Acharya	8145491611	Aparna Mandal	9647465828
Daspur-ll	Kheput	Sk.Bahadur	9732710029	Sudhansu Shekhar Adak	9733978004	Banashri Saha	9733609266
Das	Nischintapur	Kuntal Rit	9434978279	Ashoke Nayak	9932949690	Kakali Maity	9647327368
	Gochhati	Mahadeb Karan	9749137278	Lakshmi Narayan Mondal	9547536357	Mithu Bera	9932724493
	Palashpai	Prasenjit Samanta.	9831927425	Nisith Kumar Bose.	9830321603	Banasri Ghorai	9609425095
	Goura	Kamales Goswami	9153097414	Biswadeep Singha	9733904333	Dipa Bera (Mondal)	9635073802
	Khukurdaha	Gobinda Charan Maji	9932751258	Avoyananda Das	8798121331	Krishna Samanta	-
	Joteghanashyam	Madhusudan Bera	9932150382	Bhabasindhu Ghanti	9547229060	Dipali Bhowmick	9734895626
	Dudkomra	Manas Bhaumik (E.A In Charge	9732894465	Manas Bhaumik	9732894465	Manju Guchhait	9933608749

Name of	GP	Prani Bondhu (an	y 1)	M.R. Dealer (a	ny 1)	Active Social V	Vorker
Block	GP	Name	Phone No.	Name	Phone No.	Name	Phone No.
	Sultanpur	Rajib Chakraborty	9733828027	Swarup Roy	9732999850	Soumen Panda	9434413923
	Irhpala	Pranokrishna Haldar	9800220724	Nandadulal Debpradhan	9733629501	Bikash Das	9932831788
	Mansuka-I	Sanjay Samanta	8145987838	Sankar Deb Barman	9932725851	Rina Ghorai	9800548285
	Mansuka-II	Tustanath Bayen	9933642838	Banshibadan Mondal	9932784918	Santanu Bera	9609257103
	Birsingha	Sanjat Ghosh	9932545056	Sudip Das	9333775624	Mrinal Singha	9734813239
tal	Mohanpur	Subhasi Ghosal	9333766850	Mirza Jaiul Islam	9733824522	Kartick Mondal	9434895380
Ghatal	Dewanchak-I	Soumen Bag	9733638725	Shyamal Bag	7602645601	Bikash Kar	9732727433
0	Dewanchak-II	Gorachand Samanta	9732637481	Gour Bera	9609225370	Muruli Das	9647477938
	Ajabnagar-I	Sumanta Dhara	9734625675	Bidhan Roy	9732719887	Arun Maity	9679175478
	Ajabnagar-II	Sambhunath Mondal	9733828240	Nimai Ghosh	255311	Dilip Maji	9433202352
	Monoharpur-I	Amiya Guchhait	9732601783	Haradhan Das	205812	Subhankar Santra	9733769197
	Monoharpur-II	Jagadish Chakraborty	9933386939	Dhira Banerjee	9732747845	Suvendu Hazra	9775021972
	Nijnarajole	Shubhasis Maity	9932778926	Goutam Bhunia		Ashoke Maity	9932568793
	Rajnagar	Swapan kr Chottopadhya	9732617840	Haripada Bera		Tulu Maity	9732718132
	Sarberia-I	Madhusudan Chakrabarty	9733874951	Tapan Bhowmik	9732620770	Tapan Dandapat	9932252936
-	Sarberia-II	Manas Kr Mourh	9733732040			Ranjan Mandal	9933593254
Daspur-l	Nandanpur-I	Pushpa Ranjan Goswami	9932923784	Sabir Ali	9932508125	Shaktipada Jana	9933700824
Jası	Nandanpur-II	Sambhunath Manna	9932988264				
	Panchberia	Sibnath Das	9932776005				
	Basudebpur	Arun poria	9932254390			Pintu Banerjee	9732749807
	Daspur-I	Avijit Chakrabarty	9933997752	Bappa Porey	9732616481	Binodebihari Debnath	9732894838
	Daspur-II	Ajay Chakrabarty	9932544378	Soumen Chakrabarty	9732747370	Shanti charan Chaterjee	9775133613
	Khanjapur	Niranjan Maji	9732722925	Manik Ch. Maity	9734352744	Nirmalendu Bera	9933929731
	Kamalpur	Ananda Samanta	9933998564	Amal Maity	9732655382	Bishnupada Das	9800365037
	Ranichak	Ajit Senapati	9933998802	Biswajit Samanta	9732630482	Badal Adak	8972152368
	Sahachak	Uttam Porey	9732773927	Madan Ch. Paul	9933324294	Asraful Mallik	9933400721
	Chaipat	Subhas Bera	9732915249	Baidyanath Paul	9434417846	Jiten Nayek	8001338686
=	Benai	Palash Kapas	9732637275	Krishnapada Nayek	9932595350	Ranjit Bhowmick	9732718362
Daspur-II	Kheput	Ganesh Pal	9734549424	Tapan Mondal	9732623188	Mahammad Rejjak	9732639591
lasp	Nischintapur	Susanta Sasmal	-	Ranjit Mondal	9564726204	Basdeb Chakraborty	9735679778
	Gochhati	Pranab Sasmal	9932724493	Bimal Maji	9932985096	Parimal Das	9735494646
	Palashpai	Jayanta Sau	9732747060	Biswanath Bhukta	9732718040	Anjan Kr Sengupta	9433493448
	Goura	Arun Kulavi	8373886181	Aloke Nayek	9932907858	Tapan Dhara	9732881904
	Khukurdaha	Kamal Panja	9933401726	Padma Panja	9933401726	Banamali Jana	9002227782
	Joteghanashyam	Sasanka Sekhar Si	9407603423	Madan Ch. Maity	7407342425	Susanta Sasmal	9732535114
	Dudkomra	Purnya Paul	7602433890	Lalmohan Dolai	9732674539	Ganesh Ch. Chakraborty	9732911535

Name	e Executive As		istant	stant Secretary			Asha (any 1)		
of Block	GP	Name	Phone No.	Name	Phone No.	Name	Phone No.		
_	Laxmipur	Sankar Bag	9733960614	Nikhilesh Palui	9932229633	Bandana Chatterjee	9547363440		
na-	Jara	Swapan Pandit	9333278153	Swapan Pandit	9333278153	Hira Pan (Mondal)	9933745548		
rakona	Mangrul	Manas Adhikari	7797018247	Swarup Dewan	7932564119	Bharati Das	9735290427		
ndr	Manikkundu	Basudeb Saren	9932384450	Joydeb Dhara	9933728126	Subhra Ghosh	9593484652		
Cha	Manoharpur-I	Sukumar Roy	9732893539	Sukumar Maji	9149246296	Sabita Poriya	9733864232		
Ŭ	Manoharpur-II	Asim Sarkar	9775035421	Ramesh Das	9609119592	Asha Adak	9734330638		
_	Bhagabantapur - I	Tapan Kumar Samui	9732857158	Tapan Kumar Dolai	9609127509	Chaina Pal	9775559562		
na-l	Bhagabantapur - II	Gurudas Manna	9474304547	Pradip Kumar Roy	9933693908	Subhra Chatterjee	9002432128		
akor	Basanchora	Vacant	-	Shyamal Kumar Roy	8926514294	Kakali Mallick	8016020041		
ldra	Kuapur	Suchand Ghosh	9732682318	Nabin Chandra Batul	9735453618	Saraswati Roy	8972948642		
Char	Bandipur - I	Pradyamny Mondal	9564007016	Vacant	-	Diptikana Ghosh	8001175609		
0	Bandipur - II	Madan Chandra Samanta	9775506385	Utpal Banerjee	9800472962	Kaberi Kha	9547826089		

Name		Prani Bondhu (an	y 1)	M.R. Dealer	[.] (any 1)	Active Social W	orker
of Block	GP	Name	Phone No.	Name	Phone No.	Name	Phone No.
_	Laxmipur	Srikanta Paul	8145505938	Tarak Roy	9933542026	Manamohan Chowdhury	9732784002
na-	Jara	Sanjit Roy	9933086692	Debangsu Ghosal	9732713310	Ashish Roy	7872288378
Chandrakona	Mangrul	Madhusudan Pan	9735583236	Ajoy Ghosh	9732933519	Ananta Ghosh	9733666997
ndr	Manikkundu	Sachinandan Ghosh	9732856517	Arup Mandal	9732607916	Intaj Alam	9332662799
Chai	Manoharpur-I	Kartick Ch. Dolbera	9735877449	Bivash Panja	9733565667	Ranjit Chakraborty	8001687547
	Manoharpur-II	Sudip Bhunia	9732811274	Mohan Barman	9734620170	Suraj Pradhan	9647275190
=	Bhagabantapur - I	Habibur Rahaman Mondal	9932602343	Ismail Khan	9732900910	Satykinkar Pal	9647203364
	Bhagabantapur - II	Totan Chowdhury	9932953202	Laxmikanta Ghosh	9933864289	Ramkrishna Roy	9002647467
akoi	Basanchora	Swarup Santra	9932725146	Tarapada Ghosh	9933746297	Paritosh Kole	9933086794
Chandrakona	Kuapur	Tapas Roy	9933652912	Haradhan Paul	9733939939	Sanjit Midya	9476108466
char	Bandipur - I	Pathik Ghosh	9933728986	Susanta Samanta	9932753769	Gangadhar Mondal	9933066878
0	Bandipur - II	Anshuman Hazra	9932523976	Amit Karak	9933526211	Hiralal Ghosh	9635375356

#### Annexure-II-B

## Gram Panchayat Level Contact Persons Jhargram Sub-Division

Name		Executive As	sistant	Secretary		Asha (any	Asha (any 1)	
of Block	GP	Name	Phone No.	Name	Phone No.	Name	Phone No.	
	Dudhkundi	K .Mohan babu	9933696586	Bhakti Mahata	9732534554	Gouri Mahata	9647371771	
	Sardiha	Subal Chandra Shit	9933611421	Arun Kumar Das	9932786590	Dipali Pradhan (Singha)	9564422861	
	Radhanagar	Saktipada Maity	9735216481	Pabitra Mahata	9734458425	Arpita Mahata	9933923860	
	SAPDHARA	Tarapada Barman	9734835192	Dipak Kumar Mahata	9735753881	Aparna Mahata	9647208052	
	Aguibani	Lalmohan Das	9002988832	Jayanta Kumar Singha	9933141246	Papiya Giri	9933149572	
E	Lodhasuli	Animesh Karak	9475257082	Laxmikanta Dolai	9635111969	Kalyani Rana	9593484092	
Jhargram	Manikpara	Supriya Mondal	9434991321	Nilmoni Mahata	9474304881	Kalpana Mahata	7797153931	
Jha	Salboni	Manoj Kumar Shit	9932843556	Sachindra Nath Rakshit	9732551286	Prabhati Mahata	9679642146	
	Chubka	Dulal Chandra Bera	8348329819	Dulal Chakraborty	9475818101	Jhuma Mandal	9732490100	
	Nedabahara	Bimalesh Mandl	9732710479	Samilal Hembram	9932782203	Kalindi Saren	9775085271	
	Patasimul	Saheb Ram Murmu	9732748800	Bidyut baran Giri	9933303796	Runu Chatyal	9933074357	
	Bundhgora	Tapan Kr. Bera	9733604381	Ambika Mahata	7407885131	Namita Mahata	9564261444	
	Chandri	Vacant	NA	Tusar Kanti Sing	9933141246	Falguni Mahata	9002832990	
	Dharsa	NIL	NIL	Ajit Kumar Dutta	9732582896	Gita Rani Pal (Singha)	9564842725	
	Parihati	Swrup Ghosh	9932687054	Achintya Kar	9732720305	Bela Patra	9932733320	
	Kapgari	-	-	Banamali Nayek	9647363442	Chunibala Hansda	8145381248	
	Gidhni	Bikash Baidya	9883332298	Ashoke Das	9474447384	Munmun Mitra(Bisal)	9564563240	
Jamboni Block	Lalbandh	Kasinath Mandal	9474714383	Rajib Ganguli(Secy-in- charge)	9800172951	Ruibari Murmu	8001886499	
uou	Chilkigarh	Guhiram Bisui	9732582128	Bibhuti Bhusan Mahata	9800771159	Puspa Mahata		
Jamk	Dubra	Somnath Das Adhikari	8900257698	NILL	NILL	Sohagi Saren	9564015576	
	Jamboni	Satyajit Giri	9775576680	Ashoke Das	9474447384	Mala Sarangi	9609397926	
	Kenddangri	Somnath Das Adhikari	8900257698	Haren Patra	9434988395	Promila Mahata	7797034096	
	Chichra	Sanjoy Sahu	9800115586	Arun Kr. Dutta	9933455613	Jharna Kar	9679910120	

Name of		Prani Bondhu (	any 1)	M.R. Dealer (	any 1)	Active Social V	Vorker
Name of Block	GP	Name	Phone No.	Name	Phone No.	Name	Phone No.
	Dudhkundi	Vacant	-	Sanat Mahata	9647687559	Tapan Mahata	9564074310
	Sardiha	Sanjoy Khan	9474445242	Mrityunjoy Mahata	9749187743	Sambhu Mahata	9732659790
	Radhanagar	Arun Das	9002755950	Natabar Mahata	9832719358	Laxmikanta Mahata	9609345930
	Sapdhara	Ghaneswar Das	9434418597	Sailesh Mahata	9732736467	Binode Mahata	9733680905
	Aguibani	Vacant	-	Ramkrishna Bayen	9932506897	Kiranmoy Giri	9609411533
Jhargram	Lodhasuli	Laxmikanta Mahata	9800846868	Chandan Kr. Some	9475507973	Hemanta Mahata	9635629798
argr	Manikpara	Prabir Mahata	9474599389	Biplab Acharya	9002684719	Debasish Banerjee	9434230137
Jha	Salboni	Vacant	-	Malati Mahata	9932102127	Naren Mahata	8001942421
	Chubka	Tapan Chowdhury	9434243608	Subrata Ghosh	9474900248	Chandi Charam Mandal	9732503350
	Nedabahara	Bibekanda Patar	9593484023	Tapas Mahata	9733533510	Manik Murmu	9733597561
	Patasimul	Bhakti Mahata	9932958153	Chittaranjan Mahata	9932660557	Anil Sabar	8248847192
	Bundhgora	Sajahan Sk	9002711706	Pratap Sing	-	Kalyani Mandal	8927216364
	Chandri	Vacant	-	Tanmay Das	9800810421	Dulal Maduli	9933578131
	Dharsa	Bhajan Mandi		Mantu Dutta	9679774120	Ajoy Dutta	8670893838
	Parihati	Etim Ali	9732804843	Shib Charan Patra	8101775487	Bimal Hatui	9732701658
~	Kapgari	Tapan Chattaraj	9732342129	Bhabani Mahata	8967852470	Amar Chattaraj	8972146626
Jamboni Block	Gidhni	Ranjit Kumar Mahata	8001039958				
i B	Lalbandh	Mansaram Gope	9593435861	Rudra Kumar Mahata	9474090787	Pannalal Hansda	9775088872
bor	Chilkigarh	Krishna Prasad Mahata	9733760971	Samir Dutta	9609266777	Parimal Mahata	8348715034
am	Dubra	Mangal Rana	9932499260	Kalyan Mahata	8768413632	Hena Satpathy	9002890917
	Jamboni	Swadesh Mahata	9933690384	Raju Panda	9732720277	Swadesh Patra	8972942580
	Kenddangri	Khitish mahata		Parimal Mahata	9732965929	Bhabesh mahata	8145541569
	Chichra	Biman Mahata	9733521534	Asit Saha	9800242805	Subhrangshu Kar	9474599963

Name of		Executive As	sistant	Secretary		Asha (any 1)		
Block	GP	Name	Phone No.	Name	Phone No.	Name	Phone No.	
	Binpur	Vacant	N/A	Ajit Laha	9434711242	Sandhya Nayek	9734624814	
Ir-I	Belatikri	Ashim Ghosh	9932879531	vacant	N/A	Susama Das	9733838472	
	Andharia	Palash Bhuain	9547212188	Sunil Das	9434992892	Saraswati Pratihar	9800167813	
	Dahijuri	Vacant	N/A	Dibyendu Karan	9434944664	Jaya Das Mahanta	9932091183	
	Baita	Ujjal Mukherjee	9564579064	Bibhuti Chalak	8016153139	Sampa Sen Gupta	9733500906	
Binpur-l	Dharampur	Harisadhan Pramanik	9735789169	Hasibur Rahaman	9733663935	Jayanti Majhi	8670416333	
	Lalgarh	Purna ch. Murmu	9732797321	Siddharath Mandal	9932785443	Mantu Dasgupta	9933710645	
	Sijua	Gourhari Maity	9800509343	Swapan Chalak	9775147975	Madhuchanda Saren	9932638484	
	Ramgarh	Kinkar prasad Adya	9593457385	Ashish kr. Dan	9932833113	Parvin Begam	9800775508	
	Nepura	Bapan Ojha	9732490464	vacant	N/A	Chandana Pratihar	9679409065	
	Banspahari	Tarachand Saren	9002417180	Tarachand Saren	9002417180	Laxmi Mahata		
	Simulpal			Siddhartha Mandal	9775286396	Sitamoni Mandi		
	Belpahari	Phatik Ch. Mahata	9933020808	Prasanta kr. Mondal	9474575587	Purnima Pandey		
_	Bhelaidiha	Pradip Mandal	9732445049	Asis Nad	9732585240	Malati Tudu		
Binpur-II	Kanko	Sourav Pal	9002661628	Pradip Kr. Ganguly	9732719166	Bandana Pal		
inp	Bhulaveda	Tarak Ch. Dandapat	9564046679	Ranjit Patra	8116113838	Astami Munda		
В	Sandapara	Sudarshan Mandal	9775647525	Jagabandhu Pal	9564670666	Renuka Dutta		
	Silda	Jibanananda Das	9775197757	Jibanananda Das	9775197757	Ruma Dey		
	Ergoda	Tarun Kanti Mahata	9153838036	Tushar Kanti Singha	9800268224	Arati Nayek		
	Harda	Kabir Munsi	9933588270	Chittaranjan Das	9475430627	Manju Mudi		
	Satma	Sukumar Mahata	7872159369	Bidyaut Khamri	9932541033			
Ľ,	Amarda	Sanjoy Bid	9733980984	Dulal Chandra Rauth (Addl. Sahayak)	9932541033	Sujata Shit	9679148829	
Gopiballavpur-l	Sasra	Samay Murmu	9547979358	Sasanka Sekhar Ghosh	9002278699	Sonali Das (Ghosh)	9800555396	
ibal	Saria	Saugata Bhunia	9800809234	Naresh Murmu (Addl. Sahayak)				
ido	Gopiballavpur	Balaram Mandi	9432889210	Saktipada Paira	9800959914	Bandana Saha	8972154670	
U	Alampur	Akhil Mahata (N.S.)	9933747667	Bankim Ghosh (Sahayak)				
	Kendugari	Rabi Hembram	9933859972	Patit Paban Giri				

Name of	GP	Prani Bondhu	any 1)	M.R. Deale	er (any 1)	Active Social W	/orker
Block	GP	Name	Phone No.	Name	Phone No.	Name	Phone No.
	Binpur	Gunadhar Mahata	9732537506	Ajit Patra	9733523233	Biswajit Mandal	9635391174
	Belatikri	vacant	N/A	Gouranga Pratihar	9872123175	SK Zakir	9547947486
	Andharia	Asit Kr Mandal	9735558658	Ranjit Nayaek	8145318980	Tarun Pratihar	9932550136
<del>.</del>	Dahijuri	Debendranath Sahis	9933829983	Manjushree Kandu	9641503809	Sk Naimuddin	9333126984
Binpur-I	Baita	Rabi Ranjan Dandapat	9735551744	Asish Das	8967220683	Laso Hembram	9800735940
Sinp	Dharampur	Khokan Ch Mahata	9932734669	Sukdev Goswami	9679152051	Dilip Mahata	8967559965
	Lalgarh	Ujjwal Dandapat	9564071194	Tuhin Subhra Tewari	9002756431	Banabihari Roy	9932231688
	Sijua	Khokan Pratihar	9733914350	Basudev Kundu	9933887415	Asish Kundu	9800084310
	Ramgarh	Timir Baran Roy	9933183516	Bani Bikash Nandi	9434414898	Manik Baskey	9735864296
	Nepura	Haripada Jhanp	9547805541	Guiram Mallick	9434959725	Kartik Bag	9679414577
	Banspahari	Sanatan Mahata	9609490959	Subhendu Mandal	9732702452	Laxmi Mura	9679301665
	Simulpal	Ganesh Kisku	8001886080	Gopal Halder	8768173569	Pradip Kr. Sing	9933611610
	Belpahari Nepal Ch. Mahata	9434627450	Sanjoy Halder	9932322157	Narahari Bardhan	8509354297	
		•	8016554120				
=	Bhelaidiha	Aditya Mahata	9732976810	Banalata Sahoo	9732167332	Bigha Hansda	9734301119
Binpur-II	Kanko	Arup Nandi	9434944236 9932322016	Kingsuk Patra	9933455425	Uday Mallick	9932832031
B	Bhulaveda	Parimal Mahata	9732390919	Barun Mahata	9732999950	Ananda Mahata	9002964378
	Sandapara	Dhananjay Mahata	9733516069	Guiram Pal	8001467908	Prabir Pal	8001982708
	Silda	Ramlal Saren	9732144769	Tapan Mallick	9732874144	Amitabha Chakraborty	9732844486
	Ergoda	Dilip Mahata	9932787165	Bijoy Pratihar	9933140547	Lalit Mahata	9733751777
	Harda	Prakash Dandapat	9734546574	Anil Pratihar	9733976408	Joypal Mandi	9800279173
	Satma			Pankaj Sahoo	9932928902		
-L	Amarda	Kalipada Pal		Sandhya Bhunia	9933482589	Sudhir Hansda	
Npu	Sasra	Parthasarathi Basuri	9933332369	Sudip Panda	9933303425	Sujit Kumar Rana	9002278698
alla	Saria			Nirodbaran Patra	9002521606		
Gopiballavpur-l	Gopiballavpur			Nityananda Jana	8967367658	Patit Paban Singha	9800427407
Go	Alampur			Madhusudan Giri	9933067899		
	Kendugari	Ranjit Sing	9933610904	Debesh Singha	9932772799	Bhutunath Maity	9932635473

Name		Executive Assi	stant	Secretary		Asha (any	1)
of Block	GP	Name	Phone No.	Name	Phone No.	Name	Phone No.
I	Chorchita	Swarup Giri	9732668092	Dilip Kr. Singha	8972931540	Sanchita Dey	801603743
	Nota	Dilip Das	9933610664	Vacant	Vacant	Padma Patra	9002385482
Gopiballavpur-II	Tapsia	Rajen Sing	9002703964	Uttam Das (In Ch.)	9800738983	Eva Mallick	9800608458
alla	Kuliana	Binay Rathi	9932399903	Hrishikesh Mudli (In Ch.)	9932635276	Bulurani Sahu	9007182344
bib	Beliaberah	Sailen Mahata	9933890213	Ashok Bishal	9933790474	Manjurani Dandapat	9635211709
Go	Kharbandhi	Vacant	Vacant	Ajit Kr. Das	9800461748	Pranati Maity	9609384551
	Petbindhi	Soumitra Sarkar	9732451646	Hiralal Badhuk	9635433710	Jharna Jana(Dey)	9932015939
	Dhanghori-1	Swapan De	9732617009	Ashis Kumar Santra	9547318490	Baisakhi Mahata	9732815274
	Ragra -2	Avijit Das, E.A. in charge.	9933031391	Kartik Kumar Roul	8642990256	Souravi Dutta	9093209564
	Andhari-3	Rabin Behera	9434369483	Purnendu Panigrahi	9932908957	Kalpana Manna	9679052210
_	Rohini-4	Saroj Kumar Nayek	9932073204	Nityalal Das	9933593141	Rupali Chakraborty	8670202802
Sankrail	Chhatri -5	Ranjan Kumar Ghosh	9153254589	Biswajit Ghosh	9932883753	Minati Mahata	8145318049
anl	Pathra-6	Brij Raj Jadav	9800646220	Badal Chandra Rao	9932785809	Arati Mahata	9433475836
0	Khudmarai-7	Santimoy Das	7872559288	Pradip Kumar Maity	9732742076	Kajal Puti	9775027975
	Sankrail-8	Khagendranath Mahata	9800591496	Thakurdas Dutta	7407553513	Bandana Giri	9733500706
	Kultikri-9	Pradip De	9932886984	Satyabrata Giri, In Charge	9153454206	Rina Murmu	8016164563
	Laudaha-10	Avijit Das	9933030391	Nimai Pradhan	9932952379	Manasi Dehuri	7602134608
	Patina	Asit Kuamr Ghosh	9732915023	Tapan shit	9474405341	Rina Pradhan	9647368568
	Chandabila	Maloy Mandal	9733680861	Nirmal Mahata	9733055999	Kalyani Mahata	9735640411
	Barakhankri	Haradhan Patra	9732663812	Deben Mahata	9732580564	Binapani Kuila ( Kapri)	9735336106
	Malam	Abhoy Charan Routh	9732923173	Kartik Ch.Dolai	9732827714	Sumati Ghosh	8972650161
E	Baranegui	Goutam Howladar	9735652334	Sushanta Singha	9475329689	Nilima Mahata	9735624941
Nayagram	Kharikamathani	Rajendranath Das	9475142038	Uttam Ghsoh	9932364956	Jyotshna Roy	9800956810
ауа	Nayagram	Prasun Hota	7602011700	Banabihari Manna	9732983052	Tapasi Das	7679715888
ž	Jamirapal	Asish Mukherjee	9735892011	Abani Bhusan Choudhury	9775165687	Ramani bala Hembram	9933876333
	Berajal	Bijan Murmu	9679406821	Nirmal Sing	8116938129	Durga Mani das	8348375936
	Baligeria	Suresh Ch.Patra	9734686684	Ajit Kumar Mahata	8145319146	Falguni Mahata	8768447271
	Arrah	Tapan Kuamr Ghosh	9932541117	Ashok Rana	8145310621	Kalpana Mahata	9733719124
	Chandrarekha	Anath Mahata	9733705329	Pradip Pradhan	9732563524	Pramila Bera	9775057049

Name of		Prani Bondhu	ı (any 1)	M.R. Dealer (a	iny 1)	Active Social	Norker
Block	GP	Name	Phone No.	Name	Phone No.	Name	Phone No.
	Chorchita	Bishunupada Nayek	9932606172	Ananda Ghosh	9733862675	Kabita Pramanik	8016230282
Gopiballav pur-II	Nota	Arabinda Bera	9735536870	Aswini Mahapatra	9733586269	Shyam Chara Sing	8972950107
	Tapsia	Uttam Das	9933845971	Mrinmay Mahanta	9932867662	Tinku Pal	9932879127
	Kuliana	Ashis Sekhar	9932648343	Chittaranjan Ghorai	9932676017	Debabrata Bhunia	8016302274
piba	Beliaberah	Manoranjan Ray	9933926811	Ashutosh Paira	7602506370	Prasanta Dandapat	9547833908
Go	Kharbandhi	Ashim Santra	8967547969	Kaushik Maity	9002186344	Ajay Dey	7872234298
	Petbindhi	Debabrata Pal	9933592815	Pijush Patra	9126821010	Gouranga Dandapat	9547129135
	Dhanghori-1	Saktipada Patra	9734024602	Debasis Das	9732817570	Lalit Mahata	8001421618
	Ragra -2			Salil Patra	9733755422	Gourisankar Panigrahi	9933031440
	Andhari-3	Subrata Das	9932806292	Sisir De	9933739093	Bhagbat Manna	9679052210
_	Rohini-4	Utpal Bera	9733602794	Byamkes Sahoo	9932921950	Swapan Das	8768784912
Sankrail	Chhatri -5			Amiaya Kar	8768643812	Gobinda Pattanayak	9564135016
anl	Pathra-6	Samir Mahata	7872311839	Sukumar Das	9647411060	Dhiren Mahata	9609042023
0)	Khudmarai-7	Nilkamal Mahata	9932647096	Dibendu Das	9733565743	Billeswar Mahata	8972599669
	Sankrail-8	Manoranjan Patra	9933941662	Achinta Sanki	9733903975	Bhaktipada Atta	9647021616
	Kultikri-9	Sisir Manna	9933792087	Sakti Singha	9474484709	Ranjan Palmal	9153013506
	Laudaha-10	Budhu Sing	9775021593	Amiaya Paira	9732530081	Chittaranjan Ghosh	9933325691
	Patina	Ranjit Das	9733707335	Dipankar Dutta	9932541309	Bijan Bihari Das	9002521603
	Chandabila	Prabodh Mahata	9635478693	Paritosh Mahata	9733886280	Mantu Charan Mahata	9564352220
	Barakhankri	Jagadish Mahata	8967523221	Manoranjan Patra	9734651514	Nilkanta Pani	9002436264
	Malam	Tapas Kumar Khatua	9733602678	Ashutosh Sahoo	9734476081	Bankim Bhakta	9733823466
E	Baranegui	Gamakanta Mahata	9733736673	Suresh Barik	9732814097	Sailaja Mahata	9733026910
Nayagram	Kharikamathani	nil	nil	Abharani Mahata	9932028179	Tarakanta Ghosh	8001240963
aya	Nayagram	Sujit Paira	9732534741	Nantu Adhikary	8145154748	Subhas Das	9733967735
z	Jamirapal	Aish Pariary	9732917393	Adhir Patra	9732981714	Nalini Mahata	872459923
	Berajal	Debabrata Mahata	9733288300	Indubhusan Shyamal	9933444536	Srijib Sundar Das	9932905509
	Baligeria	nil	nil	Jatin Mahata	9932825982	Raghunath Murmu	7797488123
	Arrah	Atanu Sing	9735453322	Dhirendranath Mahata	9932234826	Swadhin Mahanty	9609125122
	Chandrarekha	Budhia Mandi	9734420733	Tushar Kanti Jana	9932259310	Nanigopal Mahata	9775565357

# Gram Panchayat Level Contact Persons Kharagpur Sub-Division

Name of		Executive Assista	int	Secretary		Asha (any 1)	
Block	GP	Name	Phone No.	Name	Phone No.	Name	Phone No.
_	Arjuni	Swarup Mahapatra	9476477567	Dillip Kumar Sardar	9635123121	Preetilata Mahato	7872013021
	Hariatara	Sutanu Sarkar	9800360809	Sannyasi Charan Pal	9734500536	Soma Karan(Palmal)	8001903673
our-	Bhetia	NIL	NIL	Sk. Sattar Ali	9800338497	Banamala Sing	8016159148
agr	Kalaikunda	Ramesh Ch.Mondal	9734663707	Anil Ch. Debsharma	9002837802	Urmila Patra	9800883465
Kharagpur-l	Gopali	Amit Kole	9433519090	Dulal Ch. Mana	9733573051	Bulu Rana	9735659354
×	Khelar	Dipankar Santra	9735447637	Najmul Saha	9932213414	Jayanti Maity	9735416526
	Barkola	Somdev Chaudhury	9832719565	Alak Kr Ghorai	9474662947	Nupur Ghosh	9564189304
	Changual	Himadri Sekhar Roybanerjee	9732636311	Bidyaut Kr Bhattacharya	8116860270	Nilima Sahoo (Bera)	9775026240
	Sankoa	Manmatha Dalbera	9647375865	Bhudeb Mondal	9732953140	Bandana Ghosh	97775163606
=	Lachhmapur	Himadri Sekhar Roybanerjee	9732636311	Gangadhar Samai	7872228244	Bhubadyuti Bhunia (Majumer)	8972596101
Kharagpur-II	Chakmakrampur	Surya Kanta Kisku	9800101154	Sufal Ch. Manna	9609003846	Aloka Ghorai	9647110264
ago d	Kaliara- I	Bhaktipada Karan	9932528857	Anindita Roy	9933585859	Pushpa Hait (samanta)	9647090912
thar	Kaliara- II	Asit Kumar Paul	8348516052	Anjan Biswas	7602377906	Nilima Ghosh (Bera)	9775548148
×	Paparara - I	Haripada Mahakal	9733546330	Bishnu Pada Paramanick	9933918471	Chhanda Bera	9593059290
	Paparara - II	Binay Kr. Gantait	9635591637	Samrat Bhattacharya	9734546116	Mahuya Bera	9933362611
	Palsya	Asish Kumar Ghosh	9474886776	Sital Kumar Jana	9732595619	Barnali Rani Bera (Dutta)	8101621235
	Bhabanipur	Swapan Kr. Koyori	9007217527	Pulak Kumar Jana	9002171921	Anima Rani De	9932938712
	Bharatpur	Nakul Ch. Jana	9433278705	Dulal Ch. Pharas	9932214046	Moyna Rani Mandal	9735307782
	Satyapur	Kanchan Baran Singha	9932018120	Sanjoy Bera	9733952765	Azmira Bibi	7872010548
	Khanmohan	Khudiram Bhattacharya	9732936099	Tapan Kumar Das	9434243606	Swapan Pal Sahoo	9800115815
	Debra-I	Sudhasusekher Chandra	9474893510	Badal Ch. Das	8900264124	Lili Kar Singha	9564454800
	Debra-II	Gobinda Shit	9002648620	Vacant		Kabita Maity Bhunia	9635178635
Debra	Jalimanda	Biman Ch. Bhunia	9732812594	Saktipada Maity	222-271205	Sumitra Basu	9933526342
De	Malighati	Asoke Shaoo	9932507180	Sabuj Chakraborty	9609051232	Smritikona Sahoo Karak	97278839803
	Golgram	Bhaskar Sarker	9932151110	Bulbul Gayen	9800314392	Susama Panja	9734817010
	Shanrpur-Lowada	Nanigopal Jana	9903916370	Basudeb Poria	9932948428	Rina Rana	8145333609
	Duan-I	Kripasindhu Sen	9474182646	Vacant		Soma Das Ghosh	9647360390
	Duan-II	Prabir Kr. Maity	9475428322	Madan Mohan Jana	9733880319	Soma Das	9775262360
	Radhamohanpur-I	Bimal Ghorai	9734352475	Naba Kumar Rana	9932620658	Nilima Pal Ghorai	9734871603
	Radhamohanpur-II	Dulal Aditya	9775219081	Shib Sankar Adhikari	9735432268	Pratima Pal Saha	9002936281

Name		Prani Bondhu (a	ny 1)	M.R. Dealer	any 1)	Active Social	Worker
of Block	GP	Name	Phone No.	Name	Phone No.	Name	Phone No.
	Arjuni	Jaharlal Mahato	9932067569	Nakul Patra	9434160829	Ananda Pal	9476105817
_	Hariatara	Girish Mahato	9933099163	Arun Mahato	9932246935	Gora Chand Kisku	8116205592
our-	Bhetia	Debasish Ghorai	9733869858	Sadhan Chandra Das	9735241385	Biswanath Saren	9732095998
Kharagpur-I	Kalaikunda	Amit Kumar Maity	9932335615	Swapan Bhanja	9434988272	Mantu Dolai	9476435454
(har	Gopali	Nil	Nil	Samaresh Bhanja	9733059585	Charan Roy	9647296638
×	Khelar	Laxman Khiladi	9609465813	Surja Kanta Routh	9732677345	Susanta Debnath	9732365216
	Barkola	Tarini Ghosh	9609306673	Ram Jana	9735215951	Achinta Patra	9434610469
	Changual	Gobinda Bhunia	9434996908	Sujit Kumra Mandal	9800192490	Shaktipada Singha	9775588404
	Sankoa	Amarnath Mahapatra	9733492437	Krishna Pada Kar	9732597543	Jayanta Bera	9732874017
_	Lachhmapur	Aloke Singha	9732688315	Ashoke Kr Dey	9933366376	Krishnapada Dolai	9126010078
ur-l	Chakmakrampur	Jugal krishna Khan	9732595498	Sk. Alphauddin	7407521859	Dinesh Ch. Kar	8001026288
agp	Kaliara- I	Aswani Dey	9932754032	Ranjit Kr Dey	9732586476	Asit Patra	9679294877
Kharagpur-II	Kaliara- II	Pulakesh Samanta	9932881263	Biren Shee	9647209705	Sagar Bera	9547892846
×	Paparara - I	Sudhansu Sekhar Pradhan	9932955062	Subrata Kr Mahapatra	9732864851	Sanjib Maity	9800260589
	Paparara - II	Narayan Dey	9933428396	Ranjoy Kr Dey	9732754123	Md. Salim Ali Mallick	9933325875
	Palsya	Ashoke Bhunia	9732696640	Lakshmikanta Dutta	9733056644	Tushar Kanti Roy	9606123328
	Bhabanipur	Tapan Samanta	9733647819	Dipak Das	9732797919		
	Bharatpur	Sanatan Saren	9932783816	Mantaj Ali	9732791371		
	Satyapur	Bimal Bera	9933510683	Fazlu & Yasin Alam	9564713862		
	Khanmohan	Amar Mandal	9474621408	Goutam Mishra	9434988082		
	Debra-I	Pradip Mukharjee	9932697081	Madhu Bhunia	9732595566		
	Debra-II	Biswanath Jana	9932866120	M. Chakraborty	9547871296		
Debra	Jalimanda	Narayan Sasmal	9932804827	Amal Jana	9735299725		
Del	Malighati	Tarun Samanta	9732641676	Madhusudan Maity	9735047409		
	Golgram	Gajen Sinha	9933426652	Shyampada Dutta	9933864761		
	Shanrpur-Lowada	Goutam Santra	9434624604	Nakul Barik	9932796991		
	Duan-I	Asit Munain	9732709538	Jagat Chakraborty	9933464082		
	Duan-II	Goutam Maity	9932753894	Dipak Khara	9732636674		
	Radhamohanpur-I	Pratap Dinda	9932658103	Amalendu Ghorai	9464395538		
	Radhamohanpur-II	Krishana Gopal Das	9732635862	Asis Das	9474303715		

Name of		Executive Assista	ant	Secretary		Asha (any 1)	
Block	GP	Name	Phone No.	Name	Phone No.	Name	Phone No.
	Debhog	Mousumi Mondal	9775611591	Ajit Kr. Kar	9434411774	Kabita Maity	9749133235
	Nowgan	Candi Charan Dey	9433437496	Mrityunjoy Sinha	9734845039	Ruma Nayek(Jana)	9733680680
	Danrra	Sankar Das hazari Barman	9933884739	Ranjit Sing	9153547225	Barnali Paria	Not available
	Dasagram	Anupam See	9932468948	Gurupada Manna	9732643563	Sindhu Kar	Not available
	Sartta	Tapas Bhunia	9434988989	Gopal Ch.Mandal	9007456428	Anjali Ghanti (Khatua)	9933310762
Sabong	Chaulkuri	-	-	Kalipada Maikap	9733603463	Shrabani Mahapatra (Nayak)	8389086538
Sab	Narayanbarh	Ranjit Barman	9732809761	Susanta Jasu	9874815956	Namita Parai	9593463290
0,	Sabang	Dulal Kisku	9933479447	Prasanta Raul	8609879168	Bandana Sahoo (Pradhan)	Not available
	Balpai	Pradip Das	9733663854	Shibaram Bera	9434896508	Kalyani Das	8016556125
	Bhemua	Subhra Prakas Maity	9735342503	Kishor Chakraborty	9434342413	Tapasi Gantait (manna)	Not available
	Mohar	Prasanta Mondal	8001321293	Santosh Kr. Ghorai	9609415411	-	-
	Bural	Debasis Pramanik	8145595126	Pinaki Ranjan Mishra	9733711169	Archana Bag	Not available
	Bishnupur	-	-	Jagannath Dhara	9635541131	Kajal Barman	9732560592
	Kusumda	Santosh Kumar Das	9735362542	Ardhendu Sekhar Dutta	9933588715	Ava Rani Maity (Pal)	Not available
	Jamna	Somraj Maity	9782709940	Salai Saren	9609479148	Chandana Chakraborty (Mishra)	Not available
	Dhaneswarpur	Anup Kumar Maity	9641547634	Bikash Dhara	9804991129	Kabita Pal	Not available
<u>a</u>	Karkai	Narayan Ch. Shit	9564384500	Ardhendu Bera	9475329336	Aparna Das (Adhikary)	Not available
Pingla	Maligram	Swapan Kumar Das	9800503214	Prasanta Dutta Chowdhuri	9732855662	Barnali Bera (samanta)	Not available
4	Khirai	Sudipta Dolai	9932206886	Pintu Sarkar	9749844023	Dola Rana	Not available
	Gobardhanpur	Abhijit Kumar Manna	9734693296	Rabindranath Das	8972993127	Krishna Jana (Mandal)	Not available
	Pindrui	Sudhin Kumar Jana	9932184009	Ananta Kumar Khatua	9732974502	Sulata Maji (Mahapatra)	Not available
	Jalchak-I	Ardhendu Sekhar Mishra	9434931929	Sumana Ghorai (Ghanta)	9735688242	Jharna Kar (Pramanik)	Not available
	Jalchak-II	Somraj Maity	9782709940	Uttam Kumar Karan	9434305126	Kabita Rani Mandal (Bera)	Not available

Name		Prani Bondhu	u (any 1)	M.R. Dealer	any 1)	Active Social	Norker
of Block	GP	Name	Phone No.	Name	Phone No.	Name	Phone No.
	Debhog	Biswajit Ghorai	9733233546	Makhan Sahoo	9733830497	Not available	Not available
	Nowgan	Madan Mana	4974405814	Madan Mohan Manna	9733514091	Not available	Not available
	Danrra	Dulal Dinda	9609336462	Amal Bera	9733979999	Joydeb Pradhan	Not available
	Dasagram	Sumanta Adak	9735716327	Saktipada Pramanik	9474972326	Not available	Not available
	Sartta	Uttam Nayak	9800282522	Radhanath Hazra	9002648500	Not available	Not available
ള	Chaulkuri	Sankar Manna	9733603362	Gadadhar Paul	9434943224	Not available	Not available
Sabong	Narayanbarh	Sisir Bera	9732934899	Sukumar Raul	8536898493	Madan Mohan Manna	9474712685
Sa	Sabang	Tapan Adhikari	9474617199	Ajit Masanta	9434999531	Not available	Not available
	Balpai	Tapas Pakhira	9775596433	Uttam Das	9733711244	Ashoke Panja	9735689941
	Bhemua	Sudhangsu Das	9732595867	Manas Maity	9733691482	Not available	Not available
	Mohar	Ganesh Ojha	9733737108	Sakshigopal Bera	9733758883	Not available	Not available
	Bural	Arun Adak	9732549265	Tarapada Ghorai	9733758882	Bijoy Krishna Bera	9734627855
	Bishnupur	Dilip Maji	9133844937	Samir Kr. Maity	9733952169	Not available	Not available
	Kusumda	Ashoke Har	9732531940	Badal Ch. Khanra	8900646198	Jhuma Pramanik	9679386926
	Jamna	Prasanta Pakhira	9933609389	Ashoke Kumar Ghosh	9732935317	Suparna Dey	9564446612
	Dhaneswarpur	Badal Pramanik	9474182640	Manowari Bibi	9749273146	Somen Maity	9733982211
	Karkai	Dilip Samanta	9474454806	Ajit Kumar Das	9732710277	Sk. Abu Taher Ali	9681355610
Pingla	Maligram	Sambhu Adhikary	9434624809	Binapani Pandit	7872021243	Subrata Kar	9474621964
Pin	Khirai	Madan Bera	9933790623	Md. Aslam	8509584881	Kuntal Singha	9609093624
	Gobardhanpur	Nakul Ch. Bhowmik	9434611106	Madhab Ch. Pal	9732903466	Narayan Seni	8972134424
	Pindrui	Dipak Manna	9732731793	Asim Kumar Samanta	9609234330	Swapan Pramanik	Not available
	Jalchak-I	Bishnu Mandal	9732754692	Subrata Pachhari	9733736931	Debabrata Patra	9735440904
	Jalchak-II	Subhranshu Bera	9732620710	Bablu Kumar Manna	9564713914	Akshoy Das Adhikary	9732546953

Name of		Executive Assi	stant	Secreta	iry	Asha (any 1	L)
Block	GP	Name	Phone No.	Name	Phone No.	Name	Phone No.
	Makrampur	Bilikish Sahara	9933531805	Lakshikanta Sardar	9476430260		
	Gramraj	Himanshu Dey	9732573939	Maka Mahata	7797136955		
	Narma	Samir Bera	9732625353	Harendranath Bhunia	9732572486		
	Kunarpur	Haripada Dutta	9732648721	Sudhanshu Sahoo	9635363986		
	Pakurseni	Annanta Sing	7872457416	Pintu Bera	9732948879		
	Narayangarh	Sujit Mahata	9476332151	Dulal Bera	9434987321	Munni Sahu	9002525839
Ę	Kashipur	Soma Chaki Biswas	9735307516	Apurna Chandra Nayak	9732549563	Saraswati Maity	8972649605
egu	Belda-I	Manoj Dash	9932873544	Amal Sikdar	9832335262		
Narayangarh	Belda-II			Sankar Bose	9434507762		
	Ranisarai	Annanta Basu	9735662652				
	Mannya	Chandan Dolai	7797136959	Bidyut Bikash Nandi	9735693644	Prativa Maity	9933421495
	Tutranga			Fuleswar Manna	9733970777	Sibani Maity	9609352059
	Bakhrabad	Debashis Tripathi	9475116287	Prithiwish Kumar Bera	9647474479	Bhaswati Dey	9734654867
	Khurshi	Jimut Kanti Roy	9932659321	Hemanta Bera	9733059732	Chinmaoyee Bhattacharya	9733037927
	Kushbasan	Dhirendranath Jana	8967535958			Alpana Jana	9800419717
	Hemchandra	Avijit Karak	9002757214	Goutam Kumar Bag	7872796167	Ruma Das (Jana)	9679384604
	Ghritagram	Uttam Das	9734024639	Ashim Roy	9732654249	Hiramoni Mandi	9733627272
	Khajra	Nirmal Giri	9735716139	Chintamoni Mahapatra	9735716139	Mousumi Chakraborty	9733546482
	Santrapur	Vacant	Not Available	Swapan Bhakta	9933968012	Kanchan Singh	Not Available
∑.	Kusumpur	Asit Baran Ghorai	9733974477	Swaraj Ranjan Maity	9932101566	Moriong Murmu	Not Available
Keshiary	Baghasty	Dipankar Kisku	9800735766	Nikhil Ghosh	03229-241007	Jhuma Ghosh	8001338998
Ke	Nachipur	Amit Jana	9609084025	Prasanta Kr. Das	7872756133	Dipu Ghosh	8972175505
	Keshiary	Manjushree Mukherjee	9474816796	Sanatan Mondal	9564343599	Mousumi Gayen	Not Available
	Lalua	Sumit Das Mahapatra	9800222415	Pradip Routh	9434993007	Alpana Singha	8016811823
	Ganaswar	Jyotish Ch. Bhunia	9733760412	Badal Kr. Patra	9732721385	Arati Mandi	8972169013

Name		Prani Bondh	u (any 1)	M.R. Dealer (a	ny 1)	Active Social	Worker
of Block	GP	Name	Phone No.	Name	Phone No.	Name	Phone No.
	Makrampur			Nataraj Mishra	8900639948		
	Gramraj			Nailini Ranjan Chakraborty	9775787008		
	Narma			Tapan Kumar Mondal	9732459213		
	Kunarpur			Himanshu Singha	9775677148		
	Pakurseni			Jayanta Khatua	9733639405		
	Narayangarh			Dulal Chandra Das	9733755099		
Ę	Kashipur			Banshidhar Chandra	8348833141		
Narayangarh	Belda-I			Kishore Satpati	9732673018		
ауа	Belda-II			Rabi Ranjan Routh	9733541062		
Nar	Ranisarai			Ajit Kumar Chanda	9732610902		
	Mannya			Sarathi Das Adhikary	9732915361		
	Tutranga			Debashis Jana	8016932838		
	Bakhrabad			Chandra Sekhar Poddar	9851947490		
	Khurshi			Satadal Maity	9800365102		
	Kushbasan			Badal Kumar Shit			
	Hemchandra			Bhaskar Das	9733738382		
	Ghritagram	Not Available	Not Available	Goutam Santra	9932588857	Not Available	Not Available
	Khajra	Chandan Maity	9732406808	Paban Nayek	9609491480	Not Available	Not Available
	Santrapur	Sujit Jana	9932617234	Chayan Bayen	Not Available	Not Available	Not Available
Σ	Kusumpur	Ashoke Maity	Not Available	Nirmal Maity	Not Available	Not Available	Not Available
Keshiary	Baghasty	Sambhu Jana	9153393187	Subhendu Ghosh	9800776151	Surama Chakraborty	8348474541
Ke	Nachipur	Banamali Das	9734844934	Srimanta Karak	9638695152	Mrityunjoy Santra	9732533531
	Keshiary	Nalini Duary	Not Available	Radharani Hati	Not Available	Not Available	Not Available
	Lalua	Durgapada Maity	9733602388	Khagendra Nath Ghosh	9732736706	Shibaram Chakraborty	9732657360
	Ganaswar	Gourisankar Giri	9800504840	Ashok Raj	9732864401	Not Available	Not Available

Name		Executive Assis	tant	Secretary	1	Asha (any	1)
of Block	GP	Name	Phone No.	Name	Phone No.	Name	Phone No.
	Alikosha	Ambarish Das	9932753822	Subrata Bhoumik	8145270915	Anjali Giri (Manna)	7872209897
	Tararui	Sujit Saha	9735644034	Amalendu Jana	9933924439	Sila Dey(Paria)	9564565129
	Manoharpur	Karun Kr. Chakraborty	9932938340	Durga Sankar Mudli Roy	9932938426	Kakoli Maity(Raj)	9933525609
-u	Salikotha	Brisnupada Pramanik	9735379218	Tapan Das	9735307399	Arundhati Patra	9800645831
Dantan-I	Angua	Sankar Acharya	9775014119	Susanta Mandi	9732463778	Rina Hati(Patra)	8001282320
Da	Chakismilepur	Rajgopal Mahapatra	9635450523	Nabakumar Kar	9734818087	Mina Rani Jana(Mukhi)	9800443854
	Anikola	Rajgopal Mahapatra	9635450523	Puspendu Raj	9733866531	Rita Ghosh	9733897607
	Dantan-I	Purna Ch. Mandal	9475258093	Pradip Jana	9800233678	Jaba Rani Patra	8016792725
	Dantan-II	Debasis Panda	9002036781	Surja Barman	9735245391	Sudhyasasi Pairya	7872159743
	Talda	Subhrangshu Sekhar Das	9635426264	Sudhangshu Sekhar Shit	9734509758	Trisna Jana	9153270654
	Jenkapur	Nikunja Patra	9679152774	Manoranjan Das	9547242811	Kalabati Sen	7602794308
ll-n	Turka	Dipankar Dhawa	9434944517	Swapan Pramanik	9593453185	Nilima Manna	8967158904
Dantan-ll	Sabra	Sankar Saren	9932938412	Mrinal Kanti Dey	9932106205	Chaitali Giri	9932105308
Dar	Sauri-Kotbar	Matilal Shyamal	9933690134	Adhir Ch. Dey	9564609719	Rina Dey	9800557960
	Porolda	Anindya Ghosh	9635848393	Dilip Biswas	9732849268	Madhumita Patra	8001218059
	Haripur	Jogendra Nath Mahal	9800328379	Ajoy Majhi	9932233384	Ava Jana	8116316131
L	Saulia	Amulya Patra	9732622724	Sudip Roy	9733650445	Rina Das	9002112173
Ind	Siyalsai	Sushimmukul Jana	9732579885	Barun Giri	7797448161	Benu Bina Das	9932209536
han	Mohanpur	Tapas Kr. Maity	9800360969	Samarjit Bhunia	9735309390	Chameli Mishra	8768424055
Mohanpur	Nilda	Sujendu Bikash Manna	9732755749	Kshitish Khatua	9732961924	Juthika Patra	9475116111
<u> </u>	Tarua	Mani Sankar Jana	9733761180	Not available	Not available	Puspalata Jana	9002325728

Name		Prani Bondhu	(any 1)	M.R. Dealer (a	ny 1)	Active Social	Worker
of Block	GP	Name	Phone No.	Name	Phone No.	Name	Phone No.
	Alikosha	Nirmal Chanda	9474328285	Arup Karan	973352193	Manabendra Jana	9609008389
	Tararui	Subal Chandra Das	9933195571	Trpti Rani Pariari	9732578780	Fuleswar Manna	9733970777
	Manoharpur	Satya Ranjan Maity	9932938159	Chitta Ranjan Karan	9002299070		
Ļ	Salikotha	Pulak Pal	9733884430	Sahadev Das	9733059328	Alok Samanta	8101989672
Dantan-I	Angua	Gopal Pradhan	9732418350	Dilip Sasmal	9434610355	Suvash Das	9732864884
Da	Chakismilepur	Tribhuban Sahu	9732619158	Arun Tripathy	9735336211	Sitangshu Khatua	9800080812
	Anikola	Binod Bihari De	9734342778	Pravangshu Jana	9434804127	Naba kumar Murmu	9679293667
	Dantan-I	Chitya Ranjan Bhunia	9732753702	Ajit Ghosh	9474620996		
	Dantan-II	Khagu Khandra	9679472884	Asit Baran Giri	9609250280	Paban Kr. Das	03229-253018
	Talda	Asis Jana	9933954332	Parimal Dutta	9735436688	Khokan Dey	9933554917
	Jenkapur	Nabarun Payra	9933497248	Swapan Jana	9732799604	Chandra Kanta Bera	9002596547
= -	Turka	Parameshwar Jana	9775204312	Bimal Manna	9735532163	Mumtaj Mahammad	9733955348
Dantan-II	Sabra	Haripada Jana	9932050965	BikashBarman	9474507289	Ramesh Pandit	9800419699
Dai	Sauri-Kotbar	Chandan Pati	9932850086	Pranatosh Chakraborty	9732545851	Sisir Pradhan	9735662016
	Porolda	Nikunja Majhi	9733843850	Nandadulal Pradhan	9933421477	Bimal Kr.Khatua	9609489849
	Haripur	Shyam Bera	9679876899	Pijus Kanti Maity	8670224028	Mrinal Das	9733644602
<u>ر</u>	Saulia	Basudeb Pal	9635691366	Hemanta Dey	9547317776	Sanjoy Maity	9647479522
Ind	Siyalsai	Manindra Rath	9734308751	Nonigopal Rath	9732648260	Sanatan Jana	9932292067
Jan	Mohanpur	Saktipada Mangal	9732696348	Gobinda Nanda	9932682877	Adhir Sasmal	9748555525
Mohanpur	Nilda	Tapan Giri	9932561443	Basudeb Acharya	9932451656	Ratan Sur	9830752062
	Tarua	Gayaram Sen	9733588799	Purnendu Senapati	9732985956	Dipak Jana	9733522366

## Gram Panchayat Level Contact Persons Medinipur Sadar Sub-Division

Name of	GP	Executive As	ssistant	Secret	ary	Asha (any 1	)
Block		Name	Phone No.	Name	Phone No.	Name	Phone No.
	Dherua	Uday Sankar Rana	9932571979	Nirmal Mahata	9474453389	Ganga Sinha	
	Chandra	Ranjan Chakraborty	9002524894	Malay Bisui	9733581202	Manju Mahato	
dar	Monidaha	Shyamal Chakraborty	9732733153	Sattar Mohammad	8972770416	Chandana Majhi	
Sada	Kankabati	Avijit Chakraborty	9933115177	Ruma Pati	9434377481	Mukti Bhattacharjee	
ipur	Siromoni	Sital Prasad Bid	9732981939	Sudip Barua	9474624085	Sephali Pandit	
Medinipur Sadar	Panchkuri-I	Ajit Kumar Bej	9733566023	Arup Mondal		Jahanara Bibi	9735239948
2	Panchkuri-II	Sk. Anisuddin	9932660806	Kanai Roy	9434958226	Raosanara Bibi	
	Banpura	Sandip Sinha	9800425464	Kashinath Pratihar	9800212321	Namita Maity	
	Pathra	Tarun Kumar Ghosh	9800682432	Asit Kr. Sengupta	9434385537	Champa Hansda	
	Katrauttarbill	Goutam Saha	9733492326	Ananta Digar	7797154970	Nazimunnassa Khan	9564988998
	Sndhipur	Mehaboob Rahaman	9733794143	Sanatan Guin	9732857349	Snigdha Rani Mandal	9734576845
	Baramura	GobindaManik Duley	8001007009			Sukla Ghosh	9647382879
	Shyamnagar	Nimai Midya	9735652155			Smritilekha Chakraborty	9800083609
	Dhadika	Bidhan Ch. Murmu	9933854259	Anupam Chatterjee	9775168407	Alpan Mandal	8926577715
Garhbeta-I	Agra	Sankari Mohan Neogi	9800337088	Lakshikanta Ghosh	9647291621	Indira Jan (maity)	8972956064
ìarhb	Benachapra	Bibekananda Dey	9434507823	Abdul Hayat	9733253478		
0	Amkopa	Bibekananda Dey	9434507823			Mousmi Bhattacharya	9732911112
	Amlagora	Nitya Ranjan Kar	9733991749			Susmita Nag	9641312683
	Garanga	GobindaManik Duley	8001007009			Mita Majhi (Manik)	9800197530
	Garhbeta	Krishna Sadhan Pan	9474184982			Putul Sen (Hazra)	9933728448
	Kharkushma	Shyamsundar Khanra	9679814937			Krishna Rani Adhya (Dan)	7501631975

Name of		Prani Bondhu	(any 1)	M.R. Dealer (a	iny 1)	Active Socia	Worker
Block	GP	Name	Phone No.	Name	Phone No.	Name	Phone No.
	Dherua	Asit Chandra Mahato	9932549756	Sanjib Sahu	9434936334		
	Chandra	Sunil Mahato	8900156654	Atindra Dey	9932226948		
	Monidaha	Asim Pramanik	9933953726	Balaram Jana	9474446738		
Medinipur Sadar	Kankabati	Swarup Ghosh	9609345729	Anil Pati	9531506473		
ipur	Siromoni	Robin Ghosh	9735442675	Manju Dey	8293619373		
ledin	Panchkuri-I	Sk Abdul Dian	9733837242	Haripada Ghosh	9434145848		
2	Panchkuri-II	Mintu Ali Jamadar	9932883976	Patit Mallick	9932537698		
	Banpura	Sanatan Pal	9434162426	Md. Illius	7797031798		
	Pathra	Samir Karan	9733546347	Dhiren Mondal	9732663770		
	Katrauttarbill	Arun Pal	9434622177				
	Sndhipur	Gunadhar Nag	9474408419	Amit Neogi	9732733062		
	Baramura	Sahadeb Patra	9732827261	Sourendra Chakraborty	9932167240		
	Shyamnagar	Injil Shekh	9733890040	Binod Chakraborty	9547239180		
_	Dhadika	Pradyut Pal	9932691009	Alok Dey	9800473128		
Garhbeta-I	Agra	Chandidas Roy	9734862332	Sk. Alam Ali	8768596893		
barht	Benachapra	Dakshinaranjan Adhikari	9732649641	Dilip Roy	9609119047		
0	Amkopa	Krishna Prasad Maity	9732578291	Joydeb Manna	9474889410		
	Amlagora	Madhusudan Roy	9932691922	Jagmohan Singh	9378119628		
	Garanga	Barun Sardar	8348933972	Sunil Ghosh	9932691689		
	Garhbeta	Arun Giri	9732668937	Gopal Bhattacharya	9434626652		
	Kharkushma	Tapas Jana	9732780616	Khairul Haque Mandal	9732601624		

Name of	67	Executive As	sistant	Secreta	ry	Asha (any 2	L)
Block	GP	Name	Phone No.	Name	Phone No.	Name	Phone No.
	Goaltore	Arati Chakraborty	9732503402	Palash Dan	9434525323	Tapati Saha	3227288386
Garhbeta-II	Pingboni	Bijoy Gopal Mahata	9735281082	Saktipada Pradhan	8348735421	Nilima Kar (Mallick)	9733756094
	Jirapara	Panchanan Maity	9733735319	Ramprasad Mahata	9932905220	Chinmoy Soren(Hembram)	7797437794
	Patharpara	Ajit Kumar Mandal	9733817657	Sk Ainuddin	9732647887	Sulekha Das	9547307129
eta-	Gohaldanga	Milan Pal	9732357525	Dipen Achary	9735300349	Jostna Mandi( Soren)	9647291814
arhb	Makli	Biswarup Chowdhury	9922088642	Nemai Satpati	9932959736	Kabita Dey (Kundu)	9932379664
G	Amlasuli	Sudarshan Ghosh	9734529289	Bappaditya Dhali	9734593687	Sarswati Patra	9735733241
	Sarboth	Sankarshan Ghosh	9933054425	Pradip Adhikari	9002703547	Bharati Mandi (Hansda)	8967087511
	Piasala	Ramtanu Bhattacharya	9932919561	Tapas Ghatak	9733565895	Sikha Das (Mandal)	9433340089
	Jogardanga	Nityananda Kundu	9732665332	Jakir Hossen	8145004164	Bandana Laha (Dutta)	9609418196
	Raskundu	Bhabesh Ch. Adhikari	9126241358	Pulak Kr. Kapri	9732221469	Ruma Adhikari	9732675798
	Karsa	Sandip Batabyal	9733566897	Bhima Hemram	9733494779	Rita Pal	7602227533
=	Amsole	Sandip Batabyal (Addl. Charge)	9733566897	Amalendu Rudra	9933310302	Manasi Das	9933570734
Garhbeta-III	Uriasai	Md. Nazir Hossain	9434146832	Avijit Ghosh	9732727549	Subhra Pal	7872831519
	Satbankura	Rabin Das	9002830931	Sukanta Samanta	9735241385	Krishna Chakraborty	9547903314
U	Sankarkata	Rabiprasad Samanta	03227-282250	Madhusudan Mahata	9635134266	Alpana Kundu	9733817580
	Nayabasat	Jitendranath Hatui	9434724132	Dulal Ch. Patra	9564422703	Iturani Hati	9733539594
	Nalbona	Tarun Kr. Ghosh	9933497551	Amrit Mondal	9434724154	Debashree Barik	8392050219
	Debagram	Thushar Kanti Das	9564272223	Nityananda Maity	8348828980	Bijali Majhi	8016191054
	Bishnupur	Sudip Pan	9932487599	Dulal Ch. Dey	8145109611	Krishna Ghosh Neogi	
	Salboni	Mahua Dandapath	7501378390	Azad Ali Khan	8145506547	Sikha Chakraborty	9609050432
	Gankibundh	Sujata Biswas	9732841341	Sk. Gulam Farique	9733566289	Chandralekha Bera	8145109582
Salboni	Lalgeria	SK. Nazrul Islam	9933953566			Jamuna Mahata	9800938765
Sal	Bhimpur	Satinath Roy	9477552310	Dipak Kumar Dey	9609146977	Saraswati Mahato	
	Satpati	Susanta Mitra	9933558178	Ratan Ch. Chowdhury	9434958735	Lakshmipriya Mahata	9635926271
	Garmal	Mousumi Nayak	8001325361	Subrata Doloi	7872010306	Pranati Mahato	9002768266
	Kashijora	Sushil Mandal	9593031859	Dhiren Mandi	9933604873	Laxmi Das	9732472745
	Karnagarh	Soumendranath Kisku	8900642287	Niranjan Dogra	9647454542	Najima Nahar Begam	

Name of		Prani Bondhu	(any 1)	M.R. Dealer (an	y 1)	Active Social Wo	rker
Block	GP	Name	Phone No.	Name	Phone No.	Name	Phone No.
	Goaltore	Dipankar Mudi	9679383734	Patit Paban Kundu	9732724568		
	Pingboni			Subhas Mandal	9732968574		
	Jirapara	Tapas Pal	9733921733	Srimati Bela Pan	9732659185		
=	Patharpara			Bijoy Kumar Dutta	8972187238		
eta-	Gohaldanga	Ujjal Mandal	7407142150	Laxmi Modak	9733574922	Kanchan Mandi	9732511431
Garhbeta-ll	Makli	Gopinath Hansda	9609638186	Sankar Singhamahapatra	9733733262		
Ga	Amlasuli	Dhananjoy Mandal	9732657183	Molay Singhamahapatra	7872761426		
	Sarboth	Satyabhusan Lohar	9732857131	Uttam Kumar Nandi	9732729726		
	Piasala	Bindo Bihari Murmu	8670822009	Ram Satya Patra	9932027064		
	Jogardanga	Shubhendu Mandal	9002646926	Rajkumar Ganguli	9732856065		
	Raskundu	Tarun Ghosh	9732636204	Smt. Kumkum Chakraborty	9735492482	Badal Pramanik	9735303199
	Karsa	Bikash Ghosh	9732724606	Haquesen Mondal	9732779876	Mohabbat Hossen	9932028870
Ξ	Amsole	Ajit Pal	9732526289	Asim Kumar karak	9126245100	Smt. Panmoni Tudu	9735562862
Garhbeta-III	Uriasai	Sannyasi Maity	9734686037	Kali pada Pan	9932780639	Jugal Mondal	9932666279
arhb	Satbankura	Ashis Samanta	9474145075	Gopal Chowdhury	9932741560	Liakat Khan	9732303587
Ğ	Sankarkata	Swarup Midya	9800283541	Asish Kumar Singha	9434654017	Chayan Biswas	9434313712
	Nayabasat	Anup Khanra	9732569998	Smt. Chandana Paul	9932941829	Ashok Kumar Ghoshal	9735492197
	Nalbona	Anil Bera	9735564164	Samir Kumar Dutta	9434321604	Smt. Saraswati Chakraborty	9732875177
	Debagram	Prasanta Ghosh	9732519362	Gour Chandra Garai	8972760565		
	Bishnupur	Parimal Bishai	9002233663	Sandip Koley	9732566694		
	Salboni	Subhas Ch. Bhunia	9474454799	Anup Ghosh	9434218127		
	Gankibundh	Bijaya Chakraborty	9732596156	Parimal Khantua	9153757869		
oni	Lalgeria	Buddhadeb mahata	9732984802	Debendra Nath Mahata	9732953215		
Salboni	Bhimpur	Raghu Nandan Bhunia	9732632009	Tushar kanti Sarkar	9434989398		
	Satpati	Manik Mahata	9474304535	Ashok Kumar Ghosh	9474448292		
	Garmal	Dipak Mahata	9933351309	Sanat Saha	9932658367		
	Kashijora	Biswanath Mahata	9474448292	Saktipada Hazra	9434991743		
	Karnagarh	Radheshyam Roy	9732562324	Nilkhanta Chakraborty	9733492511		

Name of	CD	Executive Assist	tant	Secretar	ту –	Asha (	any 1)
Block	GP	Name	Phone No.	Name	Phone No.	Name	Phone No.
	Jorakeudi Solidiha	Kaml Kanta Karfa	9734646077	Netai Mahata	9679750684		
	Sirsa	Ardhendu Sekhar Adhikary	8967237658	Saizad Ali Khan	9800384116		
	Amanpur	Sankar Ch. Shit		Aloke Kr. Chakraborty	8967125150		
	Golar	Satya Kinkar Ghosh	9002154170	Sukdeb Mandal	9153433459		
	Mugbasan	Pankaj Kr. Bera	9733934260	Dilip Kr. Sena	9932503100		
	Jagannathpur	Sushil Kr. Mahata	9733930676	Pratap Kr. Singha	9564792996		
	Teghori	Ajit Kr. Khamarai	9800642065	Laxmikanta Pakhira	9002421072		
Keshpur	Amrakuchi	Dijapada Dogra	9564090702	Swapan Nandi	9434958225		
Kesh	Anandapur	Nimai Ch. Patra	9932928933	Apurba Khatua			
	Keshpur	Somenath Sinha	9933975619	Purnendu Chakraborty	9732799736		
	Kalagram	Bimal Bhunia	9874083356	Sandip Chakraborty	9232559300		
	Sarisakhola	Ananta Kumar Dey	9932574258	Sukumar Ghosh	9564759318		
	Dhalhara	Vacant		Vacant			
	Jhentla	Nepal Ch Dolai	8900013176	Shyamal Paul	9434391199		
	Enayetpur	Tushar Kanti Choudhury	9749221542	Sk Pear Ali	9775190153		

Name of		Prani Bondhu	(any 1)	M.R. Dealer (any	1)	Active Social Wo	rker
Block	GP	Name	Phone No.	Name	Phone No.	Name	Phone No.
	Jorakeudi Solidiha	Uttam Samanta	9800507950	Madan Mallik	9933143440		
	Sirsa	Cintaharan Kolya	9735580493	Yogendranath Mandal, Banbihari Dey	9733566374		
	Amanpur	Ratan ch. Kolya	9933736538	Naba Hr Bera, Himangsu Sekhar Chowdhury	7602382317		
	Golar	Mahibulla Mallik	9932106253	Sekhar Ch Palai	9933652832	Arun Senapati Sukumar Mandal	9733794117 9732779702
	Mugbasan	Mir Lutfar Rahaman	9732500197	Sk Sattar Ali	9800336544	Marup Chowdhury	9734347612
	Jagannathpur	Shyamal Ghosh	9434991064	Niranjan Mallik	9800739159	Sk Sakir Ali Shyamal Dolai	9733615392 9002523098
	Teghori	Swapan Metya	9002273926	Swapan Chanak	9002523509	Taraknath Mandal Dilip Dolai	9932955495 9734567285
Keshpur	Amrakuchi	Sunil Handal	9434691378	Sk Israil, Mir Afjal Ali	9734355468	Sk. Khel Mahammad GP-8 Ramsundar Roy GP-8	9733537421 9635480607
Kesh	Anandapur	Badal Poria	9733565237	Sankar Ch Dandapat Baijan Nandi, Purnendu Das	9002523113	Tapan Khan Shyamal Mana	9733935784 9434367257
	Keshpur	Pradip Mondal	9733761353	Tuhin Dandapat	9474757136	Achinta Kr. Ghosh Subhas Mandal	9733522954 9800774401
	Kalagram	Ranjit Dolui	7602080970	Golam Mahammad Mallik Sk. Jan Mahammad	9735206612	Laxman Ch. Maity	9933452672
	Sarisakhola	Mrinal Mondal	8670309299	Kamal Ch. Jana	9775686845	Bijoy Kumar Dhal Niranjan Ghosh	9733954292 9233226292
	Dhalhara	Satyagopal Patra	9733849456	Sushil Ghorai, Alamgir Khan	9735339714		
	Jhentla			Mohan Patra	8145108821	Sudip Chakraborty Sibaprasad Sen	9734380647 9733663809
	Enayetpur			Lakshmikanta Dhal	9932666759	Mahadeb Kar Sk Majaffar Ali	9733737088 9732677214

### Annexure-V

GL		Jose Flood / Cyclone Shelter un		-	
Sl. No.	Name of Block	Land schedule	Latitude & Longitude	Year of commencement	Year of completion
1.		<ul><li>J.L. No. 64</li><li>Mouza- Nepura, Plot No. 12</li></ul>	22 ⁰ 9ø48.3ö (N) 87 ⁰ 5ø20.58ö (E)	2013-14	2014-15
2.	Sankrail	<ul> <li>J.L. No. 74</li> <li>Mouza- Dakshindari, Plot No. 384</li> </ul>	22 ⁰ 10ø5.82ö (N) 87 ⁰ 3ø43.2ö (E)	2013-14	2014-15
3.		<ul> <li>Mouza-Rohini</li> <li>JL No.252, Plot No.328 &amp; 329</li> </ul>	22 ⁰ 09ø46.7ö (N) 87 ⁰ 05ø12.8ö (E)	2014-15	On going
4.		<ul><li>J.L. No. 190</li><li>Mouza- Muransole, Plot No.74&amp;</li></ul>	22 ⁰ 38ø07.67ö (N) 86 ⁰ 45ø37.83ö (E)	2013-14	2014-15
5.	Binpur-II	108 • Mouza-Harda • JL No.448, Plot No.467	22 ⁰ 36ø36.98ö (N) 86 ⁰ 56ø27.50ö (E)	2014-15	On going
6.		<ul> <li>J.L. No. 594</li> <li>Mouza- Chitalboni, Plot No. 246</li> </ul>	22 ⁰ 20ø74.90ö (N) 87 ⁰ 10ø63.80ö (E)	2013-14	2014-15
7.	Jhargram	<ul><li>Mouza-Krishnanagar</li><li>J.L. No. 404, LR Plot No. 34</li></ul>	22 ⁰ 26ø55.71ö (N) 87 ⁰ 00ø08.92ö (E)	2014-15	On going
8.		<ul><li>J.L. No. 36</li><li>Mouza- Janaghati, Plot No. 699</li></ul>	22 ⁰ 12ø31.9ö (N) 86 ⁰ 48ø21.5ö (E)	2013-14	2014-15
9. 10.	Gopiballavpur-I	Mouza-Sasra     JL No.52, Plot No.1369	22 ⁰ 11ø15.4ö (N) 86 ⁰ 47ø54.6ö (E) 22 ⁰ 12ø31.8ö (N)	2014-15	On going
10.		<ul> <li>Mouza-Gopiballavpur</li> <li>JL No.208, Plot No.1044</li> <li>Mouza- Chhatinasole</li> </ul>	$\begin{array}{c} 22 & 12031.80 \text{ (N)} \\ 86^{0} & 48020.40 \text{ (E)} \\ \hline 22^{0} & 1206.70 \text{ (N)} \end{array}$	2014-15	On going
11.		<ul> <li>J.L. No. 257, Plot No. 424</li> <li>J.L. No. 282</li> </ul>	$\frac{22^{\circ}}{86^{\circ}} \frac{1200.70}{53055.20} (E)$ $\frac{22^{\circ}}{3500} \frac{3500.43320}{100} (N)$	2015-16	On going
12.	Keshpur	<ul> <li>Mouza- Suratpur, Plot No. 945 / 984</li> <li>J.L. No. 45</li> </ul>	$\frac{22^{\circ} 33\emptyset 50.43320}{87^{\circ} 33\emptyset 23.19480}$ (E) 21 [°] 54 $\emptyset$ 31.810 (N)	2013-14	2014-15
	Dantan-I	• Mouza- Pundra, Plot No. 1125	$\frac{21^{\circ} 34031.810(\text{N})}{87^{\circ} 1609.450(\text{E})}$ $21^{\circ} 560080(\text{N})$	2013-14	2014-15
14.		<ul> <li>Mouza-Hasimpur</li> <li>JL No.99, Plot No.21</li> <li>J.L. No. 17</li> </ul>	87 ⁰ 16ø46ö (E)	2014-15	On going
15.	Daspur-I	<ul> <li>J.L. No. 17</li> <li>Mouza- Nij-Narajole,</li> <li>Plot No. 235,227,228,229</li> </ul>	22 ⁰ 34ø35ö (N) 87 ⁰ 36ø53ö (E)	2013-14	2014-15
16.		<ul><li>Mouza-Ramchandrapur</li><li>JL No.139, Plot No.474</li></ul>	22 ⁰ 31ø26ö (N) 87 ⁰ 42ø03ö (E)	2014-15	On going
17.	Ghatal	<ul><li>J.L. No. 82</li><li>Mouza- Digha Anandapur,</li><li>Plot No. 174</li></ul>	22 ⁰ 40ø21.6ö (N) 87 ⁰ 38ø25ö (E)	2013-14	2014-15
18.		<ul><li>Mouza-Gholsai</li><li>JL No.100, Plot No.115</li></ul>	22 ⁰ 36ø35.1ö (N) 87 ⁰ 37ø16.4ö (E)	2014-15	On going
19.	Salboni	<ul><li>Mouza-Chaktarini</li><li>JL No.401, Plot No.1/474</li></ul>	22 ⁰ 38ø33.6ö (N) 87 ⁰ 19ø01.5ö (E)	2014-15	On going
20.	Medinipur Sadar	<ul><li>Mouza-Malkuri</li><li>JL No.24, LR-12 /RS-11</li></ul>	22 ⁰ 29ø19.0644ö (N) 87 ⁰ 7ø42.8628ö (E)	2014-15	On going
21.	Sabong	<ul><li>Mouza-Bhemua</li><li>Plot No.2727</li></ul>	22°11' 29.63" (N) 86°55'20.42" (E)	2014-15	On going
22.	Mohanpur	<ul><li>Mouza-Dobariya</li><li>JL No.190, Plot No.380</li></ul>	21 ⁰ 48ø05.4ö (N) 87 ⁰ 18ø26.3ö (E)	2014-15	On going
23.	S.D.O. Jhargram	<ul><li>Mouza-Junglekhas</li><li>JL No.395, Plot No.1693</li></ul>	22 ⁰ 27ø11ö (N) 86 ⁰ 59ø52ö (E)	2014-15	On going
24.	Garhbeta-II	<ul><li>Mouza-Babuidanga</li><li>J.L. No. 180, Plot No. 20</li></ul>	22 ⁰ 50ø57.2ö (Lat) 87 ⁰ 10ø37.4ö (Long)	2014-15	On going
25.	Pingla	<ul><li>Mouza- Samsara</li><li>J.L. No. 217, Plot No. 173</li></ul>	22 ⁰ 19ø22.44ö (N) 87 ⁰ 42ø34.40ö (E)	2015-16	On going

# Multipurpose Flood / Cyclone Shelter under Paschim Medinipur District

Annexure-III

Provisional Population of Paschim Medinipur as per census 2011													
Sub-District Name	T/R/U	P	opulation	1	0-6	Populat			Literates			lliterates	
		Р	М	F	Р	М	F	Р	М	F	Р	М	F
	Т	5943300	3032630	2910670	663134	339781	323353	4173522	2333679	1839843	1769778	698951	1070827
Paschim Medinipur District	R	5228308	2669136	2559172	599326	307186	292140	3606955	2030548	1576407	1621353	638588	982765
	U	714992	363494	351498	63808	32595	31213	566567	303131	263436	148425	60363	88062
Ramjibanpur (M)	U	19602	10028	9574	2083	1056	1027	14830	8156	6674	4772	1872	2900
Kshirpai (M)	U	16385	8272	8113	1769	887	882	12306	6676	5630	4079	1596	2483
Chandrakona (M)	U	23497	11906	11591	2465	1243	1222	17607	9501	8106	5890	2405	3485
Kharar (M)	U	12122	6138	5984	1143	575	568	9501	5149	4352	2621	989	1632
Ghatal (M)	U	54693	27981	26712	5202	2707	2495	44740	24155	20585	9953	3826	6127
Medinipur (M)	U	169127	85362	83765	14365	7259	7106	139303	72948	66355	29824	12414	17410
Jhargram (M)	U	61681	30967	30714	5007	2495	2512	50647	26635	24012	11034	4332	6702
Kharagpur (M)	U	206923	106735	100188	17731	9084	8647	163915	89075	74840	43008	17660	25348
	Т	164227	82966	81261	18301	9406	8895	104914	60968	43946	59313	21998	37315
BINPUR -II	R	160019	80845	79174	17946	9224	8722	101580	59165	42415	58439	21680	36759
	U	4208	2121	2087	355	182	173	3334	1803	1531	874	318	556
	Т	155606	78983	76623	17554	8996	8558	98353	57017	41336	57253	21966	35287
BINPUR-I	R	155606	78983	76623	17554	8996	8558	98353	57017	41336	57253	21966	35287
	U	0	0	0	0	0	0	0	0	0	0	0	0
	Т	147290	75091	72199	16530	8552	7978	100664	56954	43710	46626	18137	28489
GARBETA-II	R	147290	75091	72199	16530	8552	7978	100664	56954	43710	46626	18137	28489
	U	0	0	0	0	0	0	0	0	0	0	0	0
	Т	228460	117152	111308	27359	14115	13244	147331	82710	64621	81129	34442	46687
GARBETA-I	R	218188	111927	106261	26308	13566	12742	139851	78622	61229	78337	33305	45032
	U	10272	5225	5047	1051	549	502	7480	4088	3392	2792	1137	1655

. . . . . . . . ulation of Deschim .....

Sub District Norma	T/R/U	P	opulation	Ì	0-6	6 Populat	ion		Literates			lliterate	5
Sub-District Name	1/8/0	Р	М	F	Р	М	F	Р	М	F	Р	М	F
	Т	170149	86939	83210	20979	10657	10322	111025	61863	49162	59124	25076	34048
GARBETA-III	R	149432	76309	73123	18444	9345	9099	96585	54064	42521	52847	22245	30602
	U	20717	10630	10087	2535	1312	1223	14440	7799	6641	6277	2831	3446
	Т	135986	70045	65941	14286	7348	6938	97529	54422	43107	38457	15623	22834
CHANDRAKONA-I	R	135986	70045	65941	14286	7348	6938	97529	54422	43107	38457	15623	22834
	U	0	0	0	0	0	0	0	0	0	0	0	0
	Т	123912	63548	60364	14647	7428	7219	85928	47557	38371	37984	15991	21993
CHANDRAKONA-II	R	123912	63548	60364	14647	7428	7219	85928	47557	38371	37984	15991	21993
	U	0	0	0	0	0	0	0	0	0	0	0	0
	Т	219561	113265	106296	24762	12670	12092	159686	90061	69625	59875	23204	36671
GHATAL	R	219561	113265	106296	24762	12670	12092	159686	90061	69625	59875	23204	36671
	U	0	0	0	0	0	0	0	0	0	0	0	0
	Т	203957	103837	100120	22009	11185	10824	153970	84875	69095	49987	18962	31025
DASPUR-I	R	203957	103837	100120	22009	11185	10824	153970	84875	69095	49987	18962	31025
	U	0	0	0	0	0	0	0	0	0	0	0	0
	Т	238383	121787	116596	24628	12700	11928	184765	101454	83311	53618	20333	33285
DASPUR-II	R	238383	121787	116596	24628	12700	11928	184765	101454	83311	53618	20333	33285
	U	0	0	0	0	0	0	0	0	0	0	0	0
	Т	372719	191735	180984	47450	24298	23152	258793	145905	112888	113926	45830	68096
KESHPUR	R	372719	191735	180984	47450	24298	23152	258793	145905	112888	113926	45830	68096
	U	0	0	0	0	0	0	0	0	0	0	0	0
	Т	188801	96107	92694	21689	10970	10719	127035	71700	55335	61766	24407	37359
SALBANI	R	188801	96107	92694	21689	10970	10719	127035	71700	55335	61766	24407	37359
	U	0	0	0	0	0	0	0	0	0	0	0	0

Sub District Norma	T/R/U	Р	opulation	1	0-6	6 Populat	ion		Literates			lliterates	5
Sub-District Name	1/R/U	Р	М	F	Р	М	F	Р	М	F	Р	М	F
	Т	190555	97176	93379	24786	12709	12077	118166	67304	50862	72389	29872	42517
MIDNAPORE	R	190555	97176	93379	24786	12709	12077	118166	67304	50862	72389	29872	42517
	U	0	0	0	0	0	0	0	0	0	0	0	0
	Т	170947	86781	84166	19392	9829	9563	111051	62997	48054	59896	23784	36112
JHARGRAM	R	170947	86781	84166	19392	9829	9563	111051	62997	48054	59896	23784	36112
	U	0	0	0	0	0	0	0	0	0	0	0	0
	Т	112920	57636	55284	13109	6745	6364	73469	42549	30920	39451	15087	24364
JAMBANI	R	112920	57636	55284	13109	6745	6364	73469	42549	30920	39451	15087	24364
	U	0	0	0	0	0	0	0	0	0	0	0	0
	Т	104639	53654	50985	11070	5748	5322	67785	39312	28473	36854	14342	22512
GOPIBALLAVPUR-II	R	104639	53654	50985	11070	5748	5322	67785	39312	28473	36854	14342	22512
	U	0	0	0	0	0	0	0	0	0	0	0	0
	Т	108254	55702	52552	12598	6483	6115	63865	37818	26047	44389	17884	26505
GOPIBALLAVPUR-I	R	108254	55702	52552	12598	6483	6115	63865	37818	26047	44389	17884	26505
	U	0	0	0	0	0	0	0	0	0	0	0	0
	Т	141934	71636	70298	17111	8740	8371	81479	47873	33606	60455	23763	36692
NAYAGRAM	R	141934	71636	70298	17111	8740	8371	81479	47873	33606	60455	23763	36692
	U	0	0	0	0	0	0	0	0	0	0	0	0
	Т	115502	58543	56959	12813	6560	6253	76188	43028	33160	39314	15515	23799
SANKRAIL	R	115502	58543	56959	12813	6560	6253	76188	43028	33160	39314	15515	23799
	U	0	0	0	0	0	0	0	0	0	0	0	0
	Т	257229	131123	126106	27579	14209	13370	181249	101257	79992	75980	29866	46114
KHARAGPUR-I	R	170433	87371	83062	20180	10370	9810	115212	65920	49292	55221	21451	33770
	U	86796	43752	43044	7399	3839	3560	66037	35337	30700	20759	8415	12344

Sub District Name	T/R/U	P	opulation	1	0-6	Populat	ion		Literates			Illiterates	5
Sub-District Name	1/ K/ U	Р	М	F	Р	М	F	Р	М	F	Р	М	F
	Т	183261	92829	90432	21696	11068	10628	124747	70053	54694	58514	22776	35738
KHARAGPUR-II	R	183261	92829	90432	21696	11068	10628	124747	70053	54694	58514	22776	35738
	U	0	0	0	0	0	0	0	0	0	0	0	0
	Т	289202	145881	143321	30706	15585	15121	214360	117747	96613	74842	28134	46708
DEBRA	R	275423	139102	136321	29516	14976	14540	203243	111972	91271	72180	27130	45050
	U	13779	6779	7000	1190	609	581	11117	5775	5342	2662	1004	1658
	Т	194757	99972	94785	22522	11841	10681	145238	81003	64235	49519	18969	30550
PINGLA	R	194757	99972	94785	22522	11841	10681	145238	81003	64235	49519	18969	30550
	U	0	0	0	0	0	0	0	0	0	0	0	0
	т	271652	139523	132129	30629	15645	14984	211111	116513	94598	60541	23010	37531
SABANG	R	271652	139523	132129	30629	15645	14984	211111	116513	94598	60541	23010	37531
	U	0	0	0	0	0	0	0	0	0	0	0	0
	т	302211	153091	149120	33694	17362	16332	210657	117190	93467	91554	35901	55653
NARAYANGARH	R	293202	148614	144588	32876	16934	15942	203411	113417	89994	89791	35197	54594
	U	9009	4477	4532	818	428	390	7246	3773	3473	1763	704	1059
	т	149162	75622	73540	16326	8384	7942	103445	57829	45616	45717	17793	27924
KESHIARY	R	149162	75622	73540	16326	8384	7942	103445	57829	45616	45717	17793	27924
	U	0	0	0	0	0	0	0	0	0	0	0	0
	Т	171097	87336	83761	19752	10103	9649	112034	63849	48185	59063	23487	35576
DANTAN-I	R	164916	84215	80701	19057	9733	9324	107970	61588	46382	56946	22627	34319
	U	6181	3121	3060	695	370	325	4064	2261	1803	2117	860	1257
	Т	155001	79583	75418	17134	8842	8292	114910	63819	51091	40091	15764	24327
DANTAN-II	R	155001	79583	75418	17134	8842	8292	114910	63819	51091	40091	15764	24327
	U	0	0	0	0	0	0	0	0	0	0	0	0
	Т	111896	57698	54198	12258	6297	5961	80926	45757	35169	30970	11941	19029
MOHANPUR	R	111896	57698	54198	12258	6297	5961	80926	45757	35169	30970	11941	19029
	U	0	0	0	0	0	0	0	0	0	0	0	0

Annexure-VI

SI. No.	Name of Sub-Division / Block	Land schedule	Latitude & Longitude	Year of commencement	Year of completion
1.	BDO Ghatal	<ul><li>J.L. No. 71</li><li>Mouza- Ranirbazar, Plot No. 844/949</li></ul>	22 ⁰ 40ø19.2ö (N) 87 ⁰ 41ø30.6ö(E)	2013-14	2014-15
2.	SDO Ghatal	<ul> <li>Mouza- Kambazar, Flot No. 844 (94)</li> <li>J.L. No. 147</li> <li>Mouza- Konnagar, Plot No. 267</li> </ul>	22 ⁰ 39ø35ö (N) 87 ⁰ 44ø10ö (E)	2013-14	2014-15
3.	BDO Sankrail	<ul><li>J.L. No. 252</li><li>Mouza- Rohini, Plot No. 315 &amp; 316</li></ul>	22º09ö847ø(N) 87º05ö316ø(E)	2013-14	2014-15
4.	BDO Kharagpur-II	<ul><li>J.L. No. 385</li><li>Mouza- Madpur, Plot No. 302</li></ul>	22 ⁰ 22ø18.5ö (N) 87 ⁰ 26ø20.9ö (E)	2013-14	2014-15
5.	BDO Pingla	<ul><li>J.L. No. 83</li><li>Mouza- Pingla, Plot No. 569</li></ul>	122.284248(N), 87.5854611 (E)	2013-14	2014-15
6.	B.D.O. Binpur-I	<ul> <li>J.L. No. 790</li> <li>Plot No. 33/659</li> </ul>	22 ⁰ 35ø 38.0ö (N) 87 ⁰ 03ø 24.4ö (E)	2013-14	2014-15
7.	B.D.O. Binpur-II	<ul><li>J.L. No. 190</li><li>Mouza- Muransole, Plot No. 74</li></ul>	22 ⁰ 38ø06.96ö (N) 86 ⁰ 45ø37.91ö (E)	2013-14	2014-15
8.	B.D.O. Gopiballavpur-I	<ul><li>J.L. No. 257</li><li>Mouza- Chhatinasole, Plot No. 424</li></ul>	22º 11ø30.70ö (N) 86º 55ø22.60ö (E)	2013-14	2014-15
9.	B.D.O. Gopiballavpur-II	<ul><li>J.L. No. 287</li><li>Mouza- Beliaberah, Plot No. 190</li></ul>	22 ⁰ 16¢04.9ö(N) 86 ⁰ 57¢14.9ö(E)	2013-14	2014-15
10.	B.D.O. Jamboni	<ul> <li>J.L. No. 113</li> <li>Mouza- Kherejora, Plot No. 125/247</li> </ul>	21 ⁰ 47ø(N) 86 ⁰ 40ø(E)	2013-14	2014-15
11.	B.D.O. Dantan-I	<ul><li>J.L. No. 72</li><li>Mouza- Punja, Plot No. 439</li></ul>	21 ⁰ 59ø51.5ö (N) 87 ⁰ 17ø56.5ö (E)	2013-14	2014-15
12.	B.D.O. Medinipur Sadar	<ul> <li>J.L. No. 153</li> <li>Mouza- Muradanga, Plot No. 60</li> </ul>	22 ⁰ 26¢279ö (N) 87 ⁰ 19¢04.9ö (E),	2013-14	2014-15
13.	B.D.O. Garhbeta-II	<ul> <li>J.L. No. 111</li> <li>Mouza- Balibandh, Plot No. 192</li> </ul>	22 ⁰ 42ø22.6ö (N) 87 ⁰ 10ø24.7ö (E)	2013-14	2014-15
14.	B.D.O. Daspur-I	<ul><li>J.L. No. 54</li><li>Mouza- Nunigoda, Plot No. 25</li></ul>	22º 36ø34.86ö (N) 87º 43ø21.03ö (E)	2013-14	2014-15
15.	B.D.O. Chandrakona-I	<ul><li>J.L. No. 215</li><li>Mouza- Bamaria, Plot No. 1511</li></ul>	22 ⁰ 41ø59.1072ö (N) 87 ⁰ 37ø14.3436ö (E)	2013-14	2014-15
16.	S.D.O. Jhargram	<ul><li>Mouza -Junglekhas</li><li>JL No.395, Plot No.1693</li></ul>	22 ⁰ 45ø31.5ö (N) 86 ⁰ 9ø97.77ö (E)	2014-15	2015-16
17.	B.D.O. Jhargram	<ul><li>Mouza -Jungle Khas</li><li>JL No.395, Plot No.782</li></ul>	22º 26ø52.89ö (N) 87º 00ø17.94ö (E)	2014-15	2015-16
18.	S.D.O. Medinipur Sadar	<ul> <li>Mouza -Barpathar Cantonment</li> <li>JL No.168, Plot No.550</li> </ul>	22 ⁰ 25ø41.3ö(N) 87 ⁰ 19ø07ö(E)	2014-15	2015-16
19.	B.D.O, Salboni	<ul><li>Mouza -Chaktarini</li><li>JL No.401, Plot No.474</li></ul>	22.64298(N) 87.31841 (E)	2014-15	2015-16
20.	B.D.O, Garhbeta-I	<ul><li>Mouza -Gangani</li><li>JL No.485, Plot No.75</li></ul>	22 ⁰ 51ø25.5ö (N) 87 ⁰ 21ø05.5ö (E)	2014-15	2015-16
21.	B.D.O, Garhbeta-III	<ul><li>Mouza -Durlavganj</li><li>JL No.465, Plot No.812</li></ul>	22 ⁰ 43ø58.6ö (N) 87 ⁰ 20ø09.4ö (E)	2014-15	2015-16
22.	B.D.O, Chandrakona-II	<ul> <li>Mouza -Chandrakona</li> <li>JL No.103, Plot No.RS-442/LR-512</li> </ul>	22º 44ø7.2774ö (N) 87º 30ø44.2944ö (E)	2014-15	2015-16
23.	B.D.O, Nayagram	<ul><li>Mouza-Baligeria</li><li>J.L. No. 266, Plot No. 102</li></ul>	21 ⁰ 59ø02.7ö (N) 87 ⁰ 06ø25.8ö (E)	2015-16	Ongoing

# Relief Godown under Paschim Medinipur District

#### **DISASTER MANAGEMENT TELEPHONE DIRECTORY**

List of important officers & officials with their telephone numbers and other important telephone numbers:-

SI.	Name of the Officer and designedian	STD	Telephon	e Numbers	Mobile No.
No.	Name of the Officer and designation	Code No.	Office	Residence	
1.	Smt. Uttara Sing, Sabhadhipati, Paschim Medinipur Zila Parishad	03222	275428	275354	9434992398
2.	Sri Jagdish Prasad Meena, IAS, District Magistrate, Paschim Medinipur	03222	275571 260289	275570 275315 275427 (Fax)	9434750400 9933350400
3.	Dr. Badana Varun Chandra Sekhar, IPS Paschim Medinipur	03222	275609	275608	9083269500
4.	Sri Sukhendu Heera, IPS, Jhargram	03221	255192	255192	9836092444
5.	Sri R Arjun, IAS, Additional District Magistrate(General), Paschim Medinipur	03222	275455 275785(Fax)	275603	9800011804 8348691702
6.	Sri Arindam Neogi, Additional District Magistrate(Dev), Paschim Medinipur	03222	275272 273886(Fax)	275371	9434063886
7.	Sri Sajal Kanti Tikadar Additional District Magistrate(ZP), Paschim Medinipur	03222	276582 275071	276735	9434009694
8.	Sri Surendra Kumar Meena, IAS Additional District Magistrate(LR), Paschim Medinipur	03222	275630 263796	275415	9434063796
9.	Sri Susanta Chakrabarti, WBCS(Exe), Additional District Magistrate (Panchayat), Paschim Medinipur	03222	276582	276582	8348691781
10.	Janab Aftab Ahmed Sub-Divisional Officer, Medinipur Sadar	03222	275330 275333(Fax)	275231	8348475449
11.	Sri Sanjoy Bhattacharya, WBCS(Exe), Sub-Divisional Officer, Kharagpur	03222	225345 225516(Fax)	278859	8348691728
12.	Sri Pinaki Ranjan Pradhan, WBCS(Exe), Sub-Divisional Officer, Ghatal	03225	255145 255022(Fax)	255145	8348691724
13.	Sri N.C. Mahata, WBCS(Exe), Sub-Divisional Officer, Jhargram	03221	255026 255115	255005 256731(Fax)	8348691722
14.	Smt. Kaberi Chatterjee, Karmadhyaksha, Sishoo O Nari Unnayan, Janakalyan O Tran Sthayee Samiti, Paschim Medinipur Zilla Parishad.	-	-	-	8016655803

0240475501	271220	275004	02221	Officer in Charge	1 Г
8348475581	271336	275894	03221	Officer-in-Charge, Disaster Management Department,	15.
				Paschim Medinipur	
9836430672	271336	275894	03221	District Disaster Management Officer, Paschim Medinipur	16.
		255040	03225	Officer-in-Charge,	17.
				Disaster Management Department,	
				Ghatal	
9830934971		255011	03221	Officer-in-Charge,	18.
				Disaster Management Department,	
				Jhargram	
9083269502	Extn10	263528	03222	Addl. S.P.(H.Q.), Paschim Medinipur	19.
		263531			-
9083269501	255895	225413	03222	Addl. S.P., Kharagpur	20.
9474116775		25875032	033	Commandant, 2 Bn. NDRF (Haringhata)	21.
9474061104		(Fax)			
		267755	03224	Commandant, Indian Coast Guard,	22.
		264541 (Fax)		Haldia	
		252229	03224	CISF, Haldia	23.
9831161075		22626627	033	Kolkata Police, Disaster Management	24.
9432610946		22505136	000	Group (for Diver)	
5152010510		(Fax)			
9434416427	268495	263055	03222	Superintending Engineer, I & W.	25.
5151120127	200100	200000	00222	Midnapore. Western Circle – II	
9903423423	275491	275350	03222	Supdt Engr, PWD	26.
9433141757	275444	275565	03222	Supdt Engr, PWD (Roads)	27.
9434020715	2/3111	275275	03222	Supdt Engr, WBSEDCL – 'D' Circle, Near	28.
5454626715		273275	05222	Midnapore Central Bus Stand.	20.
9831005926		275344	03222	Superintending Engineer, Agri- Mech,	29.
5051005520		273344	05222	Midnapore Circle. Near DAV school,	25.
				Dak-Bungalow Road, Midnapore.	
9433932495	275466	275373	03222	Executive Engineer,	30.
J4JJJJZ4JJ	9433174755	275575	05222	I & W West Midnapore Divn.	50.
9830220128	267381	275765	03222	Executive Engineer, Agri-Mechanical,	31.
5050220120	207301	275705	05222	Paschim Medinipur	51.
9474932930	275616	275465	03222	Exe. Engineer, Agri Irrign.	32.
5474552550	275010	275405	05222	Aurobindanagar.	52.
9475646097		228412	03222	Executive Engineer, P.H.E. (Mech.),	33.
5475040057		220412	05222	Midnapore	55.
9775584403	266045	2752/12	03222	· · · · · · · · · · · · · · · · · · ·	34
5775564405	200043	273243	03222	- · · · ·	J.
9434305611	275391	275365	03222		35.
2 13 7 3 0 3 0 1 I		2,3303	00222		
9830229446		275672	03222		36
5050225440	273074	273072	03222		50.
9433436984		275202	02222		27
-	266045 275391 227948 275674	275243 275365 275672 275392	03222 03222 03222 03222	Executive Engineer, PHE (Civil) Paschim Medinipur Division. Executive Engineer, Highway Divn. I, PWD Roads Executive Engineer, Highway Divn. II, PWD Roads Executive Engineer, PWD Divn.I	<ul><li>34.</li><li>35.</li><li>36.</li><li>37.</li></ul>

38.	Assistant Executive Engineer, Central	03222	275283		9933140706
	Water Commission (Flood Forecas-ting				
	sub-divn, Mid) Backside road of				
	Midnapore Church School.				
39.	Asstt. Engineer, Irrigation	03228	252220		9434362484
	Panskura-II				
40.	Asstt. Engineer, Irrigation &	03225	255096		9474450321
	Waterways, Midnapore at Ghatal				
41.	Exe. Engr, East Midnapore Divn., Flood	03228	266889	266889	9433066850
	Cell				
42.	Chief Medical Officer of Health,	03222	275695	275567	9434134956
	Paschim Medinipur		275773		
43.	Dy. CMOH-II, Paschim Medinipur	03222	275854		9434205359
	, , , , ,				
44.	Superintendent of District Hospital,	03222	275503	275710	9434024681
	Paschim Medinipur	00222	270000	2/0/10	5 10 102 1001
45.	District Manager, F.C.I., Paschim	03222	275424		9800004369
4J.	Medinipur Near Mission Girls School	05222	273424		5800004505
46.	District Controller, F & S, Paschim	03222	275577		9830760270
40.	, ,	05222	275577		9850760270
47	Medinipur at Rajabazar.	02222	275502		
47.	F.C.I. Godown	03222	275563	075046	0001600400
48.	Dy. Director of Agriculture (Admn)	03222	275205	275316	9831609420
	(West), Midnapore				
49.	Jt. Director of Agriculture, Paschim	03222	275302	275574	9433568538
	Medinipur Ground floor.				
50.	Jt. Director of A.R.D. Composite State	03227	285234		9331275535
	A.H. Farm				
51.	Dy. Director, A.R.D. & Parishad Officer,	03222	275951	271362	9331275535
	Midnapore (W)		275831		
			275729		
52.	Assistant Director of Agriculture	03222	275143		9933540602
	(Admn), Midnapur.				
53.	State Animal Husbandry , Paschim	03222	275237		
	Medinipur				
54.	District Veterinary Officer, Paschim	03222	275831		
51.	Medinipur	05222	273031		
55.	Deputy Controller, Civil Defence,	03222	225513		8348691728
55.	Kharagpur	03222	223513		8348091728
56.	O/C Fire Brigade, Medinipur	03222	263895		9647091045
57.	Indian Red Cross Society, Midnapore	03222	275438		9434055029
58.	Safety Officer, Kharagpur, SE Railway	03222	257950		0002004000
59.	DRM	03222	255504		9002081000
60.	ADRM	03222	244283		9002081001
61.	D.F.O. Midnapore East, Midnapore	03222	275869		9434009512
62.	Deputy Director, Fishery, Mid (W)	03222	275610		9434010610
63.	CEO, F.F.D.A., Midnapore	03222	275653		9434203465
64.	Dy. Director, Sericulture, Mid (W)	03222	275024		

65.	Dy. Director, FPI&Horticulture, Mid (W)	03222	263955		9434517568
66.	Chairman, Midnapore Municipality	03222	275384	275998	9933030198
67.	Midnapore Municipality Water Supply	03222	265151		
68.	Chairman, Jhargram Municipality	03221	255021		9434320472
62.	Chairman, Chandrakona Municipality	03225	266221/		
			267388		
63.	Chairman, Kharagpur Municipality	03222	255347		9476329419/
					9932399635
64.	Chairman, Kharar Municipality	03225	262235		9002465879
65.	Chairman, Khirpai Municipality	03225	260233		9732770929
66.	Chairman, Ramjibanpur Municipality	03225	279523		9647001610
67.	Chairman, Ghatal Municipality	03225	255059		9434243454

### **OTHER IMPORTANT TELEPHONE NUMBERS**

SI.	Name of the Officer and	Name of	STD Code	Telephone Numb	ers
No.	Designation	STD Exchange	No.	Office	Residence
1.	Chief Secretary, Government of West Bengal	Kolkata	033	2214-5858	2321-5555
2	Principal Secretary, (Home Police) Government of West Bengal	Kolkata	033	2214-5656	2337-1322
3	Secretary, Government of West Bengal, Disaster Management Department	Kolkata	033	2214-3674	2223-2427
4.	Jt. Secretary, Govt. of West Bengal, Disaster Management Department	Kolkata	033	2214-5855	
5.	Director of Disaster Management, Govt. of West Bengal	Kolkata	033	2244-2795	
6.	Dy. Director of Disaster Management, Govt. of West Bengal	Kolkata	033	22447358	
7.	Area Cyclone Warning Centre, Kolkata	Calcutta	033	24793941 24793942 24793943	2493059
8.	1905 Light Regiment Artillery C/O 99 APO, Kanchrapara, Dist. 24- Parganas (North).	Contact: Major	Company Commander, Kanchrapara	033-25871464	
9.	CWDS, Alipur	Kolkata	033	24398744	

10.	Secy. I&WD, Jalasampad Bhaban, Saltlake City, Bidhannagar, Kolkata-91	Kolkata	033	23216980 23378489	
11.	Chief Engineer-I, I&WD Jalasampad Bhaban, Saltlake City, Bidhannagar, Kolkata-91	Kolkata	033	23215749	Fax 23346245
12.	Chief Engineer-II, I&WD Jalasampad Bhaban, Saltlake City, Bidhannagar, Kolkata-91	Kolkata	033	23215327	Fax 23214928
13.	Flood Control Room, I&WD	Kolkata	033	23218341	
14.	DVC Office	Kolkata	033	23551247	9831954278
15.	Control Room, Kol	Kolkata	033	23553988	
16.	Central Land Despatch Control	Maithan	06540	294837	
17.	Exe. Engr, Durgapur, Barrage	Durgapur Barrage	0343	2557268	
18.	Executive Engineer, Kangsabati-II, Khatra, Bankura (Barrage Division)	Khatra	03243	255236	255272
19.	CWC, Kolkata	Kolkata	033	23373296	
20.	CWC, Asansole	Asansole	0341	2253442	

# Contact details of Block Development Officers

	No. of RDO	Contact No.	Office Information		
Name of Block	Name of Block Name of BDO Of		Office No.	Fax No.	Email ID
Daspur-I	Bhaskar Ray, WBCS (Exe.)	8348691760	03225-254235		bdodaspur1@gmail.com
Daspur-II	Prasanta Maity, WBCS (Exe.)	8348691761	03225-248366	03225-248366	bdodasp2@gmail.com
Ghatal	Sanjay Pandit, WBCS (Exe.)	8348691759	03225-255045	03225-255045	bdoghatal9@gmail.com
Chandrakona-I	Surajit Bhar, WBCS (Exe.)	8348691762	03225-260235		chandrakona1@gmail.com
Chandrakona-II	Gouri Sankar Bhattacharyya, WBCS (Exe.)	8348691763	03225-266239	03225-266239	bdockn2@gmail.com
Sabong	Bikash Majumdar, WBCS (Exe.)	8348691744	03222-249232	03222-249232	bdosabang@gmail.com
Pingla	Anindita Roy Chowdhury, WBCS (Exe.)	9002010896	03222-238542	03222-238542	pinglablock@gmail.com
Kharagpur-II	Amit Seth, WBCS (Exe.)	9434145944	03222-247235		bdokharagpur2@rediffmail.com
Debra	Jayanta Das, WBCS (Exe.)	9434030727	03222-244273	03222-294357	bdodebra@redffmail.com
Dantan-II	Runu Roy, WBCS (Exe.)	8348691747	03229-259257	03229-259257	bdodan2@gmail.com
Mohanpur	Parimal Gayen, WBCS (Exe.)	9733559848	03222-232239		bdo_mohanpur@rediffmail.com
Dantan-I	Manjushree Mandal, WBCS (Exe.)	9434060611	03229-253234	03229-253234	bdo@dantan1.in
Keshiary	Goutam Shyanal, WBCS(Exe.)	9932638009	03229-252236		bdokeshiary@gmail.com
Narayangarh	Manik Lal Singh Mahapatra, WBCS (Exe.)	9434403232	03229-255229	03229-255300	bdongrblock@gmail.com
Kharagpur-I	Krishnendu Mandal, WBCS (Exe.)	9434005909	03222-291032	03222-291032	kgp1ps@gmail.com
Garbeta-I	Bimal Kumar Sharma, WBCS(Exe)	8348691738	03227-265053	03227-267492	bdo.garh1@gmail.com
Garbeta-II	Lokenath Sarkar, WBCS (Exe)	8348691739	03227-288237	03227-288266	garhbeta2@gmail.com
Garbeta-III	Subhankar Biswas,WBCS(Exe)	8348691740	03227-282274	03227-282274	bdogarhbeta3@gmail.com
Salboni	Puspal Sarkar, WBCS (Exe)	8436517938	03227-285229	03227-285229	bdosalboni@gmail.com
Keshpur	Utpal Kumar Ghosh,WBCS (Exe)	9434744491	03222-750248	03227-50248	keshpurbdo@gmail.com
Medinipur Sadar	Ritwik Hazra, WBCS (Exe)	8348691735	03222-275211	03222-275211	midsadarbdo@gmail.com
Gopiballavpur-I	Biswanath Chowdhury, WBCS (Exe.)	8348691753	8348691753	03221-266240	bdogopi1@gmail.com
Gopiballavpur-II	Koushik Ghosh, WBCS (Exe.)	8348691754	03221-261240	03221-261402	bdogopi2@gmail.com
Nayagram	Bijoy Sarkar, WBCS (Exe.)	8670422375	03223-267206		bdonayagram@gmail.com
Jhargram	Sudarshan Choudhury, WBCS (Exe.)	8348691751	03221-255071	03221-255071	bdojhargram@gmail.com
Sankrail	Md. Wasiullah, WBCS (Exe.)	8348691756	03223-268248	03223-268532	bdo.sankrail@gmail.com

Binpur-I	Joytindranath Bairagi, WBCS (Exe.)	8348691757	03221-263260	03221-263260	bdolalgarh@gmail.com
Binpur-II	Santu Tarafdar, WBCS (Exe.)	8348691758	03221-253240	03221-253439	bdobelpahari@gmail.com
Jamboni	Md. Alim Ansari, WBCS (Exe.)	8348691755	03221-268249	03221-268249	jambonibdo@gmail.com

## Additional District and Field level contact numbers of Sericulture Department

SI.	Name of the	Name of in- charge	Service Area	Phone No.
	establishment	with designation		
1.	Office of the Deputy Director of Sericulture, Jail Road, Michel Madhusudan Nagar,	Sri Phalgooni Kr. Mukherjee, Deputy Director, Sericulture.	Entire District	03222 275024
	Midnapore Town.			
2.	Debra Sericulture Complex, At + P.O. Debra Bazar, Midnapore (W)	Sri Swapan Kr. Maity, Extension Officer, Sericulture.	Govt. Farm at Debra	03222 243218
3.	Technical Service Centre, Debra-I, P.O. Marhtola, at Marhtola Satyapur G.P. Office Building, Mid (W)	Sri Gouri Kinkar Laha, Extension Officer, Sericulture.	G.P.No.2 (except Vill. Birsinghpur) G.P. No.3 under Debra Block, G.P. 12,14,15 (Vill Kapastikri, Ajodhya-barh, Enayetpur only) under Keshpur GP.	03222 237224
4.	Technical Service Centre, Debra-II at Debra Cocoon Market, P.O. Debra Bazar, Midnapore (W)	Sri Shyamal Kr. Dey, Extension Officer, Sericulture	G.P.No.9,11/1, 11/2,5/1,5/2,6,4 under Debra Block. Kharagpur-II Block Vill. Biswanathpur, Gopinathpur, Badar, Brahmangeria, Chakmansur, Maheshpur under 15 Enayetpur GP of Keshpur Block.	03222 243218
5.	Technical Service Centre, Golgram, P.O. Golgram, at Golgram G.P. Office Building, Mid (W)	Sri Aloke Kr. Ghosh, Asstt. Inspector of Sericulture.	GP No.1,7,8, and Vill. Birsinghpur of GP No.2 under Debra Block, Daspur Block.	03222 240406
6.	Technical Service Centre, Sabang at Debhog G.P. Office building, P.O. Sabang, Midnapore (W)	Sri Tarapada Ruhidas, I/O, T.S.C., Sabang Sericulture, (Looking after Sabang & Pingla Blocks)	GP No.1,2,7,8,9,10,12 of Sabang Block. G.P.No.1,2,4,5,6,9 of Pingla Block	03222 248222

SI. No.	Panchayat Samity	Name of Savapati	Contact No.
1.	Garhbeta-I	Lipika Piri	9732900972
2.	Garhbeta-II	Manju Duley	9933403090
3.	Garhbeta-III	Himani Tudu	9002647978
4.	Salboni	Nepal Chandra Singha	9732517843
5.	Keshpur	Subhra Dey (Sengupta)	9933028373
6.	Medinipur Sadar	Harendra Nath Mahata	8348731365
7.	Debra	Munmun Sen (Mondal)	9735432948
8.	Kharagpur-I	Sakti Pada Mandal	9474598114
9.	Kharagpur-II	Sabith Aktari	9933526358
10.	Dantan-I	Anjali Bari	7872725443
11.	Dantan-II	Jashoda Murmu	9679297336
12.	Narayangarh	Sanatan Mangal	9932716499
13.	Pingla	Sita Murmu	9002468683
14.	Sabong	Amal Kumar Panda	9733988448
15.	Mohanpur	Tapan Kumar Pradhan	9732612629
16.	Keshiary	Soma Dandapat	9547386814
17.	Binpur-I	Krishnagopal Roy	9800085801
18.	Binpur-II	Banshi Badan Mahato	8001074424
19.	Jamboni	Samir Kumar Dhal	9732878330
20.	Sankrail	Manorama Patra	9932884171
21.	Gopiballavpur-I	Rita Rani Badhuk	9800697950
22.	Gopiballavpur-II	Tarachand Sing	7872012878
23.	Nayagram	Ujjwal Dutta	9733059760
24.	Jhargram	Smt. Rekha Saren	9635419253
25.	Ghatal	Madhumita Samanta	8768147343
26.	Daspur-I	Gita Rani Goswami	9609415343
27.	Daspur-II	Arun Kumar Mukherjee	9002387035
28.	Chandrakona-I	Sambhu Nayak	9647076902
29.	Chandrakona-II	Satyakinkar Paul	9647203364

#### List of Sabhapati of Panchayat Samity with contact No. under Paschim Medinipur

#### List of Karmadhyaksha (Sishoo O Nari Unnayan, Janakalyan O Tran Sthayee Samiti) with contact No.

SI. No.	Panchayat Samity	Name	Mobile No.
1.	Garhbeta-I	Putul Adhikari	9775070506
2.	Garhbeta-II	Archana Murmu	8348659485
3.	Garhbeta-III	Firoza Mallick	9800954601
4.	Salboni	Rita Manna Dy	9933806333
5.	Keshpur	Mukul Chakraborty	7872722389
6.	Medinipur Sadar	Srabanti Mandal	9732780905
7.	Debra	Mamoni Kar	9851842472
8.	Kharagpur-I	Sanaka Dolai	9775287355
9.	Kharagpur-II	Keya bera	9635662561

10.	Dantan-I	Jharna Das	9733526846
11.	Dantan-II	Shaina Bibi	7602364466
12.	Narayangarh	Shikha Rani Bhattacharya	9932333724
13.	Pingla	Sumoma Mandal (Bera)	9733740144
14.	Sabong	Mamani Das	9932476576
15.	Mohanpur	Lila Khatua	9679635770
16.	Keshiary	Tapati Mahato	8158830346
17.	Binpur-I	Jayanti Aguyan	9733980697
18.	Binpur-II	Munmun Nayek	8670763535
19.	Jamboni	Sujata Mandal	9932150926
20.	Sankrail	Manalisha Mahato	9547632860
21.	Gopiballavpur-I	Babita Rana	8016322103
22.	Gopiballavpur-II		9932742403
23.	Nayagram	Mamoni Chowdhury	8016893219
24.	Jhargram	Purnima Nayek	8001885241
25.	Ghatal	Sujata Roy	9732917581
26.	Daspur-I	Moumita Dolai	9635323310
27.	Daspur-II		9800639044
28.	Chandrakona-I	Paroma Khan	9733951394
29.	Chandrakona-II	Rinku Malas	9932290035

# **Telephone No. of Pradhan**

Sl. No.	Name of Block	Name of the G.P.	Name of the Pradhan	Contact No.
1.		Banspahari	Muktarani Pal	8016851456
2.		Bhulaveda	Jamini Sing	9800631356
3.		Simulpal	Lilabati Hansda	7797151804
4.	Binpur-II	Sandapara	Malati Kisku	9647295613
5.		Belpahari	Bhabesh Mahata	9733546532
6.		Bhelaidiha	Nepur Mahata	9800440835
7.		Silda	Harendra Mahata	9679678875
8.		Kanko	Kalpana Besra	9635516064
9.		Harda	Madan Mohan Pratihar,	9434997026
10.		Ergoda	Baidyanath Saren	9735490891
11.		Laxmipur	Rupchand Hemram	9775143031
12.		Jara	Shampa Mondal	9153419609
13.	Chandrakona-I	Mangrul	Baidyanath Tudu	8017894280
14.	Chanulakona-1	Manikkundu	Dilip Chakraborty	9732829329
15.		Manoharpur-I	Rogina Begam	8016028739
16.		Manoharpur-II	Mahadev Mallick	9775539797
17.		Alikosha	Gita Barik	8967588918
18.	Dantan-I	Tararui	Pranati Bera	7407771147
19.		Manoharpur	Sabita Maity	8145226327

20.		Salikotha	Sanchita Bibi	9800661902
21.		Angua	Saraswati Sasmal	9734838895
22.		Chakismilepur	Sabita Das	9800311096
23.		Anikola	Mintu Jana	8348855465
24.		Dantan-I	Imran Khan	9732491975
25.		Dantan-II	Damni Hemram	9609862867
26.		Talda Pradhan	Sushila Chatar	8145229976
27.		Jenkapur Pradhan	Rikta Payra	9800240382
28.		Turka Pradhan	Sangeeta Shit	9563817973
29.	Dantan-II	Sabra Pradhan	Raosana Bibi	9593118480
30.		Saurikotbar Pradhan	Tapasi Patra	9564051984
31.		Porolda Pradhan	Saraswati Kundu	9593642327
32.		Haripur Pradhan	Ruma Jana	7872150802
33.		Nij-Narajole	Gagan chandra Samanta	9593101931
34.		Rajnagar	Sumita Alu	8145301389
35.		Nandanpur-I	Laxmi Ghosh	8016013953
36.		Nandanpur-II	Rajib Das Thakur	9932068593
37.		Sarberia-I	Biswanath Bari	9732732010
38.	Daspur-I	Sarberia-II	Kakali Pramanik	8972997054
39.		Basudevpur	Kohinoor Khatun	8972393973
40.		Panchberia	Nibharani Senapati	9679274914
41.		Daspur-I	Rama Chakraborty	9647830556
42.		Daspur-II	Kalpana Dal Bera	9735716036
43.		Khanjapur	Anita Patra (Karmakar)	8145640162
44.		Kamalpur	Ajit Kumar Manna	9332114513
45.		Ranichak	Rita Samanta	8927784452
46.		Sahachak	Sikha Dolai	9547243764
47.		Chaipat	Swapan Mondal	9732728725
48.		Benai	Subhas Bardolai	9733659018
49.	Daspur-II	Kheput	Jyotsnara Khatun	8967990804
50.	Daspui-II	Nischintapur	Sritekona Patra	7407350108
51.		Gochhati	Madan Mohan Bera	9932112120
52.		Palaspai	Madhumita Hudait	9933897743
53.		Goura	Sital Chandra Khanra	9732837852
54.		Khukurdaha	Mukunda Bhunia	9564108825
55.		Joteghanashyam	Anup Das	9647139657
56.		Dudkomra	Saraswati Das	9732744913
57.		Bhabanipur	Shishir Maiti	9734320585
58.		Bharatpur	Basanti DhalBera (Bardolai)	8372978285
59.		Satyapur	Manindra Nath Kamilya	9933426625
60.	Debra	Khanamohan	Jharna Tudu	9679324356
61.	Debia	Debra-I	Kalyani Rana	8972695652
62.		Debra-II	Ranjan Sing	9002385069
63.		Jalimanda	Sudarshan Maji	9614334431
64.		Malighati	Kabita Puilya	9932242616

65.		Golgram	Pratima Mukherji	9749185625
66.		Shanrpur Lowada	Binay Krishna Mani	8001821185
67.		Duan-I	Lakshi Panda	9679614314
68.		Duan-II	Fulmoni Murmu	9434742081
<u>69.</u>		Radhamohanpur-I	Binod Bihari De	9735297725
70.		Radhamohanpur-II	Jayanti Samanta	7407743978
71.		Kadrauttarbl	Mahatabuddin Ahammad	9734687298
72.		Sandhipur	Anaur Mahadanda	9775280778
73.		Baramura	Mita Senapati	8158863514
74.		Shyamnagar	Reshma Parvin	7872702850
75.		Dhadika	Madhu Patra	9564450860
76.		Agra	Uma Kundu	9733963185
77.	Garhbeta-I	Benechapra	Ajit Bagdi	9635433385
78.		Amkopa	Sumi Mandi Hansda	9732733960
79.		Amlagora	Sobha Basu	8972547148
80.		Garanga	Subhash Maji	7407790682
81.		Garhbeta	Raju Lohar	8001623022
82.		Kharkusma	Saraswati Hembram	8348739365
83.		Goaltore	Mamata Bisoi	9734337538
84.		Pingboni	Jyotsna Saren	9933029077
85.		Jirapara	Jyotsna Saren	8016496751
86.		Patharpara	Namita Mahata	9647371666
87.		Gohaldanga	Ramala Mandi	9647291814
88.	Garhbeta-II	Makli	Jhumpa Kundu(Pramanik)	9932716586
89.		Amlasuli	Sumitra Singhamahapatra	7872066026
90.		Sarabot	Ajit Lohar	8016588778
91.		Piasala	Aktar Ali Khan	9800207532
92.		Jogardanga	Manik Murmu	9735743408
93.		Raskundu	Kanchan Das	9564191327
94.		Karsa	Md. Kabirul Islam Khan	9932831131
95.		Amsole	Sachin Kisku	9564734589
96.	Carbbata III	Uriasai	Sharmila (Karak) Mal	8116905632
97.	Garhbeta-III	Satbankura	Dilip Ghosh	8967695958
98.		Sankarkata	Sakuntala Sinha	9614217561
99.		Nayabasat	Saibal Kanti Roy	9932613779
100.		Nalbona	Jaba Mahata	9933939985
101.		Satma GP	Bina Shit	8967191031
102.		Amarda GP	Manas Patra	9933403242
103.		Sasrah GP	Jayanti Sing	9933332865
104.	Gopiballavpur-I	Saria GP	Bablu Murmu	9800849591
105.		Gopiballavpur GP	Namita Jana(Ghosh)	9800348214
106.		Alampur GP	Sima Das Pradhan	8170830720
107.		Kendugari GP	Srikanta Nayek	7602002616
108.	Gopiballavpur-	Chorchita	MALINA GHADAI	7602936750
109.	II	Nota	RAMANATH SINGH	9635825610

110.		Tapsia	BISHNUPRIYA BAG	9547995100
111.		Kuliana	SAMIR PATRA	7602937919
112.		Beliaberah	ANANTA KUMAR SING	8001408466
113.		Kharbandhi	PARUL SHIT	9593445922
114.		Petbindhi	KALIPADA SUR	9932541238
115.		Dharsa GP	Smt. Pramila Murmu (Hansda)	9932122518
116.		Parihati GP	Smt. Bharati Mudi	9679318759
117.		Kapgari GP	Smt. Gita Patar	9800628076
118.		Gidhni GP	Smt. Bulbul Mahata	9564102351
119.	Jamboni	Lalbandh GP	Smt Gita Besra	9635663488
120.	Junicom	Chilkigarh GP	Smt. Mayana Hembram	7872138289
120.		Dubra GP	Sri Haradhan Jal	9609083362
121.		Jamboni GP	Sri Kalipada Mahata	8768495741
122.		Kenddangri GP	Sri Srijatan Rana	8001467564
123.		Chichra GP	Sri Dilip Barik	9932479711
124.		Ghritagram	Dipali Shit	8768659886
125.		Khajra	Srimati Hembram	8001339232
120.			Mamoni Bhakta	8972221526
127.		Santrapur		9933784562
	Vashiam	Kusumpur	Subrata Dey Ekadasi Pramanik	
129.	Keshiary	Baghasty		8001272919
130.		Nachipur	Manibala Ghosh	8972675330
131.		Keshiary	Sephali Pahari (In Charge)	9733118050
132.		Lalua	Rameswar Murmu	9732721298
133.		Gaganeswar	Bandana Sing	7872022584
134.		Sital Bhunia	Jorakeudi Solidiha	9733865241
135.		Manashi Patra	Sirsa	9872492705
136.		Rabindranath Maity	Amanpur	9735300352
137.		Habiba Begum	Golar	9933424729
138.		Mir Hamedul Islam	Mugbasan	9933424579
139.		Renupada Bardolai	Jagannathpur	9635291974
140.		Ajit Barik	Teghori	9547077459
141.	Keshpur	Sahanara Begum	Amrakuchi	9872456247
142.		Prasanna Kr. Paul	Anandapur	9932186595
143.		Swapna Khan	Keshpur	9775297812
144.		Sk. Habibur Rahaman	Kalagram	9735383024
145.		Sanjay Karan	Sarisakhola	9547073758
146.		Sk. Jasimuddin	Dhalhara	8640094472
147.		Samir Murmu	Jhentla	8159052453
148.		Kalyani Singha	Enayetpur	9647123240
149.		Arjuni, G.P.	Adal Nayek	9679277272
150.		Hariatara G.P.	Anima Mahata	7602529591
151.	Kharagpur-I	Bhetia G.P.	Malati Mahata	9733728633
152.	01	Kalaikunda G.P.	Tiya Rani Jana	9434023866
153.		Gopali G.P.	Nilmoni Saren	9051354204

154.		Khelar G.P.	Sukhendu Paul	9647012175
155.		Barkola G.P.	Lakshmi Mudi	8641949340
156.		Changual	Chandan Chakraborty	9775072827
157.		Sankoa	Rebati Kisku	9733596055
158.		Lachhmapur	Tapasi Jana	9434128768
159.		Chakmakrampur	Kajari Atta	8900478714
160.	Kharagpur-II	Kaliara- I	Sohagi Baskey	8515979380
161.		Kaliara- II	Manimala Ghosh	9002503217
162.		Paparara - I	Biswanath De	8609586288
163.		Paparara - II	Lata Rani Mana	9733938753
164.		Palsya	Arun Nayak	8372934527
165.		Mokrampur	Dhiren Pandit	9800502294
166.		Gramraj	Alpana Sing	9733620800
167.		Narma	Pralay Kumar Sing	9647039842
168.		Kunarpur	Smt. Sita Nayek	7872738102
169.		Pakurseni	Usha Rani Sing	9768836546
170.		Narayangarh	Susmita Bhunia	9547524823
171.		Kashipur	Mallika Dey	9775203624
172.	NT 1	Belda-I	Sabita Rani sahoo	8001312030
173.	Narayangarh	Belda-II	Sulekha dey	9474692079
174.		Ranisarai	Gobardhan hembram	9733978877
175.		Mannya	Gorachand hui	8145321386
176.		Tutranga	Nandita jana	8348831801
177.		Bakhrabad	Usha ghorai	8001471647
178.		Khurshi	Hiranmayee bhanja(mondal)	9153303311
179.		Kushbasan	Sukumar jana	9593459404
180.		Hemchandra	Sambari murmu	9564891909
181.		Debhog	Mousumi Das	9564472722
182.		Nowgan	Ranjit Sing	9564440780
183.		Danra	Madhab Chandra Patra	9800687838
184.		Dasagram	Sanchita Bag	9547311732
185.		Sarta	Namita Kar	9564712075
186.		Chaulkuri	Abdul Siddik Mir	8389867228
187.	Sabong	Narayanbarh	Anil Patra	9735413125
188.		Sabang	Rina Mallik	7872653117
189.		Balpai	Sandip Dhal	9732812899
190.		Bhemua	Brajendra Mohan Manna	9609974788
191.		Mohar	Sutapa Bera	8348042928
192.		Bural	Rafik Ali Sayad	9647102468
193.		Bishnupur	Gurupada Manna	9732967072
194.		Debagram GP	ALAKA MAHATA (DEBSINGHA)	8967762461
195.	Salboni	Bishnupur GP	MADHUSUDAN DOLAI	8972941452
196.		Salboni GP	SAKTIRANI PAL	9733986037
197.		Bankibandh GP	SAIYED TAFAJJAL	8016891093

			HOSSAIN	
198.		Lalgeria GP	JAMUNA SAREN	9749876352
199.		Bhimpur GP	MANGALA BAGAL	8001730390
200.		Satpati GP	RUTNI BASKEY	8158873713
		•	BRITI CHAKRABORTY	9734047352
201.		Garhmal GP	(MUKERJEE)	
202.		Kasijora GP	SHYAM SUNDAR DOLOI	9735488685
203.		Karnagarh GP	BASANTI MAHATO	9832070621
204.		Ragra	BARSHA DAS	9641066100
205.		Andhari	ANJALI DALAI	9547563831
206.		Dhanghori	NIRANJAN HEMBRAM	8348474463
207.		Pathra	DHIRENDRA NATH MAHATA	9609042023
208.	Sankrail	Khudmorai	PRATIMA SHIT	9735316006
209.		Sankrail	CHURAMONI MURMU	9932795477
210.		Chhatri	SHRIMATI MANDI	9547632643
211.		Rohini	SASANKA HATUI	8373871909
212.		Kultikri	SUSAMA KISKU (PATAR)	9547318085
213.		Laudaha	MANJURANI KHATUA	9932652201
214.		Kusumda	Smt. Gita Rani Khanra (Hor)	8372976994
215.		Jamna	Sk. Mafijul	9933611948
216.		Dhaneswarpur	Sk. Hasibul Rahaman	9775826118
217.		Karkai	Smt. Namita Dey	9732409170
218.	D' 1	Maligram	Smt. Sulekha Maity	9775129392
219.	Pingla	Khirai	Smt. Uma Sing (Tudu)	9932617853
220.		Gobardhanpur	Tapan Kumar Mondal	9800847200
221.		Pindrui	Birendra Bera	9593431461
222.		Jalchak-I	Ajit Das	7407614964
223.		Jalchak-II	Pratap Batul	9647322893
224.		Patina	Rabindranath Murmu	8016110548
225.		Chandabilla	Tapan Mukhi	7602379818
226.		Barakhankri	Paresh Bera	8001841588
227.		Malam	Parboti Murmu	9836320812
228.		Baranegui	Girish Chandra Shit	9735521201
229.	Novomon	Kharikamathani	Mrinmoy Mahata	8670223508
230.	Nayagram	Nayagram	Susanta Patra	9734628672
231.		Jamirapal	Aparna Paira	9647194211
232.		Berajal	Sarswati Saren	7872645968
233.		Baligeria	Pratima Mahata	7797426621
234.		Arrah	Gouranga Mahata	8001318668
235.		Chandarekha	Subodh Mandi	9647006527
236.		Bhagabantapur-I	Dipali Kotal	9733503782
237.	Chandrakona-II	Bhagabantapur-II	Ismail Khan	9679879265
238.	Ullanul akulla-11	Basanchara	Namita Kotal	9732953173
239.		Kuanpur	Anjali Khan	9679385706

240.	Bandipur-I	Paritosh Kolay	9933086794
241.	Bandipur-II	Barnali Kotal	9547045244

#### NAME OF THE GRAM PANCHAYATS OF THE DISTRICT Midnapur Sub-Division

Midnapur Sub-Division						
MED	INIPUR		GARH	BETA-I		
1	Dherua	03222-288105	1	Kadra-Uttarbil	9734685300	
2	Chandra	03222-288128	2	Sandhipur	9732059509	
3	Monidaha	03222-288173	3	Baramura	9775135434	
4	Kankaboti	03222-288566	4	Shyamnagar	03227-286540	
5	Siromoni	03222-275167	5	Dhadika	03227-286224	
6	Panchkhuri-I	03222-187222	6	Agra	03227-258262	
7	Panchkhuri-II	03222-235202	7	Benachapra	03227-258214	
8	Bonpura	03222-287219	8	Amkopa	03227-284246	
9	Pathra	03222-235302	9	Amlagora	03227-265098	
SALB	ONI		10	Garanga	03227-265210	
1	Debagram	9933152609	11	Garhbeta	03227-265111	
2	Bishnupur	9775204802	12	Kharkusma	9733588980	
3	Salboni	03227-285238	GARH	BETA-II		
4	Bankibandh	03227-285231	1	Goaltore	03227-288236	
5	Lalgeria	03227-205818	2	Pingboni	03227-288233	
6	Bhimpur	9002941244	3	Jirapara	9775286413	
7	Satpati	03222-284502	4	Patharpara	9933589852	
8	Garhmal	9679261334	5	Gohaldanga	03227-284383	
9	Kasijora	03222-284445	6	Makli	9333791572	
10	Karnagarh	03222- 297211	7	Amlasuli	03227-281218	
KESH	PUR		8	Sarbot	03227-205675	
1	Jorakeudi-Solidiha	9734646077	9	Piasala	03227-284250	
2	Sirsa	9735678871	10	Jogardanga	03227-284017	
3	Amanpur	9933088784	GARH	BETA-III		
4	Golar	9635657989	1	Raskundu	03227-287222	
5	Mugbasan	9932579103	2	Karsa	03227-262236	
6	Jagannathpur	9002782537	3	Amsole	03225-266791	
7	Teghori	9932685218	4	Uriasai	9932729373	
8	Amrakuchi	9593124289	5	Satbankura	03227-282255	
9	Anandapur	9434341177	6	Sankarkanta	03227-282250	
10	Keshpur	9783950446	7	Nayabasat	03227-283864	
11	Kalagram	9564241068	8	Nalbona	9732875177	
12	Sarisakhola	9775287037				

13	Dhalhara	9434152708		
14	Jhentla	9800680991		
15	Enayetpur	9547374487		

### Kharagpur Sub-Division

KHARAGPUR-I				MOHONPUR	
1	Arjuni	9434209142	1	Sautia	03220-232355
2	Hariatara	9933435402	2	Siyalsai	03220-232552
3	Bhetia	9679619897	3 Mohanpur		03220-232238
4	Kalaikunda	03222-233027	4 Nilda		03229-251246
5	Gopali	03222-279758	5 Tanua		9732619125
6	Khelar	03222-295334		SABONG	
7	Barkola	03222-291036	1	Debhog	03222-248222
k	(HARAGPUR-II		2	Nawgan	03222-285725
1	Chakmakrampur	03222-289575	3	Danrra	03222-246600
2	Sankoa	03222-295296	4	Dasagram	03222-246309
3	Kaliara-I	03222-247348	5	Sartta	03222-246477
4	Kaliara-II	03222-941487	6	Chaulkuri	03222-285587
5	Paparara-I	03222-247219	7	Narayanbarh	03222-285720
6	Paparara-II	03222-247587	8	Sabang	03222-249239
7	Palshya	03222-654055	9	Balpai	03222-204346
8	Changual	03222-295459	10	Bhemua	03222-218943
9	Lachhmapur	03222-291014	11 Mohar		03222-285099
	DANTAN-I		12 Bural		03222-285117
1	Alikasa	03229-242035	13	Bishnupur	03222-201208
2	Tararui	03229-253104		NARAYANGARH	
3	Manoharpur	03229-250290	1	Mokrampur	03222-263755
4	Salikhotha	03229-201295	2	Gramraj	03222-231638
5	Angua	03229-253459	3	Narma	03222-231723
6	Chakismailpur	03229-254273	4	Kunarpur	03222-231728
7	Anikola	03220-218738	5	Pakurseni	03222-211310
8	Dantan-I	03229-253243	6	Narayangarh	03229-258237
9	Dantan-II	03229-253250	7	Kashipur	03229-205105
	DANTAN-II		8	Belda-I	03229-255202
1	Talda	9775025509	9	Belda-II	03229-255214
2	Sabra	8001339363	10	Ranisarai	03229-250287
3	Jenkapur	9002671566	11	Mannya	03229-205798
4	Turka	9800743749	12	Tutranga	03229-255366
5	Saurikoatbar	9933368856	13	Bakhrabad	03229-255201
6	Poralda	9800063745	14	Khurshi	03222-246347
7	Haripur	9775254924	15	Kushbasan	03229-240028
	KESHIARY		16	Hemchandra	03229-240076
1	Ghritagram	03229-286359		DEBRA	
2	Khajra	03222-286322	1	Bhabanipur	03222-237688
3	Santrapur	03229-201131	2	Bharatpur	03222-237313

4	Kusumpur	03222-265131	3	Satyapur	03222-237224
5	Baghasty	03229-241054	4	Khanamohan	03222-243208
6	Nachhipur	03229-252232	5	Debra-I	03222-243232
7	Keshiary	03229-252240	6	Debra-II	03222-243255
8	Lalua	03229-255173	7	Jalimanda	03222-239339
9	Gaganeswar	03229-242026	8	Malighati	03222-251012
	PINGLA		9	Golgram	03222-240406
1	Kusumda	03222-238290	10	Snarpur-Lowada	03222-240205
2	Jamna	03222-238615	11	Duan-I	03222-244274
3	Dhaneswarpur	03222-248702	12	Duan-II	03222-244376
4	Karkai	03222-204484	13	Radhamohanpur-I	03222-245309
5	Maligram	03222-241376	14	Radhamohanpur-II	03222-245274
6	Khirai	03222-238961			
7	Gobardhanpur	03228-246612			
8	Pindrui	03228-246740			
9	Jalchak-I	03228-236428			
10	Jalchak-II	03222-241400			

#### **JHARGRAM SUB-DIVISION**

JHARGRAM GOPIBALLAVPUR-I					
1	Radhanagar	7602992684	1	Satma	9732856634
2	Bandhgora	03221-209646	2	Amarda	9547890465
3	Salboni	8348222402	3	Sasra	9002278698
4	Sapdhara	9734386929	4	Saria	9932730916
5	Lodhasuli	9593484092	5	Gopiballavpur	9002780960
6	Nidabahara	9775613700	6	Alampur	9679470685
7	Patasimul	8348847192	7	Kendugari	9933077445
8	Manikpara	03222-230243		GOPIBALLAVPUR-II	
9	Dudkundi	9733838862	1	Chorchita	9162633343
10	Chubka	03222-236216	2	Nota	9933871913
11	Sardiha	9734617193	3	Tapsia	9932107248
12	Aguiboni	255563	4	Kuliana	9800502695
13	Chandri	9933578131	5	Beliaberah	8016376003
	JAMBONI		6	Kharbandhi	9593468499
1	Dharsa	03221-267377	7	Petbindhi	8001339519
2	Parihati	03221-267264		NAYAGRAM	
3	Kapgari	9002878997	1	Patina	9775576680
4	Gidhni	03221-268259	2	Chandabilla	9609084447
5	Lalbandh	9732864807	3	Barakhankri	9933890213
6	Chilkigarh	9735753993	4	Malam	7797444276
7	Dubra	03221-265238	5	Baranegui	9732882739
8	Jamboni	9735743587	6	Kharikamathani	03223-267230
9	Kendangri	9775057451	7	Nayagram	03223-267205
10	Chichira	03221-264597	8	Jamirapal	8116830491
	SANKRAIL		9	Berajal	8045028769

1	Dhanghori	9145566412	10	Baligeria	9732865751
2	Ragra	9933750945	11	Arrah	9609054984
3	Andhari	9647181549	12	Chandarekha	9734420733
4	Rohini	03223-268328		BINPUR-II	
5	Chhatri	03223-205445	1	Banspahari	9735341155
6	Pathra	9733838583	2	Bhulaveda	9735341155
7	Khudmarai	9733500642	3	Simulpal	9800075139
8	Sankrail	9609168433	4	Sandapara	9800242246
9	Kultikri	03223-265231	5	Belpahari	9564700559
10	Laudaha	9735593142	6	Silda	9775062014
	BINPUR-I		7	Bhelaidiha	9679169522
1	Binpur	03221-260218	8	Eargoda	9933363221
2	Belatikri	8070733445	9	Kanko	9932641625
3	Andharia	03221-251305	10	Harda	9002875396
4	Dahijari	03221-251240			
5	Boita	9609263443			
6	Dharampur	9679026415			
7	Lalgarh	03221-263399			
8	Sijua	9800083937			
9	Ramgarh	03227-256230			
10	Nepura	9475254718			

#### **Ghatal Sub-Division**

CI	HANDRAKONA-I			DASPUR-I	
1	Laxmipur	03225-269262	1	Nij-Narajal	03225-259805
2	Jara	03225-201350	2	Rajnagar	03225-259222
3	Mangrul	03225-217066	3	Sarberia-I	03225-217406 03225-205644
4	Manikkundu	03225-260220	4	Sarberia-II	03225-251504
5	Manoharpur-I	03225-205643	5	Nandanpur-I	03225-251540
6	Manoharpur-II	03227-254217	6	Nandanpur-II	03225-258157
Cŀ	IANDRAKONA-II		7	Panchberia	03225-258249 02335-217218
1	Bhagabantapur-I	03225-205518	8	Basudevpur	03225-254141
2	Bhagabantapur-II	03225-265038	9	Daspur-I	03225-254249
3	Basanchara	03225-217919	10	Daspur-II	03225-254253
4	Kuanpur	03225-217173		DASPUR-II	
5	Bandipur-I	03225-264202	1	Khanjapur	9002108044
6	Bandipur-II	03225-205761	2	Kamalpur	9932797519
	GHATAL		3	Ranichak	9800915907
1	Sultanpur	03225-262545	4	Sahachak	9002522808
2	Irhhpala	03225-250219	5	Chaipat	9732550105
3	Mansuka-I	03225-262347	6	Benai	9800973931
4	Mansuka-II	9933998672	7	Kheput	9775225547

5	Birsingha	03225-260117	8	Nischintapur	9734389728
6	Mohanpur	03225-263041	9	Gochati	9732956017
7	Dewanchak-I	03225-263266	10	Palaspai	9932968337
8	Dewanchak-II	9933178860	11	Goura	9609384471
9	Ajabnagar-I	9733759653	12	Khukurdaha	9734550850
10	Ajabnagar-II	03225-255311	13	Joteghanashyam	9732894619
11	Monaharpur-I	9800635257	14	Dudkomra	9734822191
12	Monaharpur-II	03225-255193			

